
An Chomhairle Oidhreachta The Heritage Council

Iron Age Ireland: Finding an Invisible people



Katharina Becker, John Ó Néill & Laura O'Flynn

> 2008 Archaeology Grant Scheme Project 16365



Iron Age Ireland: Finding an Invisible people

Katharina Becker, John Ó Néill and Laura O'Flynn

Final Report to the Heritage Council Project 16365

2008 Archaeology Grant Scheme

-Draft-

Preface

This report outlines the pilot phase of the research project *Iron Age Ireland: Finding an invisible people*. It details what this project has achieved in its duration from April to October 2008, its approach and preliminary results. Also, the envisaged future developments of the project in its next stages are outlined. We would like to thank the Heritage Council for their support of this initial stage of the project, which lays the foundation for a completely new understanding of the Irish Iron Age. The success of Iron Age Ireland relied heavily on the co-operation of those producing the data, primarily in the consultancy sector but also in other parts of the profession and we would like to thank the colleagues who have supported the project.

Table of Contents

1.	Objectives and scope of Iron Age Ireland: Finding an invisible people1	
2.	Programme of work carried out	
3.	Data Collection	
4.	Database Design and data entry	
5.	Dating and Chronology	
6.	Project results	
7.	Acknowledgements 62	
8.	Conclusions and Outlook	
9.	Bibliography65	
	Appendices	
	Appendix 1: Graphs and Maps Appendix 2: Catalogue of Sites	
	List of Figures	
	Figure 1 Project Timeline	
	Figure 2 List of sources consulted.	
	Figure 3 Structure of the database. Data is entered into tables 'Things', 'Thing licence', 'Radiocarbon'	

1. Objectives and scope of Iron Age Ireland: Finding an invisible people

1.1. Overall objectives of the project

This project addresses the Iron Age one of the most critical gaps in our knowledge of later Irish prehistory. Until recently, knowledge of Iron Age Ireland was largely restricted to an artefact record which is biased towards the north of the country; a limited burial record; and' a small but significant, group of specialised monuments: the so-called Royal sites. However, very little is known of the vernacular culture of the Irish Iron Age, particularly, where and how people lived, the types of houses they built and their industrial activities. This problem, encapsulated in the phrase 'The Invisible People', (see Raftery 1994) has contributed to the enigmatic character of the period. Raftery discussed the possibility of a change in settlement patterns and suggested a more mobile society as a possible explanation for the lack of settlement and particularly evidence for domestic structures (Raftery 1994, chapter 6).

Recent large-scale development activity has brought to light a number of new Iron Age sites and has begun to completely change the archaeological record for the period. This presents us with an opportunity to resolve some of the key issues of this enigmatic period. Much of the relevant information resides in the considerable body of unpublished literature such as the excavation reports submitted to the National Monuments Section of the Department of Environment, Heritage and Local Government. The aim of the project was to

synthesise this evidence and to examine it in the context of the major thematic framework identified in the recent Heritage Council report on Research Needs in Irish Archaeology. Hence, in the later stages of the project issues of regionality, social and regional identity, economic organisation, landscape use and cultural change from the Bronze Age through to the Early Medieval period were also addressed. The project also aimed to create a research context for our understanding of previously recorded Iron Age site types and material culture.

The project addressed some of the major research themes suggested by the Heritage Council such as cultural identity, territory and boundary, and landscapes and settlement (in this case, for the Iron Age) and sought to create knowledge from the extensive body of archaeological grey literature. In conjunction with the results from wetland archaeology and environmental studies it will also inform debates on the relationship between environment, climate and cultural change. Furthermore, key research issues for the period were identified which will feed back into the approach taken by future fieldwork and is enabling a new research agenda for the period to be developed. This project was specifically designed to address and resolve key issues of the Irish Iron Age and to develop a framework for future research.

1.2. Objectives of the pilot phase 2008, funded by the Heritage Council

The prime objective was to collate and assess the evidence for Iron Age vernacular sites in Ireland. Anecdotally it was believed that recent large-scale excavation programmes and the unprecedented application of radiocarbon and dendrochronological-dating on material recovered from these sites had finally made it possible to identify a significant body of

Iron Age sites, a suspicion that needed to be tested. The pilot project was intended to establish a data collection and research strategy. Ultimately, a record of all excavated sites in Ireland that have been dated to the Iron Age, or were found to contain an Iron Age phase of activity was compiled and subjected to a preliminary analysis and cultural assessment.

1.3. Scope of the project

The project collected information on all sites that could, through radiocarbon dates, dendrochronological dating or artefact associations, be securely dated to the Iron Age (i.e., calendar years 700BC to AD400). The intention was to use this data to categorise and analyse Iron Age site types. Due to the existing lack of knowledge of characteristic settlement and industrial sites, all sites which were not burials and could be dated to the relevant period were collected. An *a priori* definition of settlement or industrial sites which would have excluded parts of the record was considered potentially problematic. Locations at which individual, unassociated artefacts of Iron Age date had been found are not considered relevant in this context; although their distribution will be contrasted with the structural evidence in the later phases of the project as essentially the reflection of Iron Age depositional activity.

In order to clarify the problematic transition between the Late Bronze Age and the Iron Age, also Late Bronze Age sites from about 900BC onwards were integrated into the study. Excavated sites which are on the basis of problematic associations of artefacts or stratigraphy likely to be of Iron Age date were included as well but earmarked as possible Iron Age sites in the database.

2. Programme of work carried out

2.1 Project programme and timeline

As can be seen in the timeline below (Figure 1), the pilot phase of the project was devised to be conducted over a short time-frame and was successfully complete within the allotted time. Some of the design and organisational work had already been completed before the grant by the Heritage Council was received, so that it was possible to start the actual research work on the project as soon as the researcher, Ms Laura O'Flynn, commenced work. A number of later prehistoric specialists, providing insights from the major archaeological institutions across different parts of the profession were invited to join an advisory expert panel, these included Professor Ian Armit, Department of Archaeological, Geographical and Environmental Science, University of Bradford; Mr James Eogan, Senior Archaeologist, National Roads Authority; Mr Eamonn P. Kelly, Keeper of Irish Antiquities, National Museum of Ireland and Dr Philip MacDonald, Fieldwork director, Centre for Archaeological Fieldwork, Queen's University Belfast. Dr Tim Young, Geoarch, Cardiff, an ironworking specialist was also invited onto the expert panel. His expertise is of particular value as the beginnings of ferrous metallurgy in Ireland is one of his research interests and he is involved on many Irish excavation projects as a consultant.

After three months of relatively uncritical data collection, the database

was cleaned of sites which were not believed to fit the criteria of the project and a provisional assessment of the data was then conducted. This included the broad analytical examination of the collated set of data which is presented below.

October 2007	Project design and assembling of collaborators and expert panel
November–January 2007	1 1
February 2008	Notification of award by the Heritage Council
March 2008	Advertising for archaeological researcher and appointment.
April to July 2008	Design of database, collating and recording of data, from the Excavations Bulletin 1970–2004, and, local, national and international journals and databases, contact with commercial companies and NRA. Examination of monographs, NRA database and information provided by companies, followed by some preliminary analysis
July to September 2008	Expert Panel meeting, writing of report for the Heritage Council, news item for Archaeology Ireland,.
October 2008–10–21	Submission of report to the Heritage Council

Figure 1 Project Timeline

The preliminary project results, emerging issues and research themes as well as possible future research agendas arising from the project were presented to the Expert Panel. The panel provided critique and feedback on the project. Consensus was reached that the project had established

some of the parameters of an Irish vernacular Iron Age and some of the research needs and objectives for the future stages of the project were agreed. Particularly issues such as the vetting of radiocarbon dates and their associations were identified as crucial components of the next stage of the project.

2.2. Project Outputs

Key objectives of the project were the transformation of dispersed primary data that mainly exists as grey literature, into knowledge about the Iron Age. The dissemination of the project results to the archaeological community and the wider public is one of the prime objectives of the project. Thus, the publication of project results is understood as a major component of this and future stages of the project. Immediately upon completion of the project a short news item was submitted to Archaeology Ireland, which is also hoped to trigger further responses and additional information from the archaeological community in regard to new Iron Age sites. A publication discussing provisional results of the project will soon be submitted by November to a peer-reviewed journal. A webpage¹ that contains information about the project was set up during the course of the project. The results of the project so far are outlined below (see section 6) and a version of this report to the Heritage Council will also be made available online, accessible through the project's webpage.

http://www.ucd.ie/archaeology/research/researcha-z/ironageireland/

3. Data Collection

3.1. Project data collection strategy

The initial aim of this project was to create a complete record of all excavated non-burial sites that can be securely dated to the Iron Age. Any excavated archaeological site or feature that could be dated to the period was initially included. This was achieved by a thorough survey of the published and grey literature to also capture sites where Iron Age activities were peripheral or secondary to the main activity on the site. The search was thus aimed at getting a complete overview over the published sites, and, identifying and accessing the relevant grey literature. The Excavations Bulletin, which provides an index all licensed testing or excavations in Ireland up to 2004, provided an invaluable source of information for the project. However, when consulting the Excavations bulletin, it becomes apparent, that only a minority of entries makes reference to radiocarbon or dendrochronological dates as the reports are often submitted before post-excavation analysis has been completed. The dates indicated for sites thus have to be considered as provisional. While this is of less relevance when dealing with typologically-secure and identifiable site types, it becomes a particularly problematic issue when dealing with Iron Age sites. As no clearly established canon of low-status Iron Age sites is known, Iron Age sites or features often go unrecognised unless dated through radiocarbon or dendrochronological dates. Thus an additional survey of archaeological consultancies was conducted. The information obtained about the various sites was collected at this stage of the project and was entered into a database (see section 4).

3.2. Survey of publications

Information on sites was obtained from a variety of sources. These included the Excavation Bulletins (1970–2004), local, national and international journals, and archaeological monographs (see Figure 2). In addition, the Irish Radiocarbon database was consulted. The Excavation Bulletins provided a short abstract of all excavated sites for any given year from 1970 to 2004. This was a good starting point to find both dated Iron Age sites as well as potential Iron Age sites. The journals contained more detailed information on sites recorded in the Excavation Bulletins as well as identifying sites which were excavated prior to 1970 and since 2004. Local, national and international journals that were consulted are listed below. Each of these was consulted up to its latest published volume.

3.2.1 Other Sources

The general survey of archaeological publications was conducted including series such as the *Discovery Programme Report Series*, the NRA's New Routes to the Past and Seanda as well as the National Roads Authority Monograph Series. Textbooks such as Raftery 1994 and Waddell 2000 were of course consulted as well as recent publications of large-scale excavation schemes such as The Lisheen Mine Archaeological Project 1997–8 (Gowen, Ó Néill and Phillips 2005); The Bronze Age Landscapes of the Pipeline to the West (Grogan, Johnston and O'Donnell 2007) and Excavations in the Mountdillon Bogs, Co. Longford (Raftery 1996) also contained a range of additional sites and information.

Excavation Bulletins (1970–2004)

LOCAL JOURNALS

Breifne,

Cathair Na Mart,

Journal of the Cork Historical and Archaeological Society,

Journal of the County Louth Archaeological and Historical Society,

Journal of the Galway Archaeological and Historical Society,

Journal of the Kerry Archaeological and Historical Society,

Journal of the Wexford Historical Society,

Old Kilkenny Review,

Ríocht na Midhe

The Old Limerick Journal,

The Other Clare,

Tipperary Historical Journal,

Ulster Journal of Archaeology

OTHER JOURNALS

Antiquity,

Archaeology Ireland,

Archaeometry,

Emania,

Journal of Irish Archaeology,

Journal of the Royal Society of Antiquaries of Ireland,

Proceedings of the Prehistoric Society,

Proceedings of the Royal Irish Academy,

Radiocarbon.

Figure 2 List of sources consulted.

3.3. Databases

3.3.1 Irish Radiocarbon Database

The Irish Radiocarbon Database contains archaeological as well as environmental radiocarbon dates. It was collated and maintained by Sarah Milliken, who kindly provided access to the database for the Iron

Age Ireland project. The database contains the uncalibrated radiocarbon dates including their lab code and a reference to the source of the information. The project calibrated the dates and went back to the original publications in order to obtain further information on the sites and exclude non-archaeological dates such as for example those from soil surveys.

3.3.2 The National Roads Authority's database of excavations.

Access to their recently established database of excavations was kindly provided by the NRA. This database has recently been made publicly accessible (http://www.nra.ie/Archaeology/NRAArchaeologicalDatabase/). The project was provided with a copy of the database prior to its public launch.

The database contains records for sites excavated on behalf of the National Roads Authority. It contains a basic account and classification of sites as well as the radiocarbon or dendrochronological dates associated with each of them. This made a large body of recently excavated sites accessible, providing information on more recent projects not covered in the Irish Radiocarbon Database or the *Excavations Bulletins*. The information provided on each site corresponded to the level of detail recorded in the current version of the Iron Age Ireland database. Sites that fell into the relevant date range were entered into the project's database.

3.4. Survey of the consultancy sector

A survey of archaeological consultancies was conducted in order to

verify if the initial identification of a site as being of Iron Age date had not been changed during post-excavation analysis, and, if post-excavation analysis had identified any additional sites as being of Iron Age date. This survey was conducted after the literature survey had been mostly completed so that it was possible to approach consultancies with lists of their published or referenced sites that were relevant for the project. However, those consultancies which, according to the published records, had not excavated any relevant sites were also approached in order to capture sites that had not yet entered the public domain.

Eighty consultancies and individuals were approached to acquire information on any Iron Age sites they had excavated. About 23 responses were received.

4. Database Design and data entry

4.1 Project database design

A relational database was designed in Access which allowed for storing of particular types of information on each sites in order to create on the one hand an inventory of sites as well as a resource that allowed certain types of analysis (Figure 3). A careful balance was struck between providing the level of detail that would on the one hand allow interrogating the database in a meaningful way while on the other hand not replicating too much information contained in reports. A number of SQL queries were written which allowed creating simple statistics and also formed the basis for the creation of distribution maps in GIS.

The database is site-based. A site can be an individual feature or structure or a complex of the same. To cater for more complex relationships between related sites, a parent-child set-up for the database was chosen, whereby several sites are linked to a parent record. While maintaining their independence as sites in their own right, their relationship to other sites can be expressed by their linkeage to a shared parent record. This parent record by definition does not contain original information, but links and represents the sum of its children. So were for example a series of trackways that were excavated at Edercloon given an individual record each, however, to acknowledge their relationship with one another they were all identified as 'children' of an Edercloon 'parent' record. Parent records were identified by a 'P' placed after their name in the 'Other Name' field, while 'children' identified their 'parents' using the 'Parent ID' field.

For each site, basic identifying information was recorded: 'Townland', 'County' 'SMR' and Irish National Grid Reference (NGR). An 'Other Name' field contains site names that differ from the townland name, as for example in the case of Rathgall in the townland of Rath East in County Wicklow. Sites were also made uniquely identifiable through 'license number', director (licence holder) and company, unit or institution and 'recovery' – i.e. commercial or research excavation. As the database is site-based, a site can have several licence numbers and accordingly also directors associated with it. The sources of information on each site – publication, database or personal communication from the site director- were entered in the field 'Reference'.

Further information on sites was broken down into a number of sub-headings such as 'Landscape', 'Environment', 'Description' (of the site) and 'Finds'. Information on radiocarbon or dendrochronological dates is housed in a sub-table. Here, the full set of relevant data was indicated where available, such as lab number, uncalibrated and calibrated dates and sample origin, including wood species and find context of the sample.

In order to allow particular queries, two types of site-type classification were directly assigned each site in the database. Sites were allocated a specific classification based on the primary characterisation of the type of features excavated (e.g. 'pit' or 'structure') and a broader, interpretative classification in the field 'Broad Classification' (e.g. 'occupation'). Both classifications provide different levels of abstraction and accordingly transparency and flexibility in the representation of the data. So it was, for example, possible to draw out aspects of the data such as the range and quantity of different types of features or structures

present in the database (e.g. 'Bowl Furnace', 'Furnace' and 'Stack furnace'), or the broad activity represented by all these through their broad categorisation 'metalworking'. Similarly, sites classified as 'Trackway', 'Wooden platform', 'Wooden Hurdle' and 'Archaeological Wood' were for example all placed allocated the 'Broad Classification' 'Trackways and related features'.

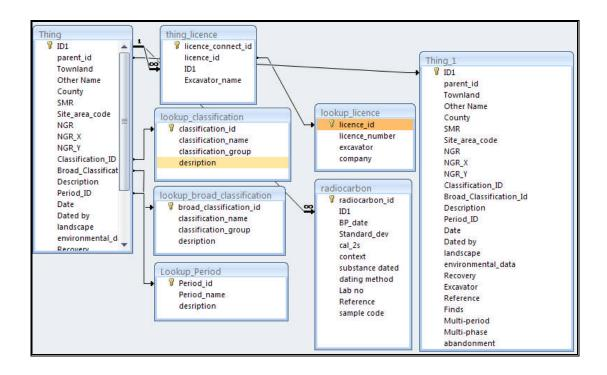


Figure 3 Structure of the database. Data is entered into tables 'Things', 'Thing licence', 'Radiocarbon'.

While absolute dates were indicated for each record where available, a broad categorisation of the dating of sites was provided in order to be able to group the material chronologically and examine its diachronic development. A provisional periodisation of the Irish Iron Age into three phases was adopted and sites grouped into these three

chronological brackets. The succeeding analysis of the data suggested that this periodisation in fact represents a meaningful and culturally relevant way of dividing the Irish Iron Age (see sections 5 and 6.2.1.). In order to examine whether Iron Age material appears primarily on its own or, more typically, in association with material from other periods, a number of presence/absence fields were introduced into the database such as a 'multiperiod' tick-box. The periods represented on such multiperiod sites with Iron Age activity were specified in the same manner with tick-boxes for each period.

5. Dating and Chronology

5.1 Chronology

Issues of chronology were of particular relevance for this project. Dealing with the essential complete creation of a narrative for a cultural period requires the consideration of chronological markers and subdivision. Furthermore, the Iron Age was known to be a period in which one of the central chronological guides -the typological development of artefacts – was for a large extent of period irrelevant because either non-existent or non-identifiable and for the remainder not particularly typologically sensitive. The notorious lack of associations of artefacts with settlement and also burial sites which is also so characteristic for the Irish Later Bronze Age is in the case of the Iron Age even more poignant due to a particularly small number of settlement and burial sites, thus contributing to the chronological difficulties.

In order to capture the transition between the Late Bronze Age and the Iron Age which in Ireland constitutes a particularly problematic issue, it was decided to include sites dating to the later part of the Late Bronze Age. Both the end of the Late Bronze Age as well as the beginning of the Iron Age in absolute-chronological terms are under debate, with the artefact record giving some indication of significant transitions probably happening at around 700 BC and in the mid 3rd c BC. While the earlier date signifies the probable end of the tradition of Late Bronze Age (Dowris) types of artefacts and the later that of the commencement of the La Tène tradition of metalworking, the period in between corresponds to what has been referred to as the Dark Age of the Iron

Age. As this roughly corresponds to the so-called Hallstatt plateau and radiocarbon dates falling into this bracket would have wide ranges which in most cases would not allow any finer differentiation, the period between 700 and about 400 BC was defined as the Early Iron Age. The onset of a period with better radiocarbon dates coincides roughly with the beginning of the La Tène tradition at about and the beginning of the developed Iron Age was thus defined as about 400 BC. The cut-off point around the birth of Christ was chosen as a completely artificial subdivision of the remaining 800 years until the beginning of the Early Medieval period, if however somewhat informed by the knowledge of broad cultural changes elsewhere with increased contact with the provincial Roman world in the century before and after the birth of Christ.

The following subdivision of the period captured in this project was thus adopted, which initially is understood as a working categorisation of the material and may be revised in later stages of the project.

Late Bronze Age 900–700 BC

Plateau/Early Iron Age 700-400 BC

Developed Iron Age 400BC-0BC/AD

Late Iron Age 0BC/AD – AD 400

5.2 Dating

Radiocarbon dates are the predominant type of dating evidence for sites considered in this project. Only in few cases sites were dated through artefactual evidence and some through dendrochronological dates.

As outlined above, it was attempted to obtain as much detailed information on sample origin, including both wood identification, quality of sample and association of sample. As the consultation of site reports was not part of the scope of this phase of the project (if it however was done for some sites), the detailed assessment of this is still outstanding. However, it already has been noted that in some cases such information on sample quality and origin may not be readily available as part of the site reports. The lack of such information in recent publications is striking.

On many rather complex sites only individual features were dated. Their stratigraphic relationship to the remainder of the site is often unclear and therefore their contemporaneity is possible at best. The detailed assessment of the stratigraphic relationship of dated and undated features will be one of the challenges of the next phase of the project.

6. Project results

NB: No references to sites are included in the text. All sites recorded in this project and their references can be found in the appended catalogue, where they are listed alphabetically and can be cross-referenced with the also appended bibliography.

6.1. The state of data collection

Based on a preliminary survey of the Excavations Bulletin, the recent seminar on the Iron Age held by the Discovery Programme and the Royal Society of Antiquaries of Ireland and direct contact with archaeologists in the field, it was expected at the outset of the project that approximately 300 to 400 sites in Ireland have produced Iron Age dates. About 240 sites of Iron Age date have so far been identified. Most of these were excavated before 2004 and only few sites that were excavated between 2004 and today have been recorded so far, reflecting to an extent the cut-off dates of the Excavations Bulletin and the databases consulted. Another substantial number of sites that have been excavated since is to be expected and can hopefully be added in the next stages of the project.

Iron Age sites identified by the project range from individual dated features on multi-period sites to house— or workshop structures and trackways. All excavated structures or features that have produced radiocarbon or dendrochonological dates between 900 cal. BC and AD cal. 400 or artefactual evidence for an Iron Age date were recorded. These sites were categorised by morphology and associated evidence for their broad function and entered into a searchable database. Based on

this assessment a preliminary cultural characterisation was developed.

As it stands the database contains varying amounts of information for each record. Sites which were the centre of research excavations are generally well published, as are some of the larger road schemes and commercial excavations. The smaller commercial excavations, however, are not as frequently published beyond the Excavation Bulletins, which in turn only provides us with information on sites excavated prior to the year 2004.

A range of different types of evidence for Iron Age vernacular life could be identified. These site which provide the previously lacking evidence for settlement and industry in this period, range from possible house of workshop structures and enclosures to fulacht fiadh, troughs and trackways. The more detailed characterisation of these site types will be one of the next steps of the project. The dating of these sites relies heavily on independently obtained dates, primarily radiocarbon dates, though a number of sites, particularly wetland sites were dated through dendrochronology. A small number of sites were dated on the basis of associations of diagnostic artefacts, though the lack of the understanding of the chronology of some probably rather chronologically insensitive types may hinder the dating of other sites through associations of artefacts.

6.2. The vernacular Iron Age in Ireland

6.2.1. Chronology

As discussed earlier, a central issue in the evaluation of the material collated in this study will be the assessment of the quality of the

radiocarbon dates and their associations. Additional information on sample selection such as wood species and detailed study of the contextual associations of samples will be necessary to be able to place reliance on individual dates. While dates used in the present study have been subjected to some screening, a thorough assessment of their quality is outside the scope of this stage of the project and will hopefully form a central part of its next phase. This caveat is to be kept in mind when considering the information presented below.

Some 288 individual sites have been recorded in the project database. Excluding those that form part of wider complexes, 219 sites form the new corpus for the Irish Iron Age. As can be seen in graph 1, the database also includes a number of sites which cannot be more closely placed other than their broad dating to the Iron Age², and six sites which can only be dated to the later prehistoric era ('BC' or 'AD'). One of the striking results of the project is the fact that a significant number of sites can be assigned to the Early Iron Age (see section 5). Surprisingly, the number of sites is roughly equivalent to that of the sites which date to the Late Iron Age and Late Bronze Age. The relatively small number of sites from, essentially, the second half of the Late Bronze Age is not surprising, considering that it represents only 200 years (900–700BC) in comparison to the three or four hundred years that each of the individual Iron Age periods represent. Thus reading any significance into the comparison of absolute numbers between the portion of the Late Bronze Age and Iron Age phases examined by the project is not a meaningful exercise. The largest number of sites could be assigned to the Developed Iron Age. While it may have been expected that the number

² 'undated', 25 or 23 sites)

of sites in the Late Iron Age would further increase towards the Early Medieval Period, a strong decrease is actually visible and this may represent a meaningful decrease as both periods are 400 years long and changes in numbers are observable through all categories of sites.

6.2.2 Iron Age phases on multi-period sites

Iron Age activity has been evidenced on sites which have produced material indicating phases of earlier and. or, later activity. As visible in graph 2 a significant proportion of sites were found at location also occupied during other periods. These are, surprisingly often, Neolithic in date, but, as to be expected, many sites were also used in the Late Bronze Age and Early Medieval, particularly for the earliest and latest phase of the Iron Age respectively (graph 3). On the majority of sites only one phase of Iron Age activity could be identified, which however may be an artefact of the numbers of radiocarbon dates obtained from the material recovered at those sites.

As visible in graph 4, the summed radiocarbon dates for different types of sites and features indicate some significant differences within the Iron Age. Particularly around 400 or 300 BC the onset of certain site types can be observed. This is most clearly noticeable in the case of earthworks and also metalworking sites. This peak in probability is also observable for settlement sites and individual hearths and pits. This is in contrast to an observable drop in dates from fortified sites. Such chronological changes are also visible in the plotting of sites by their categorisation in the database (Graph 5).

6.2.3 Regionality

One of the central issues in the discussion of the distribution of Iron

Age evidence in Ireland has been the discrepancy between the north of the country and its south, particularly Munster. Due to the small number of settlement sites, the debate has focused primarily on the artefact record. Artefacts are that part of the record that most clearly shows a northern bias (Map 1), but while burials show comparable absence from the south of the country, they are not that frequent in the North, either (Map 2). The few settlements and so-called Royal sites (Map 3), which were also included on Raftery's map published in 1983 (Raftery 1983, Map 23), which in subsequent research formed the basis for debates about regionality in the Iron Age, show a predominately eastern bias, if any, considering that the number of sites is rather small. The distribution of sites recorded in this project completely changes the picture of distribution of Iron Age activity in the country. As visible in map 4, Iron Age sites can now be shown to be present in all parts of the country even if in particular locations no sites can yet be identified, such as along the south-eastern coast or in wide parts of Connacht. The absence or presence of sites from these and other areas will have to be further examined in order to try to suggest the degree to which they are the result of landscape types or present land-use. Clearly, recent development activity and its distribution influence the pattern of Iron Age sites. Recent excavation activity has for example focused on the greater Dublin area and the linear distribution of sites in Cork clearly indicates how an individual scheme can create a regional cluster of Iron Age sites (Map 5).

It also should be borne in mind that other factors be masking the distribution patterns here (and in other similar studies). The reporting structures and dating strategies employed by individual archaeological

consultancies could potentially have a significant impact on the availability of information or the types of sites dated in a particular region where the majority of work is carried out by a single consultancy. This thesis, although untested, does need to be considered when discussing the reliability of distribution maps relying upon excavated phenomena. Comparable sets of data for other periods will help to further identify genuine distributions and such that are the result of development activities or even possibly areas of activity by individual consultancies.

This study has laid new foundations for the discussion of regionality within the period and will provide a context for the interpretation of the burial and artefact record, thus also providing significantly new insights into the period. Of immediate interest is the contrast between this new map and that of the artefact record, which until recently shaped so much of our picture of regionality in the period. On map 6 the La Tène style artefacts are combined with sites that can be assigned to the broadly contemporary group of Developed and Late Iron Age sites. Interestingly, there is some coherency between the distribution of artefacts and the contemporary sites – standing in contrast to the initial impression that Iron Age activity can be evidenced in most parts of the country. While the lack of sites in Connacht is balanced out to some extent by the distribution of artefacts, their distribution is very similar in other parts of the country. This may suggest that we are in fact getting closer to gaining a clearer and more reliable picture of life in Iron Age Ireland.

On the other hand this example reinforces the importance of chronological differentiation. The initial assessment of the distribution of Iron Age sites reveals broad trends that are particularly visible in the absence of sites from areas such as Connacht and along the north east coast. A more focused examination of the distribution of individual sites will possibly reveal regional differences in landscape use or settlement distribution (Maps 7–9).

The mapping of all different site types (Map 10) reveals no particularly striking patterns at this stage. Distributional clusters such as those of wetland sites in the midlands are to be expected and it will require a more detailed classification of type sites and their chronological sequencing in order to examine regionality in a more meaningful way than is possible here. Nevertheless, a brief look at the distribution of settlement sites and structures (Maps 11–12) reveals that no particular regional bias can yet be detected at this level of analysis.

6.2.4. Settlement, structures, enclosures

A range of sites have here been classified provisionally as settlement or occupational evidence, including unenclosed structures, enclosed sites, as well as more ephemeral evidence such pits, hearths, and isolated post or stake holes.

Settlement sites currently constitute the largest body of material from the period. Occupational evidence could be identified for all phases of the Iron Age (Graph 5) and in line with the general available evidence increases in numbers in the in the Developed Iron Age and decreases in the Late Iron Age.

Unenclosed settlement

Most frequently, structures on enclosed settlement sites were post-built and circular or sub-circular in plan. Examples of such structures were found at Killoran 16, Co. Tipperary (c. 14m in diameter), Carrickmines Great, Co. Dublin (3.30m in diameter), Ballydavis, Co. Laois (9m in diameter), Structure 1 at Ballinaspig More 5, Co. Cork (diameter of 7.4m), Claristown 2, Co. Meath (where the terminals were 6m apart), and the post-built structure at Killydonoghoe, Co. Cork (6.4m in diameter). The majority of these sites dated to the Developed Iron Age. The dates from Carrickmines Great (380–180 cal. BC/ 180 cal. BC– cal. AD 10), Claristown 2 (370–10 cal. BC) and Ballinaspig More 5 (360–60 cal. BC) were all obtained from structural contexts such as post-pits. The other sites have dates from less secure contexts. The only date from Killydonoghoe (199–45 cal. BC) came from a pit associated with the structure, and due to a large standard deviation the structure at Killoran 16 could date to anywhere in the Developed or Late Iron Age (180 cal. BC-cal. AD 425). The context of the dated sample possibly associated with the Ballydavis roundhouse is unknown.

Also trenches and gullies representing wall-footings were found in unenclosed sites. The only Late Bronze Age example for this structure type, with a date of 921–828 cal. BC, was recorded at Curraghatoor, Co. Tipperary (structure 9). This consisted of a foundation trench measuring c. 6.2m in length, with c. 30 post/stake-holes at its base for upright posts. Two structures at Ballinaspig More 5, Co. Cork (structures 2 and 3) consisted of slot trenches with associated postholes. Structure 2 remained undated, but structure 3 returned an Early Iron Age date of 790–390 cal. BC, obtained from a split oak timber at the base of the trench. Similar sites dating to the Developed Iron Age include Magheraboy, Co. Sligo, Ballyhenry Rath 2, Co. Antrim and gully features

at Ballycullen, Co. Dublin Site 3. Magheraboy consisted of a footing trench with an internal diameter of c. 3.5m. The site of Ballyhenry consisted of the remains of penannular wall trenches. No dates were obtained from the wall trench itself but a date was obtained from an external gully (353 cal. BC- cal. AD 77) which was identified as being structurally later, but broadly contemporary with the construction of the wall trenches. Ballycullen, Site 3 consisted of a large circular gully enclosing an area with a diameter of 14.5m. Dates obtained from the fill of the gully dated it to 210–40 cal. BC. A possible hut structure excavated close to the Dorsey, Co. Armagh linear earthwork could also be from this period, with a date of 180–10 cal. BC obtained from a roasting pit at the centre of the structure. A date of 50 cal. BC- cal. AD 210 from Balriggan, Co. Louth was obtained from what was interpreted as a drip gully surrounding the structure. Other circular structure sites which produced Iron Age dates were Scrabo, Co. Down, Cloongownagh, Co. Roscommon (Structure 3B) and Colp West, Co. Meath, but the radiocarbon dates produced by these sites could place their construction anywhere in the Developed or Late Iron Age.

The only example of a stone building was excavated at Coarha More, Valentia Island, Co. Kerry. The structure was polygonal in plan and measured c.2.5m in diameter. A date of 766+/-20 BC was obtained from burnt timbers from the floor of the hut.

Internal features within these unenclosed structures included post-holes for roof supports (Carrickmines Great, Co. Dublin; Ballycullen, Co. Dublin Site 3 and Killoran 16) and hearths (Killydonoghoe, Co. Cork; Luffertan, Co. Sligo; Dunsilly, Co. Antrim and possibly Killoran 16).

Some of the structures were associated with other features, which at times could be identified as being also of Iron Age date. The circular, post-built structure at Carrickmines Great was associated with a small rectangular hut (c. 2m x 2m) with an annex. The annex also produced a Developed Iron Age date of 260-50 cal. BC. At Killydonoghoe, Co. Cork a number of gullies, pits and a hearth may have been associated with the circular structure. One of these pits produced a radiocarbon date of 370–100 BC, a broadly similar date range obtained from the post-built structure. The dates from the Ballinaspig More 5, Co. Cork structures 1 (360–60 cal. BC) and 3 (790–390 cal. BC) suggest continuity of settlement in the area from the Early Iron Age into the Developed Iron Age. Evidence for continuity of settlement could also be identified at the site of Cloongownagh, Co. Roscommon. Structure 3B was surrounded by a number of other structures (Structures 1, 2, 3A, 4, 5, 6 and 7) and a number of pits. While the other structures were undated, one of the pits located to the south of Structure 3A returned a date of 195 cal. BC- cal. AD 227, coinciding with the date of Structure 3B, while another pit on the site dated to cal. AD 69-243 indicating some continuity of site use into the Late Iron Age.

Enclosed settlement

Enclosed sites dating to the Late Bronze Age or Iron Age were recorded at Kilsharvan 16, Co. Meath; Lislackagh, Co. Mayo; Chancellorsland, Co. Tipperary; Tully, Co. Antrim; Reask, Co. Kerry; the Rath of the Synods, Tara, Co. Meath; Knocknarea (Hut 2), Co. Sligo; Lagavooreen (Site 17), Co. Meath; Stamullin, Co. Meath; Johnstown 1, Co. Meath; Millockstown, Co. Louth and a possible enclosure at Ballybrowney

Lower, Co. Cork. These enclosures ranged from 17m to 60m in diameter.

Fortified hilltop enclosure sites were identified at Rath East (Rathgall), Co. Wicklow; Donegore, Co. Antrim; Raffin Fort, Co. Meath; Rahally, Co. Galway; Clogher, Co. Tyrone; Navan Fort, Co. Armagh; Mell, Co. Louth; Haughey's Fort, Co. Armagh; Dún Ailinne, Co. Kildare; (Rath na Ríogh), Co. Meath; Toberagnee (Lyles Hill), Co. Antrim and Cathedral Hill, Co. Armagh. Other fortified sites included the stone forts on Aughinish Island, Co. Limerick and Dún Aonghasa, Co. Galway. Of these, Dún Aonghasa, Co. Galway; Donegore, Co. Antrim; Kilsharvan 16, Co. Meath; Lislackagh, Co. Mayo; Tully, Co. Antrim; Reask, Co. Kerry; Co. Rath of the Synods, Co. Meath; Navan Fort, Co. Armagh(Site C/ Site A-Phase A; Site A-Phase B and Site B), Raffin Fort, Co. Meath (Building A and Building B), Mell, Co. Louth and Dún Ailinne, Co. Kildare (White, Rose and Mauve phases) contained internal structures which were dated to the Late Bronze Age or Iron Age.

The majority of the hilltop enclosures were enclosed by a single bank and ditch (e.g. Navan Fort, Co. Armagh; Raffin Fort, Co. Meath; Clogher, Co. Tyrone; Dún Ailinne, Co. Kildare; Mell, Co. Louth and Rath na Ríogh, Co. Meath), while three were surrounded by elaborate defensive features as for example at Rathgall, Co. Wicklow with four concentric ramparts, Rahally with three enclosure elements, and Haughey's Forts, Co. Armagh three enclosure ditches. These more elaborate forts all dated to the Late Bronze Age. All of the hilltop enclosures recorded contained evidence for more than one occupation phase. The sites of Donegore Hill, Co. Antrim and Toberagnee, Lyles

Hill, Co. Antrim showed a evidence of both Neolithic and Iron Age occupation. At Donegore Hill, Co. Antrim the enclosure, consisting of two concentric ditches, produced a Neolithic date, but an internal palisaded enclosure produced a date of 800–410 cal. BC. The Lyles Hill enclosure produced a Late Iron Age radiocarbon date, while internal structures were dated to the Neolithic. Other hilltop enclosures revealed continuity of activity from the Bronze Age into the Iron Age, for example the primary fill of the ditch at Rathgall dated to the Late Bronze Age, but later radiocarbon dates from charcoal in the upper fills of the ditch date from the Late Iron Age. The hilltop enclosure ditch at Haughey's Fort produced a Late Bronze Age date, but a date of 393–209 cal. BC was obtained from a pit within the enclosure indicating use of the hillfort during the Developed Iron Age. Other sites that were to become larger occupation sites in the early medieval period produced dates which indicated an initial phase of activity already during the Iron Age. At Cathedral Hill for example the earliest date from the ditch fill was dated to the Late Iron Age or possibly slightly later (cal. AD 220– 560) while the dates obtained from the upper ditch fills were of medieval date. A ditch located beneath the rampart of the Dunbeg, Co. Kerry promontory fort produced a date of 797–539 cal. BC, identifying activity on the promontory predating the construction of the fort. The early medieval monastic sites at Clonmacnoise, Co. Offaly and Tullylish, Co. Down also produced evidence for earlier activity with a date obtained from the lower fill of the enclosure ditch at Tullylish producing a possible Late Iron Age date or early medieval date and a pit at Clonmacnoise producing a date of 399–231 cal. BC.

Other enclosure sites of Late Bronze Age or Iron Age date did not produce evidence for internal features. These sites included Ninch/Laytown, Co. Meath, which was characterized by an enclosure with a diameter of 33m. Dathi's Mound, Rathcroghan, Co. Roscommon took the appearance of a burial monument consisting of an embanked enclosure with an internal ditch, but no burial evidence was discovered, and Kerlogue, Co. Wexford site 4/5 consisted of a penannular ring ditch with no internal features. Some other sites were identified as possible enclosures. These included a curvilinear ditch with associated pits and stake holes at Ballingayrour, Co. Limerick, a ditch predating the promontory fort rampart at Dunbeg, Co. Kerry, a ditch with a possible internal bank at Gransha, Co. Down, and a segmented curvilinear ditch at Flemingtown, Co. Dublin.

Lake settlement

Several lake settlement sites produced evidence for Late Bronze Age or Iron Age activity, including Kila 021, Kila 016, Kila 046 and Crannog 61 Lough Gara, Co. Sligo; Island MacHugh, Co. Tyrone; Coolure Demesne, Co. Westmeath; Moynagh Lough, Co. Meath; Lough Eskragh Co. Tyrone and Teeshan, Co. Antrim. The sites at Coolure Demesne, Island MacHugh and Moynagh Lough provide evidence for early activity which pre-dated formal crannog construction during the early medieval period. At Coolure Demesne three wooden piers were constructed in the Late Bronze Age. This was then followed by a gap in site use until the early medieval period. Island MacHugh also produced a Late Bronze Age date from a pile which was followed by a gap in the dating evidence until the early medieval period. This date came from an outer ring of wooden

posts and a wooden log floor surface. A layer of charcoal-flecked clay marked a Late Bronze Age phase of activity at the Moynagh Lough site. The site was then abandoned and reoccupied in the medieval period with the construction of the crannóg. In contrast, some of the crannógs in Lough Gara (Kila 016, Kila 046, Kila 021, and Crannóg 61) show initial occupation in the Iron Age (Kila 016, Kila 046, Developed Iron Age). A large standard deviation for the radiocarbon dates from Lough Gara Crannóg 61 places its occupation anywhere between the Early Iron Age and the Late Iron Age. The timber structures that were discovered in Lough Eskragh (Site A and Site C) both produced dates from the Early Iron Age. The crannóg at Teeshan was the only site to produce a Late Iron Age radiocarbon date, but no details on the site or the context of the dated sample are currently available.

Occupational material

Some site produced evidence for Late Bronze Age and Iron Age activity in the form of isolated pits, postholes, hearths, walls and ditches, as well as groupings of these features without any recognizable structures or enclosing features. Isolated pits were excavated at Kilsharvan 4 and Kilsharvan 5, Co. Meath; Claristown 4, Co. Meath; Muckerstown, Co. Meath; Baltrasna, Co. Meath; Clonmacnoise, Co. Offaly; Curraheen 1 and 4, Co. Cork; Caltragh, Co. Sligo; and Maulane East 1, Co. Cork; Goodland, Co. Antrim; and Cloghermore, Co. Kerry (some of these pits may have been bowl furnaces).

Postholes associated with charcoal which produced a Late Iron Age radiocarbon date were excavated beneath the ringfort at Lisnaskea, Co. Fermanagh and a deposit of ash, charcoal and shallow pits was found at Castletown Kilberry, Co. Meath.

Isolated hearths were also a feature of this period with examples excavated at Moyvalley 1, Co. Kildare; Bricketstown, Co. Wexford and at Ballynacarrick 1, Co. Donegal. Other dated hearths were found associated with other, undated, features. These sites included a hearth in the inter-dune hollow at White Rocks, Co. Antrim which was found alongside an undated burial, and a hearth at Marshes Upper, Co. Meath (Area 8) which was associated with an undated cooking pit. At Scotch Street, Co. Armagh a hearth which produced a date of cal. AD 250–430 was cut by a burial.

At Taghmon, Co. Wexford one of two ditches produced a date of cal. AD 84–530, while the other ditch dated to the 12th-15th centuries AD. Larger complexes of ephemeral occupational evidence were excavated at Rossan 1, Co. Meath; Monanny 1, Co. Monaghan; Skahanagh North, Co. Cork; Rath-Healy 2, Co. Cork; Cuffsburough 5, Co. Laois; Claristown 1, Co. Meath; Crossreagh West, Co. Derry; Cloonalour, Co. Kerry; Mount Sandel, Co. Derry; Stagpark 1, Co. Cork; Adamstown 2, Co. Waterford: Soldier's Hill, Wattstown, Co. Derry and the Brehon's Chair, Taylorsgrange, Co Dublin. At these sites one or more features provided Late Bronze Age or Iron Age radiocarbon dates, but generally not all of the features on these sites were dated, and so there is the possibility that some of these sites were the remains of multi-period or multi-phased sites.

6.2.3. Middens and Field Walls

Midden sites were found at Poul Gorm, Co. Cork; Mannin, Co. Galway and Culleenamore., Co. Galway. The midden at Poul Gorm showed evidence for two phases of activity, producing two dates for the Late Bronze Age and one falling in the radiocarbon plateau. The site of Mannin 1 produced a Developed Iron Age date which was obtained from the layer above the midden, thus providing a terminus ante-quem. The Culleenamore midden showed evidence for three habitation layers, the earliest of which produced a radiocarbon plateau date. Two stone walls at Mullaboy, Co. Derry and Clonmoney, Co. Clare were associated with Iron Age radiocarbon dates. The date (165 cal. BC- cal. AD 60) obtained for the Mullaboy wall came from peat below the collapse of the wall, while a charcoal spread located beneath a stone wall at Clonmoney produced a date of cal. AD 260–583, both thus providing a terminus post-quem for the walls.

6.2.4 Trackways

Trackways and related sites were identified in Derryville Bog, Co. Tipperary and Edercloon, Co. Longford; Newrath, Co. Kilkenny; and Annaghcorrib, Co. Galway; Derryloughan, Co.Tyrone; Derryoghil Bog, Co. Longford; Derraghan More, Co. Longford; Derryart, Co. Longford; and Corlea Co. Longford; Derrybrat Bog, Co. Offaly; Cloncreen Bog, Co. Offaly; Co. Clonsast, Co. Offaly; Clonad, Co. Offaly; Tumbeagh Bog, Co. Offaly and Ballykilleen, Co. Offaly; Lullymore East Bog, Co. Kildare; Islandmagrath Co. Clare; Valentia Island, Bray, Co. Kerry and Dromteewakeen, Co. Kerry; Baunaghra, Co. Laois and a trackway was

excavated beside the Cliadh Dubh linear earthwork, Co. Cork.

6.2.5. Metalworking and Industry

Metalworking

Sites identified as metalworking sites generally contained one or more furnaces, the majority of which were bowl furnaces, but some have been identified as shaft- (Lisnagar Demesne, Co. Cork), figure-of-eight shaped (Derryvorrigan 1, Co. Laois) and stack furnaces (Dundalk, Marshes Upper, Co. Louth, Area 16). Other indicators of metalworking included smithing hearths, pits which contained oxidised clay, and features containing metallurgical waste such as slag and hammerscale. The identification of metalworking residues as related to iron working is not clear in all cases.

Bowl furnace sites with associated pits, postholes and other features were excavated at Rossan 6, Co. Meath; Parksgrove 1, Kilkenny; Kinnegad, Co. Westmeath; Monganstown 1, Co. Westmeath; Shallon 1, Co. Meath; Leap 1, Co. Meath; Rath na Ríogh, Tara, Co. Meath (pre-rath phase); Derryvorrigan 1, Co. Laois; Tonybaun, Co. Mayo; Mell, Waterunder, Co. Louth; Marshes Upper, Dundalk, Co. Louth (Area 16), Hardwood 3, Co. Meath; Johnstown 3, Co. Meath; Altanagh, Co. Tyrone; Kilrussane, Co. Cork; Trantstown, Cork; Cuffsborough 4, Co. Laois; Caw, Co. Derry; Lisnagar Demesne, Co. Cork; Derrinsallagh 5, Co. Laois; Cloghermore, Co. Kerry; Cherryville, Co. Kildare (Site 12), and Knockbrack, Co. Kerry. Two possible bowl furnaces were also excavated at Kilsmullan, Co. Fermanagh and Ballinvinny North, Co.

Cork.

At other sites metalworking residues indicated metal production and processing. At Johnstown 1, Co. Meath two tonnes of metallurgical waste were found in a number of features, the majority in the settlement enclosure ditch. At Balregan a number of pits also produced evidence for metalworking, while iron slag and hearths found at Griffinstown 3, Co. Westmeath were also indicative of metalworking activities. Other sites which produced slag in non-furnace Iron Age contexts included Drinnanstown South, Co. Kildare; Ballydavis, Co. Laois and Maulane East, Co. Cork.

Enclosed metalworking sites were identified at Knockcommane, Co. Limerick; Reask, Co. Kerry; Harlockstown, Co. Meath; Muckridge 1, Co. Cork and Lislackagh, Co. Mayo. Harlockstown consisted of a windbreak, bowl furnaces, pits, linear features, hearths, a keyhole kiln and associated ditches which were all situated within a large D-shaped enclosure. The metalworking evidence from Reask was found within Structure G, a small sub-circular structure situated within a larger contemporary structure. Knockcommane (Site 4700.1b) consisted of a sub-circular enclosure defined by segmented gullies. At its centre a circular structure was defined partially by a slot trench and a semi-circular arrangement of post-holes. Within this structure the remains of a bowl furnace, with an associated pit and line of stake holes were identified. The gully of the enclosure also contained slag and furnace fragments. At Muckridge 1 a bowl-shaped hearth and associated features and finds were surrounded by an oval structure consisting of 10 postholes. At Lislackagh an iron smelting pit furnace, furnace bottoms and some smelted but unforged

iron were found. These features were located within a large circular enclosure which contained three other circular structures. The sites of Muckridge 1 and Lislackagh may be possibly contemporary to dated Iron Age features in their close proximity.

Other metalworking evidence of secure or possible Iron Age date was found on settlement sites. At Rathgall, Rath East, Co. Wicklow a smelting pit was dug into a ditch that enclosed a Late Bronze Age circular house. This pit contained a quantity of waste material from the smelting process, including 30-40lb of slag. Finds from the Cloongownagh, Co. Roscommon settlement site included the rounded base of a bowl furnace and iron slag fragments. Iron slag and waste material from iron-working activities were also noted on the hillfort at Mooghaun South, Co. Clare and in the primary silting phase of the ditch at Cathedral Hill, Co. Armagh which returned a Late Iron Age radiocarbon date. A smelting furnace was excavated 15m from the roundhouse at Carrickmines Great, Co. Dublin. The radiocarbon dates obtained from this site suggest that these two features were contemporary. The bowl furnace produced a date of 360-110 cal. BC, while a date obtained from one of the post-holes of the circular structure produced a date of 380–180 cal. BC.

The earliest date obtained for Iron working metalworking site was from Rossan 6 where a bloom-smithing hearth produced a date of 820–780 cal. BC, although the date possibly reflects the presence of old wood in the sample and may have been several centuries later. Reask, Co. Kerry also produced an early date for metalworking activities of 758–404 cal. BC. Sites where more than one radiocarbon date was obtained generally revealed multiple phases of activity. The site of Rossan 6 contained 17

pits, three of which were identified as furnaces. Two radiocarbon dates were obtained from two of the furnaces; one was the above-mentioned early date of 820–780 cal. BC, while the other produced a date of 370–50 cal. BC. Similarly, two radiocarbon dates obtained from the furnace pit in Structure G at Reask produced dates of 758–404 cal. BC and 404–54 cal. BC. At the site of Kinnegad 2, Co. Westmeath the furnace produced a date of (400–340 cal. BC), while two pits in close proximity produced dates of c. 800-400 BC. One of these pits contained some metallurgical waste material in association with pottery. The unusual association of these materials however requires further examination and a secondary deposition of cannot be excluded at this stage. At Leap 1, Co. Laois, material from two possible furnaces was dated to 200 cal. BC- cal. AD 10 and 50 cal. BC- cal. AD 120. At Derryvorrigan, Co. Laois a furnace dated to 370–110 cal. BC, while an associated pit produced a date of 50 cal. BC- cal. AD 20. Two furnaces at Tonybaun, Co. Mayo produced dates of 477–210 cal. BC and 166 cal. BC- cal. AD 25. The second phase of activity at Altanagh, Co. Tyrone included four bowl furnaces which were dated to the Iron Age. It was noted that the first phase of activity also involved the construction of a simple bowl furnace and iron slag fragments suggesting at least two phases of metalworking activity on this site.

Burnt Mounds

Burnt mounds make up a significant proportion of the sites which can be dated to the Late Bronze Age and Iron Age. Burnt mound sites either consist of simple mounds of stone shattered during the heating/boiling process, or produce additional evidence for structures and fixtures such as pits and hearths.

Burnt mounds with associated features, but no pits were discovered at Ballynattin, Co. Wicklow; Coolfin 2, Co. Laois; Parksgrove 3, Co. Kilkenny; Colp West, Co. Meath; and Drumbo, Cavan. Burnt mounds with single pits have been excavated at Killoran 26, Co. Tipperary; Killeens, Co. Cork (Site 1), Lack West, Co. Mayo; Catstown, Co. Kilkenny; Lyracrumpane, Co. Kerry; Ballynoe West, Ballyclogh, Co. Cork (site 2), one of the Smithstown sites, Co. Clare; Shannakea Beg, Co. Clare, Drombeg, Co. Drombeg; Drumcalpin, Co. Cavan and Fermoy 4., Co. Cork. Other burnt mound sites contained multiple pits and associated features. These were found at Parksgrove 2, Co. Kilkenny (three pits and a hearth), Killulla, Co. Clare (two pits), Ballynahina 1, Co. Cork (a linear channels and pits), Smithstown, Co. Clare (pits), and Ballymackeamore, Co. Limerick (a double pit feature).

Evidence for multiple phases of activity was discovered on a number of these burnt mound sites. Castleinch, Co. Kilkenny produced evidence for at least two phases of activity associated with the burnt mound with the presence of two pits, one of which post-dated the other. Two burnt mounds from Cahiracon, Co. Clare also showed evidence for multiple phases. One consisted of 6 phases of activity which involved the construction of two pits. The other had 7 phases involving the construction and restructuring of a pit and hearth. The sites of Greeneenagh, Co. Galway and Dungeer, Co. Wexford both revealed evidence for successive layers of burnt spread material. Burnt mound complexes were identified at Cahiracon (consisting of four individual areas of activity), Parksgrove (consisting of multiple burnt mound spreads), Colp West (consisting of three distinct areas of activity), and

Killulla, Co. Clare which was part of a larger settlement site that included a hut structure.

Radiocarbon dates were obtained from wooden planks lining the pits at Killeens, Co. Cork (Site 1), Lyracrumpane, Co. Kerry; Ballynoe West, Co. Cork; Killulla, Co. Clare; Catstown, Co. Kilkenny and Dungeer, Co. Wexford. At other sites, where there was no evidence of a lining which could be dated, samples from the fill of the pit were used as at Castleinch, Co. Kilkenny; Ballynahina 1, Co. Cork; Shannakea Beg, Co. Clare; Greeneenagh, Co. Galway and Coolfin 2, Co. Laois. The sites of Fermoy 4, Co. Cork; Smithstown, Co. Clare (x2), Drumbo, Co. Cavan; Parksgrove 3, Co. Kilkenny and Colp West, Co. Meath produced dates from burnt spread material. The sites of Parksgrove 2, Co. Kilkenny and Ballynattin, Co. Wicklow were dated by their association with other dated features. At Parksgrove 2 a hearth beneath the burnt mound material produced a date of 1109–842 cal. BC, while at Ballynattin wood from beneath a wooden surface beneath the burnt mound material produced the date of 856-855 BC. There were only a few sites where multiple dates were obtained for a single site. These included the two sites at Cahiracon, Co. Clare and Drombeg, Co. Cork.

Charcoal Production and kilns

Other industrial sites included charcoal production evidence at Monganstown 1, Co. Westmeath and possibly at Barnasallagh, Co. Laois while kiln sites which were excavated at Mell, Waterunder, Co. Louth; Lixnaw, Co. Kerry; Killegland/Ballybin, Co. Meath (Site 22), Balriggan, Co. Louth; Tullyallen, Co. Louth; Corbally, Co. Kildare and Marshes Upper, Dundalk, Co. Louth (Area 17).

6.2.6. Finds

A variety of stone, metal, pottery and timber artefacts as well as a small quantity of glass, shell and worked bone artefacts were found on the sites recorded in this project. Some of these finds came from contexts which also produced radiocarbon dates, while others came from undated contexts in close proximity to dated features from which dates were obtained. The assessment of the stratigraphic relationship of the features containing finds and those having produced the dates will be part of the detailed analysis of the stratigraphic reports.

Finds from Late Bronze Age contexts included for example timber objects and pottery fragments recovered from the floor of the hut structure at Coarha More, Valentia Island, Co. Kerry. Coarse pottery fragments from Late Bronze Age contexts were found at Lagavooreen, Co. Meath (Site 17), Aughinish Island, Co. Limerick (Sites 1 and 2), from the enclosure ditch at Kilsharvan 16, Co. Meath and in the ditch fill of the Rahally, Co. Galway hillfort. Stone artefacts from Late Bronze Age contexts included saddle querns from Aughinish Island, Co. Limerick (Site 1), and from the outer ditch of the bivallate enclosure at Stamullin, Co. Meath. Stone axeheads were found on the crannóg site Kila 021, Lough Gara, Co. Sligo and in the ditch fill at Rahally, Co. Galway. Other stone objects included lignite and shale bracelets from the Late Bronze Age phase of activity on the lakeshore platform at Knocknalappa, Co. Clare a polished stone from the outer ditch fill at Stamullin, Co. Meath waste flint from Lagavooreen, Co. Meath and flint flakes from the floor of the hut site at Coarha More, Valentia Island, Co. Kerry. Metal finds from Late Bronze Age contexts included a bronze chisel of Dowris type, a pin and bit of possible Hallstatt C type from Aughinish Island, Limerick (Site 1), and a class 4 sword, a bronze ring and a sunflower pin from Knocknalappa.

The context and dating information for these finds varies from site to site. The deposition of the finds in the ditch fill of the enclosure at Kilsharvan 16 were dated to 1000-820BC. Similarly, a date of 920-800 cal. BC was obtained from the outer ditch fill at Stamullin. The finds from Aughinish Island were recovered from the floor of the hut structure. The timber from this floor beneath the finds produced a dendrochronological date of 766+/-20 BC, providing a terminus post-quem for the deposition of the artefacts. The crannóg Kila 021 produced four Late Bronze Age radiocarbon dates but the context of the polished stone axeheads is unknown. At Rahally, Co. Galway a date of 994–827 cal. BC was recovered from the basal fill of the hillfort ditch from which the finds came. This date provides us with a terminus post-quem for these finds. The finds from Lagavooreen, Co. Meath (Site 17) came from unknown contexts but the majority of features excavated on the site produced Late Bronze Age dates. The finds from Aughinish Island, Co. Limerick (Sites 1 and 2) were recovered from undated contexts.

The number of finds datable to the radiocarbon plateau is smaller than that of the Late Bronze Age. Finds identified with transitional and Early Iron Age dates included a two-piece and a tub-shaped wooden vessel from Lough Eskragh, Co. Tyrone (Site A). Pottery finds include a pottery sherd recovered from the burnt mound at Greeneenagh, Co. Galway, sherds of Bronze Age pottery from the termini of the

curvilinear ditch at Ballingayrour, Co. Limerick and two coarse pots from Lough Eskragh, Tyrone. Stone objects included a saddle quern, a whetstone, worked flint and chert, and a possible chert arrowhead from Killulla, Co. Clare and seven saddle querns, a polished stone axehead, a complete, and fragment of a jet bracelet from Lough Eskragh, Co. Tyrone (Site A). No metal artefacts were discovered at any of these sites.

Few of the finds discovered on transitional or Early Iron Age sites were found directly related to a dated context. The context for the finds from Killulla are currently unavailable, however, the site did consist of a number of features related to burnt mound and hut structures which produced dates ranging from 978–548 cal. BC to 729–203 cal. BC. A date of 780–200 cal. BC was recovered from the site of Ballingayrour, however the relationship between the date and the context of the finds is unclear. The site of Lough Eskragh produced two radiocarbon plateau dates, but the finds were surface finds and could have been deposited at anytime after these dates. It was also noted that the finds from Greeneenagh may have come from a disturbed context. The association of the pottery at Kinnegad 2 with Late Bronze Age/Early Iron Age dates and ironworking evidence requires further assessment, similarly the potentially relevant Bronze Age and Iron Age artefacts from Navan Fort site B.

Artefacts recovered from Developed Iron Age sites included four wooden vessels from the waterholes excavated at Rath (Site 27). Pottery was recovered at Ballycullen, Co. Dublin (Site 3), Ballyhenry, Co. Antrim; Rath 2, Antrim; White Rocks, Co. Antrim; Kerlogue (Site 4/5), Co. Wexford; Killydonoghoe, Co. Cork and Ballynacraig, Co. Newry.

Stone finds included a flint, possible lithic debitage, a possible core and a retouched flint piercer from Carrickmines Great, Co. Dublin stone artefacts, flint waste and retouched chert from Lufferton, flint flakes and a fragmentary leaf-shaped flint arrowhead from Ballycullen (Site 3), a gridded stone from Ballyhenry, Rath 2, pieces of worked flint from White Rocks, half a chert bead and struck flint from the fill of the ring ditch at Kerlogue (Site 4/5), and a broken whetstone, a hammerstone, a broken saddle quern and an undiagnostic piece of flint from Killydonoghoe. Crucible and mould fragments were recovered from the pre-bank metalworking phase at Rath na Ríogh, Tara, Co. Meath and a piece of a clay lid was recovered from the metalworking site at Lisnagar Demesne, Co. Cork. Metal finds included a bronze chisel, a bronze pin (stem) and eleven bronze rings from crannóg Kila 016 (Lough Gara, Co. Sligo), a small iron 'strap' from Haughey's Fort, Co. Armagh, an iron ring found in a rubbish pit at the settlement site at Claristown 2, Co. Meath, an iron scissors, an iron knife and an iron arrow-head from the settlement site at Luffertan, Co. Sligo (Settlement 8), three corroded metal objects from Ballycullen, Co. Dublin (Site 3), a fragment of a 'safety-pin' type fibula found between two hearths in the inter-dune hollow at White Rocks, Co. Antrim a La Téne iron sword found in the fill of a palisade trench at Dún Ailinne, Knockaulin, Co. Kildare (Mauve construction phase), two corroded iron objects from a pit at Maulane East, Co. Cork, a miniature bronze socketed axe from Kilsmullan, Co. Fermanagh, a complete iron socketed axe-head from the pre-bank metalworking site at Rath na Ríogh, Tara, Co. Meath, a metal ball, a small ring of metal, and a piece of copper alloy from the metalworking site at Derryvorrigan, Co. Laois and a spiral-headed pin from a linear ditch at Rath, Co. Meath site 27. Glass beads were found at Haughey's Fort, Armagh; Luffertan, Co. Sligo (Settlement 8), and at the pre-bank metalworking site at Rath na Ríogh, Tara, Co. Meath while possible glass slag was recovered from the site of Ballycullen, Co. Dublin (Site 3). Also relating to this period was a necklace of sea-shells from Luffertan (Settlement 8).

Some of these artefacts were found in radiocarbon-dated contexts at Haughey's Fort, Carrickmines Great, Claristown 2, Kerlogue, Ballyhenry, Rath 2, Dún Ailinne, Ballynacrai, Rath na Ríogh, Rath (Site 27), and Lisnagar Demesne, Co. Cork. Other artefacts came from undated contexts, but associated features provide an indication of their dates. The finds from Luffertan, Co. Sligo came from unknown contexts, but a hearth on the site produced a date of 180 cal. BC- cal. AD 90. The 'safety-pin' type fibula from White Rocks, Co. Antrim was found between two hearths in the inter-dune hollow. One of these hearths produced a date of 359 cal. BC- cal. AD 49. The fibula, however, was found on the old ground surface where an English silver halfpenny of Henry II was also discovered. Also situated within the dune was an undated burial which may have represented a separate phase of activity which the fibula could also have been associated with. At Maulane East the pit that contained the two iron objects lay adjacent to a pit which produced a date of 370-10 cal. BC. The miniature bronze axe found at Kilsmullan was a surface find, but excavation that resulted because of this find revealed a bowl furnace beneath the find spot which produced a date of 360–30 cal. BC. The spiral-headed pin from Rath (Site 27) was from an undated linear ditch which was associated with the water pits that produced dates of c. 390-190 cal. BC.

Late Iron Age finds included pottery (souterrain ware) from features excavated at Soldier's Hill and the lip of a jug or small amphora found at Clogher Demesne, Co. Tyrone. Stone finds included two quartz fragments from the fill of the ditch at Rath na Ríogh, a chip from a polished stone axehead from Clonmoney, Co. Clare flint debitage, a concaved end scraper, a possible second scraper and a flint flake from Muckridge 1, Co. Cork a worked stone with incised scratches from the flue at Knockbrack, Co. Kerry a small, pointed, perforated stone object from the lower levels of a hearth located in the primary occupation level at Reask, Co. Kerry and some worked flint from the ditch fill at Marshes Upper, Louth (Area 17).

Metal objects included a bronze fibula from the fill of the ditch at Rath na Ríogh, a copper alloy pin found at Clonmoney, Co. Clare an iron blade fragment from the furnace site of Knockbrack, Co. Kerry a penannular brooch, a pointed blade and an iron point from bowl furnaces at Altanagh, Co. Tyrone and a bronze spiral finger/toe ring and a 'safety pin' brooch from the hillfort site at Clogher Demesne, Co. Tyrone. Crucible fragments were also recovered from the interior of structure G at Reask. Other finds from this period were of glass and bone. A purple glass bangle was recovered from the fill of the ditch at Rath na Ríogh. Glass beads were recovered from the sites of Tully, Co. Monaghan; Muckridge 1, Co. Cork and Reask, Co. Kerry. A single-sided bone comb was recovered from Tully.

Of these Late Iron Age finds, those which came from dated contexts included those from the ditch fills of Rath na Ríogh, and the finds from Clonmoney, Co. Clare recovered from a charcoal spread beneath a field wall. The finds from the bowl furnaces at Altanagh were found in

contexts attributed to the radiocarbon date of cal. AD 262–618, while the finds from the backfill of the enclosure ditch at Marshes Upper, Co. Louth (Area 17) came from a context dated to cal. AD 350–530. Artefacts from unknown contexts included the finds from Tully from the (dated) phase 1 occupation surface. The finds from Muckridge 1, Cork from undated contexts, but one pit on the site did produce a Late Iron Age. The site of Wattstown, Co. Derry produced a date of cal. AD 320–420, but the relationship between this date and the finds is unknown. The finds recovered from the metalworking site at Knockbrack, Co. Kerry were recovered from pit and flue features associated with a furnace which was dated to cal. AD 110–380. The finds from Clogher Demesne, Co. Tyrone were recovered from the hillfort ditch and the internal palisade enclosure ditch. These phases of construction were associated with Late Iron Age radiocarbon dates.

6.3. Summary accounts of the chronological stages

6.3.1. Sites dating to the Late Bronze Age

Settlement evidence for this time period can be identified in the remains of a number of unenclosed settlements, as well as some ephemeral settlement evidence in the form of posts, pits and deposits. The unenclosed sites include the stone hut and annex at Coarha More, Valentia Island, Co. Kerry, the two stone forts at Aughinish Island, Co. Limerick, the circular bank and hearth at Knocknarea, Hut 2, Co. Sligo, the foundation/palisade trench of structure 9 at Curraghatoo, Co. Tipperary, and the gully which formed a partial circle at Ballincurra, Co. Limerick. More ephemeral settlement evidence came in the form of a series of pits, charcoal rich deposits and two possible troughs at Rossan 1, some shallow charcoal filled pits situated on a souterrain floor at Marshes Upper, Co. Louth, a pit at Kilsharvan 4, Co. Meath, a pit and windbreak at Marshes Upper, Area 17, Co. Louth, some pits at Rath-Healy 2 Co. Cork, a pit and posthole at Cloghers, Co. Kerry, and a pit at Monanny 1 Co. Monaghan. The early phase of the multi-period enclosure site at Flemingtown, Co. Dublin dated to 985-817 cal. BC. Larger enclosures with features dating to this period include the bivallate enclosure at Stamullin Co. Meath, the univallate enclosure at Lagavooreen, Site 17, Co. Meath, the multi-vallate hillfort enclosure at Rahally, Co. Galway, Haughey's Fort, Co. Armagh, Raffin Fort, Co. Meath, Dún Aonghasa, Co. Galway, and the multi-period hillfort at Clogher Demesne, Co. Tyrone.

Other settlement evidence for this period was in the form of Crannog occupation, evidence for which came from Lough Gara, Kila 021, Co.

Sligo. Phases of activity dating to this period were also identified on the multi-period crannogs of Island MacHugh, Co. Tyrone; Coolure Demesne, Co. Westmeath; and Moynagh Lough, Co. Meath. A date for this period was obtained from the multi-period crannog on Lough Eskragh, however, from an unknown context. Evidence for lakeshore activity was also identified in the form of a wooden lakeshore platform at Knocknalappa, Co. Clare where the second construction phase produced a date of 1026–842 cal. BC.

Dates obtained from burnt mounds for this period came from Barrees, Co. Cork; Killoran 26, Co. Tipperary; Drumcalpin, Co. Cavan; Lack West, Mayo; Killeens, Site 1, Cork; Lyracrumpane, Kerry; Ballynoe West, Ballyclogh, site 2 Co. Cork; Castleinch, Kilkenny; Fermoy 4, Cork; Ballynahina 1, Cork; and three burnt mounds in Smithstown, Clare. Two burnt mounds from Cahiracon, Co. Clare and one from Parksgrove 2, Co. Kilkenny were part of larger multi-phased complexes. Dates were also obtained from a burnt spread, without an associated pit, at Drumbo, Co. Cavan. At Ballynattin, Co. Wicklow a dendrochronological date of 856–855 BC was obtained from a stake found beneath a wooden surface that was underlying the burnt spread and, therefore, the burnt spread would have post-dated this dendro-date.

Wetland sites for this period consisted of trackways excavated in the Annaghcorrib, Garryduff bog Co. Galway; Derryoghil bog, Co. Longford (Derryoghil 1, Derryoghil 4, Derryoghil 18, Derryoghil 24,), Derryville Bog, Co. Tipperary (Killoran 69), Derrybrat Bog, Co. Offaly; (Track C), Cloncreen Bog Co. Offaly; Littleton Bog (Tipperary, Track A), Edercloon, Co. Longford (EDC9, EDC44), and at Baunaghra, Co. Laois. Other wetland features included two wooden platforms at

Edercloon, Co. Longford (EDC27, EDC34), a wooden hurdle (Derryoghil 5), a stake row (Derryfadda 209), and a stone trackway at Dromteewakeen, Co. Kerry.

The only dated midden from this phase came from a surface midden at False Bay, Co. Galway which produced a date of 1285–820 cal. BC.

Two stone circle sites produced dates relating to this phase of activity. A date of 919–774 cal. BC was obtained from the stone circle at Cashelkeely, Co. Kerry. This date came from a sample taken from the stone layer below the monument which was used to level the ground prior to the stone circle's erection. The second was from the stone circle at Drombeg, Co. Cork. Here the date was obtained from charred deposits on pot sherds taken from a central pit at the interior of the stone circle. The dates from these stone circles only provide evidence for activities surrounding the monument's construction and use, as opposed to dating the monument itself. A stone cairn at Beaghmore, Co. Tyrone, also associated with a larger stone circle complex, produced a date of 997–801 cal. BC. Secondary activity dating to this period was found at the wedge tombs at Toormore, Co. Cork and Altar, Co. Cork.

Finds from sites dating to this phase include a worked timber object, flint waste flakes and sherds of pottery from the floor of the hut from Coarha More, Valentia Island, Co. Kerry, coarse pottery, a bronze chisel of Dowris type, two saddle querns, and a pin and bit of possible Hallstatt C type from Aughinish Island (Limerick), a stone axe fragment from the crannog Kila 021, Lough Gara (Sligo), a polished stone axehead, coarse pottery, and a late La Tène artefact of unknown function from the ditch fills at Rahally, Co. Galway; a Class 4 sword, a bronze ring, a sunflower pin and lignite and shale bracelets from the artificial platform at

Knocknalappa, Co. Clare, and a single event deposition of a polished stone, a saddle quern and three clay objects from the outer ditch at Stamullin, Co. Meath.

Interestingly the earliest date recorded in the database from an iron-working context comes from a bloom smithing hearth at the metalworking site Rossan 6, Co. Meath. This produced a date of 820–780 cal. BC.

6.3.2. Sites dating to the radiocarbon plateau – Early Iron Age

Based on the information collected in the database, it is possible to construct a basic outline of the evidence that falls within the chronological period defined by the difficulties of obtaining precision radiocarbon dates at 2650–2450 BP (e.g. van Geel et al 1996). Whilst this is not ideal as a cultural marker, it does provide an overview of the characteristics of this period (roughly 750–400 BC). A number of dates in the database do not appear to directly reflect episodes of human activity relevant to this period but, rather, date earlier and later features, such as Mount Sandel, Co. Derry.

Settlement activity can be identified at a number of existing sites such as Dún Aonghusa, Co. Galway and Rathgall, Co. Wicklow, and the less imposing sites at Donegore, Co. Antrim, Raffin Fort, Co. Meath and Clogher, Co. Tyrone. A date in this phase was obtained from the base of the ditch of the promontory fort at Dunbeg, Co. Kerry. Enclosed settlements appear to have been constructed at Navan Fort, Co. Armagh, Waterunder, Mell, Co. Louth, Kilsharvan 16, Co. Meath, and Ballingayrour, Co. Limerick. Unenclosed settlement has been recorded at Scrabo, Co. Down)[1] and possibly the 'Emerald' phase at Dún Ailinne

Co. Kildare.

The structural evidence at these sites does not immediately suggest that they incorporate any distinctive chronological markers as it includes slot built structures (Scrabo), stone-footed structures (Dún Aonghusa) and post-built structures (Donegore).

Other settlement evidence dating to this period include crannogs at Lough Gara, Kila 021, Co. Sligo; Lough Eskragh A, Co. Tyrone and Lough Eskragh C Co. Tyrone and structures from wetland contexts in Counties Clare, Co. Longford, Tipperary and Tyrone.

More ephemeral settlement remains were recorded at Skahanagh North, Co. Cork where pits and a hearth were present, and, Cloghers, Co. Kerry, Claristown 4, Co. Meath; Kilsharvan 5, Co. Meath; and Cloongownagh, Co. Roscommon where isolated pits were dated to this phase. Other evidence of this kind included a date from a kiln at Adamstown 2, Co. Waterford and a hearth at Monknewtown Co. Meath. Coastal middens dating to this period include Poul Gorm, Co. Cork; Mannin, Co. Galway and Culleenamore Co. Sligo.

Dates within this period were returned from burnt mounds sites including the second episode of use at Cahiracon, Co. Clare, various contexts at Killulla Co. Clare including an associated hut, Shanakea Beg, Co. Clare; Smithstown, Co. Clare; Ballynahina 1, Co. Cork; the latest phase at Drombeg, Co. Cork associated with a structure, Scartbarry 6, Co. Cork also associated with a structure, Greeneenagh, Co. Galway; Coarha More, Co. Kerry where a structure was present, Lyracrumpane, Co. Kerry; Catstown Co. Kilkenny; Parksgrove 3, Co. Kilkenny; Coolfin 2, Co. Laois; Marshes Upper, Area 17 Co. Louth; Colp West, Co. Meath possibly associated with a structure, Dungeer Co. Wexford. The

association between burnt mounds and structures, at around 33%, is much higher for this period than the Bronze Age (less than 5%).

Artefactual material dated to this phase includes a saddle quern, lithics and a whetstone at Killulla, Co. Clare, coarse pottery, lithics and a spindle whorl at Scrabo, Co. Down, a sherd of pottery and a piece of slag from Greeneenagh Co. Galway, lithics and coarse pottery at Coarha More, Co. Kerry, iron nails and metalworking debris at Parksgrove 1, Co. Kilkenny, pottery at Ballingayrour, Co. Limerick, pottery from a feature which may be earlier at Marchers Upper, Area 17, Co. Louth, flint, a fossil and a copper alloy object at Waterunder, Mell, Co. Louth, coarse pottery and a horn punch at Kilsharvan 16, Co. Meath, coarse ware pottery, saddle querns, a jet bracelet, stone axe and wooden objects at Lough Eskragh A, Co. Tyrone.

Metalworking evidence from Structure G at Reask, Co. Kerry also returned dates within this period, but dates from the associated structure are post-400 BC suggesting the metalworking date either represents an earlier episode or reflect old wood. A broad date range for Parksgrove 1, Co. Kilkenny also extends considerably later (to 262 BC). Dates from two pits associated with metalworking activities were obtained from Kinnegad 2, Co. Westmeath.

Activity at mortuary monuments included the wedge tombs at Altar, Co. Cork and Toormoore, Co. Cork, a ringditch at Rath, Site 27, Co. Meath, a pit containing burnt grain and a cup marked stone at Carrowmore 26, Co. Sligo. The double-banked earthwork at Teltown, Co. Meath also dated to this period.

A number of observations can be made at this point. There is no clear picture emerging of monument construction during this phase. While some burial evidence is suggested by the construction of a ring-ditch at Rath, Site 27 Co. Meath, mainly there are indications of the re-use of megalithic tombs, such as in Cork and Carrowmore. The broader picture from the settlement evidence reflects a reasonably broad geographic distribution. Settlements appear small-scale, often enclosed or placed within pre-existing enclosures. Their excavation has produced a limited artefactual repertoire with little evidence for metalworking. Artefactual material is known from eleven sites (if one excludes Parksgrove 1, Co. Kilkenny due to the broad date range), with seven producing coarse pottery and two producing metal slag (not including Parksgrove 1).

Burnt mounds continue in use, if at a lower frequency than pre-750 BC, and there is a greater emphasis on associated structures possibly indicating a function more closely related to ritualized activities, such as steam-bathing, than previously. It is perhaps notable that the double-celled (figure of eight) type structures make their first appearance associated with burnt mounds at this time.

6.3.3. Sites dating to the Developed Iron Age

A number of enclosed multi-period settlement sites contained features which produced dates relating to this period. These included pits at the Late Bronze Age hilltop enclosure Haughey's Fort, Co. Armagh, a single pit at the large univallate enclosure Lagavooreen Site 17, Co. Meath, and the earliest phases of activity at Johnstown 1, Co. Meath.

Unenclosed circular structures included the roundhouse at Carrickmines Great Co. Dublin, the penannular trenches at Ballyhenry Rath 2, Co. Antrim, the post-built round house structure at Ballydavis, Co. Louth, the curvilinear gully at Ballycullen Site 3, Co. Dublin, the circular structure at Magheraboy, Co. Sligo, the settlement enclosure at Luffertan, Co. Sligo, the circular structure at Killydonoghoe AR 7, Co. Cork, and the c-shaped structure 1 at Ballinaspig More 5, Co. Cork. A possible hut and gully site was also identified associated with the Dorsey linear earthwork.

Other settlement evidence relating to this period included the crannog sites Kila 016, Kila 046 and 'Crannog 61' Lough Gara, Co. Sligo.

Other enclosure sites dating to this period included the ditched circular enclosure at Ninch/Laytown, Co. Meath), two ring ditches at Cookstown, Co. Meath and Kerlogue, site 4/5, Co. Wexford) and three circular enclosures at Lislackagh, Co. Mayo. The royal site enclosures also contained phases including Navan Fort, Co. Armagh Site A, Site B (40m structure), and the Site C/Site A phase A figure-of-eight enclosure, the Dún Ailinne, Co. Kildare White, Rose and Mauve construction phases, and the enclosure at Rath na Ríogh, Co. Meath.

More ephemeral settlement evidence came in the form of hearths, pits, post and stake-holes. These features were found at Clonard or Folkstown Great, Co. Dublin; Bay Farm II and III; Co. Antrim, Crossreagh West, Co. Derry; Muckerstown, Co. Meath; Cuffsborough 5, Co. Laois; Claristown 2, Co. Meath; Claristown 3, Co. Meath; Moyvalley 1, Co. Kildare; Baltrasna, Co. Meath; Clonmacnoise, Co. Offaly; Cloonalour, Co. Kerry; Mount Sandel, Co. Derry; Stagpark 1, Co. Cork; Curraheen 1, Co. Cork; Curraheen 4, Co. Cork; Bricketstown, Co. Wexford; Caltragh, Co. Sligo; Maulane East 1, Co. Cork; Ballynacarrick 1, Co. Donegal and White Rocks, Co. Antrim. Other settlement evidence came in the form of a stone wall in Slievegore bog, Mullaboy, Co. Derry. A date obtained from peat below the collapse of the wall provided

terminus post quem date of 165 cal. BC- cal. AD 60 for the wall.

Sites identified as metalworking sites containing furnaces included Leap 1 Co. Laois; Reask, Co. Kerry; Kinnegad 2, Co. Westmeath; Derryvorrigan, Laois; Tonybaun, Co. Mayo; Mell, Louth; Carrickmines Great, Dublin; Dundalk, Marshes Upper, Area 16, Co. Louth; Hardwood 3, Meath; Johnstown 3, Co. Meath; Kilrussane AR 27, Co. Cork; Trantstown, Co. Cork; Lisnagar Demesne, Co. Cork; Derrinsallagh 5, Laois; Cherryville, Co. Kildare; and the Rath na Riogh, Co. Meath prebank phase. Possible furnaces were identified at Kilsmullan, Co. Fermanagh and Ballinvinny North, Co. Cork.

Other sites with features associated with metalworking activities included Balregan, Co. Louth which contained pits with evidence of metalworking, Johnstown 1, Co. Meath where over 2 tonnes of metallurgical waste was recovered, and Rath Site 27, Co. Meath where two waterholes with associated ditches, pits and postholes were identified as being associated with metalworking. A large D-shaped enclosure in Harlockstown, Co. Meath was found to contain internal features indicative of extensive metalworking activities. These included a windbreak, bowl furnaces, pits, linear features, hearths, a keyhole kiln and associated ditches. The site was, however, was dated by its association with a small ring barrow which produced a date of 180 cal. BC- cal. AD 30.

Charcoal production pits were identified at Monganstown 1, Co. Westmeath (alongside six furnaces), and a possible charcoal pit at Barnasallagh 1, Co. Laois.

Trackways found in wetland sites dating to this period were discovered in Tipperary: Derryville Bog (Killoran 75, 100, 141, 169, 178, 226, 248,

301, 312, 314, 315, Derryfadda 201 and 203); Offaly: Derrybrat Bog, Broughal (Track A and Track B) and the Tumbeagh Bog, Tumbeagh; Longford: (Corlea 1 and Derryart) and Edercloon (EDC6, EDC7, EDC26a, EDC28, EDC31, EDC37, EDC40); and Kildare in the Lullymore Bog (Track 2). Other wetland features identified included wooden platforms from the Derryville Bog, Co. Tipperary (Derryfadda 6, Derryfadda 9 and Derryfadda 214), and a hurdle in Newrath Kilkenny (Site 34).

Other site types dating to this Iron Age phase included the linear earthworks- the Dorsey, Co. Armagh, The Black Pig's Dyke, Co. Monaghan and Doon of Drumsna, burnt mounds, middens and spreads. Burnt mounds and associated pits and postholes were found in Balregan, Co. Louth; Cragbrien, Clare; Coolgarriv, Kerry; and Fermoy Wood, Cork. Two middens were recorded for this time period, one in Ballymullholland 1, Co.Derry) and the other in Mannin 1, Co. Galway. A charcoal rich spread in Ballynacraig Newry, Co. Down produced a date of 360–200 cal. BC.

Finds from settlement and enclosure sites during this phase of Iron Age activity included a bronze chisel, a bronze pin (stem) and bronze rings from the crannóg Kila 016, Lough Gara, Co. Sligo, some fragments of iron, a small iron 'strap', and glass beads were recovered from Haughey's Fort, Co. Armagh a flint, possible lithic debitage, a possible core and a retouched flint piercer from Carrickmines Great, Co. Dublin, an iron ring from a rubbish pit in Claristown 2, Co. Meath, an iron scissors, an iron knife, an iron arrowhead, a necklace of sea-shells, glass beads, stone artefacts, flint waste and retouched chert from Luffertan, Co. Sligo, three corroded ferrous objects, coarse undecorated pottery, possible glass slag,

flint flakes and a fragmentary leaf-shaped flint arrowhead from Ballycullen Site 3, Oldcourt, Co. Dublin, a gridded stone and sherds of a plain, flat-based, urn-like vessel from Ballyhenry, Rath 2, Co. Antrim, a fragment of a 'safety-pin' type fibula, pieces of worked flint, sherds of hand-made pottery from White Rocks, Co. Antrim, prehistoric pottery, half a chert bead and struck flint from Kerlogue, site 4/5, Co. Wexford), a sherd of possible coarse ware and waste flint from Lagavooreen, Site 17, Co. Meath, a purple glass bangle, two pieces of iron, a bronze fibula, and quartz fragments from the ditch fills at Rath na Ríogh, Co. Meath, a broken whetstone, prehistoric pottery, a broken saddle quern, a hone stone, a possible hammerstone and an undiagnostic split pebble of flint from Killydonoghoe AR 7 (Cork), a La Tène iron sword from the Mauve phase at Dún Ailinne (Kildare), two corroded iron objects from Maulane East 1, Co. Cork, and coarse pottery sherds from Ballynacraig, Newry, Co. Down.

Finds from metalworking sites included a miniature bronze socketed axe from Kilsmullan, Co. Fermanagh (surface find), a complete iron socketed axehead, fragments of shattered blue glass, bronze and iron fragments, a crucible, and mould fragments from the pre-bank phase of Rath na Riogh, Co. Meath), a metal ball (possibly of iron), a small ring of metal, and a piece of copper alloy (bronze) from Derryvorrigan, Co. Laois, four wooden vessels, prehistoric pottery and an Iron Age spiralheaded pin from the waterholes and linear ditches at Rath Site 27, Co. Meath, and a piece of a clay lid from Lisnagar Demesne, Co. Cork.

6.3.4. Sites dating to the Late Iron Age

There are dates from early phases (or possibly pre-construction) phases of ringforts including the first phase at Tully, Co. Antrim, a palisade trench and gullies at Dunsilly, Co. Antrim, the primary phase at Gransha, Co. Down, Tullylish, Co. Down, layers pre-dating the ringfort at Lisnaskea, Co. Fermanagh, the primary occupation layer at Reask, Co. Kerry, an early phase at Castletown Kilberry, Co. Meath, early activity at Cloongownagh, Co. Roscommon and from pre-ringfort phases at Mullaghbane, Co. Tyrone. A pre-motte phase of house construction was also found to date to this period at Balriggan, Co. Louth.

A date within this phase was returned for a bank and enclosure on top of Lyles Hill (Antrim), a 50 m enclosure on top of Cathedral Hill, Co. Armagh, Ballybrowney Lower, Co. Cork[2], the later phase at Flemingtown, Co. Dublin, some features at Dún Ailinne, Co. Kildare), the first phase of the 50 m diameter enclosure at Millockstown, Co. Louth, features at Rath na Ríogh and Rath of the Synods, Tara, Co. Meath), the enclosure at Dathi's Mound, Rathcroghan, Co. Roscommon, late phase of occupation of the Navan Fort Site A ring ditch, a number of phases of activity at Clogher, Co. Tyrone and possibly Rathgall, Co. Wicklow.

The only evidence for crannogs being constructed at this time was returned from Teeshan, Co. Antrim, Lough Gara, Co. Sligo, and possibly Coolure Demesne, Co. Westmeath.

Other settlement evidence from this phase of the Iron Age includes features such as pits at Goodland, Co. Antrim, a hearth at Scotch Street, Co. Armagh, postholes and a hearth at Larne, Co. Antrim, a possible hearth at Clonmoney, Co. Clare, a pit associated with other settlement evidence at Muckridge 1, Co. Cork, pits and postholes at Solder's Hill, Wattstown, Co. Derry, pits, hearths and postholes at the Brehon's Chair, Co. Dublin), Ballyvelly, Co. Kerry, pits including iron slag at Cloghermore, Co. Kerry, corn drying kilns at Marshes Upper, Area 17, Co. Louth, a cooking pit at Marshes Upper, Area 8, Co. Louth, kilns and pits at Colp West, Co. Meath, ditches at Chancellorsland, Co. Tipperary and features at Taghmon, Co. Wexford.

Metalworking was indicated at a number of sites such as Cloghermore, Co. Kerry, Knockbrack, Co. Kerry and Altanagh, Co. Tyrone. Burnt mounds at Ballymackeamore, Co. Limerick, Cloongownagh, Co. Roscommon, while trackways of this date were recorded at Valencia, Co. Kerry, Lullymore East, Co. Kildare, Clonsast Co. Offaly. Two kilns at Mell, Co. Louth that were part of a larger complex of kilns and bowl furnaces produced dates relating to this phase.

Deposits in the court tomb at Annaghmare, Co. Armagh, wedge tomb at Altar, Co. Cork, the tombs at Carrowmore 26, Co. Sligo and Grange West, Co. Sligo. Whilst a sod layer within the mound at Newgrange returned a date of AD 259–536 (UB-360).

In a number of cases dates associated with monuments do not clearly identify them with this period. These include a date of AD 92–339 (UB-3721) is from peat overlying the Claidh Dubh which is a terminus ante quem, a date of AD 256–416 (GrN-17511) returned from the base of the ditch and bank enclosing Reenascreena South, Co. Cork stone circle. A similar date was obtained from the upper fill of the ditch of Lissyviggeen, Co. Kerry. A date from the old sod layer at Narraghmore, Co. Kildare is a terminus post quem of AD 68–777 (P-2412) for construction at the site.

Finds include a single-sided bone comb and dumb-bell bead from Tully, Co. Antrim, coarse pottery at Larne, Co. Antrim, iron slag at Cathedral Hill, Co. Armagh, a copper alloy pin and chip of a polished stone axe at Clonmoney, Co. Clare, lithics, iron slag and a glass bead at Muckridge 1, Co. Cork, coarse pottery at Soldier's Hill, Wattstown, Co. Derry, iron slag at Cloghermore, Co. Kerry, iron slag and an iron blade at Knockbrack, Co. Kerry, blue glass beads, iron working at Reask, Co. Kerry, various finds including lithics, iron working debris, a copper alloy pin and lignite were recovered at Cloongownagh, Co. Roscommon, slag, a brooch and an iron point from Altanagh, Co. Tyrone, copper alloy pieces and pottery from Clogher, Co. Tyrone.

A number of observations can be made at this point. There is a clearer picture emerging of monument construction during this phase at key sites such as Tara, Rathcroghan and Clogher. Again, the broader picture from the settlement evidence reflects a reasonable geographic distribution. Settlements are small-scale, although they appear to rarely be enclosed although a significant number are succeeded by ringforts. Burnt mounds continue in use, at a very low frequency, although with no associated structures.

7. Acknowledgements

We owe thanks to a large number of people who have supported the project in many ways; most importantly, those people and institutions who informed us about relevant sites and provided access to data. We are also indebted to those people who took the time to check their records and informed us about the fact that they had not Iron age sites. Without their help this project would have been virtually impossible (in alphabetic order):

Kieran Campbell Robert M. Chapple, Northern Archaeological Consultancy Ltd Gabriel Cooney, UCD School of Archaeology Dominic Delaney, Dominic Delany & Associates Ian S. Elliott, IGAS Ltd Emer Dennehy Margaret Gowen, Margaret Gowen& Co. Ltd Richard Gillespie, Mayo County Council Eoin Halpin, Archaeological Develoment Services Ltd Graham Hull, TVAS Ireland Ltd Penny Johnston, Eachtra Archaeological Projects Niall Kenny, Archaeological Consultancy Services Ltd Simon Large, Northern Archaeological Consultancy Ltd Patricia Lynch Catherine McLoughlin, Stafford McLoughlin Archaeology Conor McDermott, UCD School of Archaeology Tiernan McGarry, UCD School of Archaeology Gill McLoughlin, Irish Archaeological Consultancy Ltd Sarah Milliken, University of Oxford Colm Moloney, Headland Archaeology Ltd Cathy Moore

Eoghan Moore
Deirdre Murphy, Archaeological Consultancy Services Ltd
Elizabeth O'Brien
Billy O'Brien, University College Cork
Ellen O'Carroll, Ellen O'Carroll Archaeological Consultancy

Lorna O'Donnell, Margaret Gowen & Co. Ltd Aidan O'Sullivan, UCD School of Archaeology Robert Sands, UCD School of Archaeology Eoin Sullivan, Gort Archaeology Ronan Swan, National Roads Authority Kate Taylor, TVAS Ireland Ltd John Tierney, Eachtra Archaeological Projects

8. Conclusions and Outlook

As outlined in this report, the project team have brought this phase of the research to a successful conclusion, having produced a comprehensive database containing the available evidence for settlement in Ireland during the Iron Age. The project has established that there is now a considerable body of dated Iron Age sites which can inform us about where and how people lived during this period, and, will also form the basis for the study of broader themes such the relationship between environmental and cultural change and regionality. Furthermore, the project has significantly improved our potential understanding of the wider cultural backdrop of enigmatic sites such as the so-called Royal Sites, and, the problematic highly selective and regionally restricted artefact record.

The basis for this has been laid in form of the catalogue of sites appended to this report and the initial analysis of which has been presented in the previous pages. This initial phase of data collection and interpretation has already fundamentally changed the current state of knowledge of the chronological, regional, morphological and cultural parameters of the Irish Iron Age. This study clearly demonstrates how the grey literature can not just be transformed into new knowledge about the past, but can be employed to completely re-define and rewrite such a significant episode of Irish prehistory. While this is certainly a situation that is somewhat unique to the Iron Age in Ireland, with its dearth of previously known vernacular sites, it nevertheless reinforces the necessity of the integration of similar new data into future studies.

At the same time this project has touched upon some issues which impact upon the potential to successfully deploy recently-generated evidence into new studies, such as: methods for representing data in site reports; dating strategies applied to sites; the submission of site reports (and *Excavations Bulletin* summaries) prior to post-excavation analysis, a substantial issue when radiocarbon dating is the main method of establishing the chronological context of the site. While these are issues may have particularly impacted on our knowledge of the Irish Iron Age, the implications for the study of other periods may be not as obvious but similarly problematic. These issues require further consideration and exploration in a collaborative setting which may lead to an improvement in dating strategies, sample selection and documentation and licensing procedure as well as strategies of dealing with the issue of the integration of post-excavation analysis results in publication.

The archaeological data collated requires further detailed study which was outside the scope of this particular project. The consultation of the site reports for a detailed analysis of site characteristics, site morphologies, stratigraphy, and associations of radiocarbon dates, finds, residues and environmental information will shed further light on the period. The more detailed analysis of distributional patterns and the landscape setting of sites will further lay the basis for the discussion of issues of regionality, relationship between settlement and environment in the Iron Age and also allow an informed assessment of how recent recovery techniques have shaped the new archaeological record.

9. Bibliography

Anonymous, 1958. Ballygalley Hill, Co. Antrim. *Proceedings of the Prehistoric Society* 24, 218. Baillie, MG.L. 1988. The Dating of the Timbers from Navan Fort and the Dorsey Co. Armagh. *Emania* 4, 37-40.

Barry, T.B. 1981. Archaeological excavations at Dunbeg promontory fort, Co. Kerry, 1977. *Proceedings of the Royal Irish Academy* 81C, 295-329.

Bergh, S. 1995. Landscape of the Monuments: A Study of the Passage Tombs in the Cuil Irra Region, Co. Sligo, Ireland. Stockholm, Riksantikvarieambetet Arkeologiska undersokningar.

Bowen, P. 2006. Caw. In Bennett, I. (ed.), *Excavations 2003: summary accounts of archaeological excavations in Ireland*. Bray: Wordwell Ltd, 80-1, no. 362.

Brady, K. 2002. Carrigeendaniel. In Bennett, I. (ed.), Excavations 2000: summary accounts of archaeological excavations in Ireland. Bray: Wordwell Ltd, 142-3, no. 424.

Bradley, J. 1984-5. Excavations at Moynagh Lough 1984. Ríocht na Midhe VII (4), 79-92. Bradley, J. 1991. Excavations at Moynagh Lough, Co. Meath. Journal of the Royal Society of Antiquaries of Ireland 121, 5-26.

Bradley, J. 1996. Moynagh Lough, Brittas. In Bennett, I. (ed.), *Excavations 1995: summary accounts of archaeological excavations in Ireland*. Bray: Wordwell Ltd, 69-70, no. 228.

Bradley, J. 1997. Archaeological excavations at Moynagh Lough, Co. Meath 1995-96. *Ríocht na Midhe* IX (3), 50-61.

Brannan, N.F. 1981-2. A Rescue Excavation at Lisdoo, Lisnaskea, County Fermanagh. *Ulster Journal of Archaeology* 44 and 45, 53-59.

Brindley, A.L., Lanting, J.N. and Mook, W.G. 1990. Radiocarbon dates from Irish fulachta fiadh and other burnt mounds. *The Journal of Irish Archaeology* 5, 25-33.

Brindley, A.L. & Lanting, J.N. 1991/2. Radiocarbon dates from wedge tombs. *The Journal of Irish Archaeology* 6, 19-26.

Brindley, A.L. & Lanting, J.N. 1998. Radiocarbon dates for Irish trackways. *The Journal of Irish Archaeology* 9, 45-67.

Buckley, V. and Lawless, C. 1988. Two C14 Dates For Fulachta Fiadh At Turlough, Near Castlebar – Evidence For The Prehistoric 'Mini-Nuclear Winter' In Co. Mayo. *Cathair Na Mart* 8 (1), 23-25.

Burenhult, G. 1984. *The Archaeology of Carronmore*. Stockholm, Burenhults Forlag. Burleigh, R., Hewson, A. & Meeks, N. 1976. British Museum natural radiocarbon measurements VIII. *Radiocarbon* 18 (1), 16-42.

Byrnes, E. 2007a. Flemingtown. In Grogan, E., Johnston, P. and O'Donnell, L. *The Bronze Age Landscapes of the Pipeline to the West.* Wicklow: Wordwell, 219-220, no. 593.

Byrnes, E. 2007b. Clonard or Folkstown Great. In Grogan, E., Johnston, P. and O'Donnell, L. The Bronze Age Landscapes of the Pipeline to the West. Wicklow: Wordwell, 217-218, no. 494.

Clarke, L. and Murphy, D. 2002. Excavation of a Bronze Age enclosure (Site 17) at Lagavooren townland, Co. Meath. *Ríocht na Midhe* XIII, 18-22.

Clarke, L. 2003a. Colp West. In Bennett, I. (ed.), Excavations 2001: summary accounts of archaeological excavations in Ireland. Bray: Wordwell Ltd, 290-292, no. 952.

Clarke, L. 2003b. Colp West. In Bennett, I. (ed.), Excavations 2001: summary accounts of archaeological excavations in Ireland. Bray: Wordwell Ltd, 292, no. 954.

Clarke, L. 2004. Johnstown 1: Archaeological Excavation of a Multi-period Burial, Settlement and Industrial Site. M4 Kinnegad-Enfield-Kilcock Motorway Scheme. Unpublished report for Archaeological Consultancy Services Ltd.

Clutterbuck, R. 2007. Cookstown. In Bennett, I. (ed.), Excavations 2004: summary accounts of archaeological excavations in Ireland. Bray: Wordwell Ltd, 300-2, no. 1211.

Collins, A.E.P. 1952. Excavations in the Sandhills at Dundrum, Co. Down, 1950-51. *Ulster Journal of Archaeology* 15, 2-26.

Collins, A.E.P. and Seaby, W.A. 1960. Structures and small finds discovered at Lough Eskragh, Co. Tyrone. *Ulster Journal of Archaeology* 23, 25-37.

Collins, A.E.P. 1977. A Sand-Dune Site at the White Rocks, County Antrim. *Ulster Journal of Archaeology* 40, 21-26.

Condit, T. and Buckley, V.M. 1989. The 'Doom' of Drumsna-Gateways to Connacht. *Emania* 6, 12-14.

Connolly, A. 1998. Ballynattin. In Bennett, I. (ed.), Excavations 1997: summary accounts of archaeological excavations in Ireland. Bray: Wordwell Ltd, 196-7, no.609.

Corcoran, E. 2004. K-E-K M4 Motorway, Contract 1, Rossan 1. Unpublished report for Archaeological Consultancy Services Ltd.

Corcoran, E. 2007. OF-CL00002, Clonad. In Bennett, I. (ed.), Excavations 2004: summary accounts of archaeological excavations in Ireland. Bray: Wordwell, 361-2, no. 1388.

Cotter, C. 1994. 'Dun Aonghasa', Kilmurvey, Inismór. In Bennett, I. (ed.), Excavations 1993: summary accounts of archaeological excavations in Ireland. Bray: Wordwell, no. 112.

Cotter, C. 1995a. 'Dún Aonghusa', Kilmurvey, Inis Mór. In Bennett, I. (ed.), Excavations 1994: summary accounts of archaeological excavations in Ireland. Bray: Wordwell, 39-40, no. 111.

Cotter, C. 1995b. Western Stone Fort Project: Interim report. *Discovery Programme Reports* 2, 1-11.

Cotter, C. 1996. Western Stone Fort Project: Interim report. *Discovery Programme Reports* 4, 1-14.

Coughlan, T, and Stevens, P. 2005. Killoran 18. In Gowen, M., Ó Néill, J. and Phillips, M. (eds.). *The Lisheen Mine Archaeological Project 1997-8*. Wicklow: Wordwell, 247-254.

Cross, S. 1998a. DER234, Killoran. In Bennett, I. (ed.), Excavations 1997: summary accounts of archaeological excavations in Ireland. Bray: Wordwell Ltd, 169-70, no.520.

Cross, S. 1998b. DER75, Killoran. In Bennett, I. (ed.), Excavations 1997: summary accounts of archaeological excavations in Ireland. Bray: Wordwell Ltd, 170, no.521.

Cross, S. 1998c. DER312, Killoran. In Bennett, I. (ed.), Excavations 1997: summary accounts of archaeological excavations in Ireland. Bray: Wordwell Ltd, 170, no.522.

Cross, S. 1998d. DER315, Killoran. In Bennett, I. (ed.), Excavations 1997: summary accounts of archaeological excavations in Ireland. Bray: Wordwell Ltd, 170, no.523.

Cross, S. 1998e. DER31, Cooleeny. In Bennett, I. (ed.), Excavations 1997: summary accounts of archaeological excavations in Ireland. Bray: Wordwell Ltd, 170-1, no.524.

Cross, S. 1998f. DER315, Killoran. In Bennett, I. (ed.), Excavations 1997: summary accounts of archaeological excavations in Ireland. Bray: Wordwell Ltd, 171, no.525.

Cross May, S. 2005a. Killoran 312. In Gowen, M., Ó Néill, J. and Phillips, M. (eds.). *The Lisheen Mine Archaeological Project 1997-8*. Wicklow: Wordwell, 279-280.

Cross May, S. 2005b. Killoran 315. In Gowen, M., Ó Néill, J. and Phillips, M. (eds.). 2005. *The Lisheen Mine Archaeological Project 1997-8*. Wicklow: Wordwell, 281-282.

Cross May, S. 2005c. Killoran 234. In Gowen, M., Ó Néill, J. and Phillips, M. (eds.). 2005. *The Lisheen Mine Archaeological Project 1997-8*. Wicklow: Wordwell, 265.

Cross May, S. 2005d. Cooleeny 325. In Gowen, M., Ó Néill, J. and Phillips, M. (eds.). *The Lisheen Mine Archaeological Project 1997-8*. Wicklow: Wordwell, 226-227,

Cross May, S. 2005e. Cooleeny 31. In Gowen, M., Ó Néill, J. and Phillips, M. (eds.). *The Lisheen Mine Archaeological Project 1997-8*. Wicklow: Wordwell, 224-226.

Cynthia, G.B. and Harper, A.E. 1984. Excavations on Cathedral Hill, Armagh, 1968. *Ulster Journal of Archaeology* 47, 109-161.

Danaher, E. 2004. Curraheen 1. In Bennett, I. (ed.), Excavations 2002: summary accounts of archaeological excavations in Ireland. Bray: Wordwell Ltd, 74-75, no. 296.

Dennehy, E. 2007. Cahiracon. In Grogan, E., Johnston, P. and O'Donnell, L. *The Bronze Age Landscapes of the Pipeline to the West.* Wicklow: Wordwell, 188-189, no. 122a.

Dennehy, E. and Macleod, R. 2007. Cahiracon. In Grogan, E., Johnston, P. and O'Donnell, L. The Bronze Age Landscapes of the Pipeline to the West. Wicklow: Wordwell, 184-186, no. 119. Dennehy, E and Madigan, S. 2007. Cahiracon. In Grogan, E., Johnston, P. and O'Donnell, L. The Bronze Age Landscapes of the Pipeline to the West. Wicklow: Wordwell, 186-188, no. 120. Dennehy, E. and Sutton, B. 2007. Cahiracon. In Grogan, E., Johnston, P. and O'Donnell, L. The Bronze Age Landscapes of the Pipeline to the West. Wicklow: Wordwell, 190-91, no. 122c. Desmond, S. Ancient peoples, hidden landscapes- the archaeology of the M7/M8 motorway scheme. New Routes to the Past- Archaeology and the National Roads Authority Monograph Series No 4, 123-131 and 158-161.

Doody, M. 1990. Curraghatoor. In Bennett, I. (ed.), Excavations 1989: summary accounts of archaeological excavations in Ireland. Bray: Wordwell Ltd, 46, no.87.

Doody, M. 1995. Ballyhoura Hills Project: Interim report. Discovery Programme Reports 2, 12-38.

Doody, M. 1996. Ballyhoura Hills Project: Interim report. Discovery Programme Reports 4, 15-25.

Doody, M. 1997. Chancellorsland. In Bennett, I. (ed.), Excavations 1996: summary accounts of archaeological excavations in Ireland. Bray: Wordwell Ltd, 100, no.356.

Doody, M. 1999. Ballyhoura Hills Project. Discovery Programme Reports 5, 97-100.

Doody, M. 2006. Excavations at Curraghatoor, Co. Tipperary. Cork: University College Cork.

Elliott, R. 2003. Drinnanstown South. In Bennett, I. (ed.), Excavations 2001: summary accounts of archaeological excavations in Ireland. Bray: Wordwell Ltd, 189-90, no. 638.

Eogan, G. 2006. Some Archaeological sites at Tailteann and environs, Co. Meath. Ríocht na Midhe XVII, 16-29.

Fahy, E.M. 1959. A Recumbent-stone Circle at Drombeg, Co. Cork. *Journal of the Cork Historical and Archaeological Society* LXIV, No. 199, 1-27.

Fahy, E.M. 1960. A Hut and Cooking Places at Drombeg, Co. Cork. *Journal of the Cork Historical and Archaeological Society* LXV, No.201, 1-17.

Fallon, D. 2007. Baltrasna. In Bennett, I. (ed.), Excavations 2004: summary accounts of archaeological excavations in Ireland. Bray: Wordwell Ltd, 287-8, no. 1178.

Fanning, T. 1971. Narraghmore. In Delaney, T.G. (ed.), *Excavations 1971: summary reports of archaeological excavations in Ireland.* Association of Young Irish Archaeologists/The Ulster Archaeological Society/The Group for the Study of Irish Historic Settlement, Belfast, 15-16, no. 20.

Fanning, T. 1977-8. Excavation of a Ringfort at Narraghmore, Co. Kildare. *Journal of the Co. Kildare Archaeological Society* XVI (1), 71-2.

Fanning, T. 1981. Excavation of an Early Christian cemetery and settlement at Reask, County Kerry. *Proceedings of the Royal Irish Academy* 81C, 67-172.

Fegan, G. 2006. Ballydavis. In Bennett, I. (ed.), Excavations 2003: summary accounts of archaeological excavations in Ireland. Bray: Wordwell Ltd, 284-5, no. 1053.

Fishman, B., Forbes, H. and Lawn, B. 1977. University of Pennsylvania radiocarbon dates XIX. *Radiocarbon* 19 (2), 188-228.

FitzGerald, M. 2006. Archaeological discoveries on a new section of the N2 in Counties Meath and Dublin. In *New Routes to the Past- Archaeology and the National Roads Authority Monograph Series No. 3*, 29-42 and 130-131.

Fredengren, C. 2000. Iron Age Crannogs in Lough Gara. *Archaeology Ireland* 14 (2), 26-28. Fredengren, C. 2002. *Crannogs*. Wicklow: Wordwell.

Gahan, A. 1998. Castle Upton, Templepatrick. In Bennett, I. (ed.), Excavations 1997: summary accounts of archaeological excavations in Ireland. Bray: Wordwell Ltd, 3, no. 6.

Giacometti, A. 2007. Living in the landscape. Archaeology Ireland 20 (2), 36-39.

Gleeson, C. 2006. Williamstown. In Bennett, I. (ed.), Excavations 2003: summary accounts of archaeological excavations in Ireland. Bray: Wordwell Ltd, 516-7, no. 1944.

Gosling, P. 1989/90. Marshes Upper J060048 Early Christian settlement. In. Manning, C. and Hurl., D. Excavations Bulletin 1980-84: Summary Account of Archaeological Excavations in Ireland. *The Journal of Irish Archaeology* V, 65-80.

Gowen, M. 1997. Palaeoenviroment and archaeology- Excavations at Derryville Bog. *Archaeology Ireland* 11 (2), 27-29.

Gowen, M., Ó Néill, J. and Phillips, M. (eds.). 2005. The Lisheen Mine Archaeological Project 1997-8. Wicklow: Wordwell.

Grogan, E. 1994. 'Mooghaun Fort', Mooghaun South. In Bennett, I. (ed.), *Excavations 1993: summary accounts of archaeological excavations in Ireland*. Bray: Wordwell Ltd, no. 12.

Grogan, E. 1995. Excavations at Mooghaun South, 1993. Interim report. *Discovery Programme Reports* 5, 125-130.

Grogan, E. 1999. Excavations at Mooghaun South 1995. Interim Report. *Discovery Programme Reports* 5, 125-130.

Grogan, E., O'Sullivan, A., O'Carroll, and Hagen, I. 1999. Knocknalappa, Co. Clare: a reappraisal. *Discovery Programme Reports* 5, 111-123.

Hakansson, S. 1981. University of Lund radiocarbon dates XIV. Radiocarbon 23 (3), 384-403. Halpin, B. 2007a. Ballingayrour. In Grogan, E., Johnston, P. and O'Donnell, L. The Bronze Age Landscapes of the Pipeline to the West. Wicklow: Wordwell, 242-244, no. 1088a.

Halpin, B. 2007b. Ballymackeamore. In Grogan, E., Johnston, P. and O'Donnell, L. *The Bronze Age Landscapes of the Pipeline to the West*. Wicklow: Wordwell, 247-248, no. 1100.

Harper, A. 1970. Tully td. In Delaney, T.G. (ed.), *Excavations 1970*. Association of Young Irish Archaeologists/The Ulster Archaeological Society, Belfast, 2-3, no. III.

Hartwell, B. 1987. Golboly Lower. In Cotter, C. (ed.) 1986, Excavations 1986: summary accounts of archaeological excavations in Ireland. Irish Academic Publications, Dublin, 10, no. 4.

Hayden, A. 1994. Coarha More, Valentia Island. In Bennett, I. (ed.), Excavations 1993: summary accounts of archaeological excavations in Ireland. Bray: Wordwell Ltd, no.120.

Hedges, R.E.M., Housley, R.A., Ramsey, C.B & van Klinken, G.J. 1993. Radiocarbon dates from the Oxford AMS system: Archaeometry datelist 17. *Archaeometry* 35, 305-326.

Henry, M. 2000. Cloongownagh. In Bennett, I. (ed.), Excavations 1999: summary accounts of archaeological excavations in Ireland. Bray: Wordwell Ltd, 268, no.765.

Hull, G., Taylor, K., Anthony, S., Comber, M., Cramp, L., Ford, S. and Keys, L. 2006. Archaeological Sites on the Route of the N21 Castleisland to Abbeyfeale Road Improvement Scheme, Co. Kerry. *Journal of the Kerry Archaeological and Historical Society* 6, 5-59.

Hull, G. 2007. Cragbrien. In Grogan, E., Johnston, P. and O'Donnell, L. *The Bronze Age Landscapes of the Pipeline to the West.* Wicklow: Wordwell, 202-204, nos. 153, 154, 155 and 156. Hurl, D.P. and McSparron, C. 2004. Excavations at the Dorsey, Co. Armagh. *Ulster Journal of Archaeology* 63, 41-49.

Ivens, R.J.A., Simpson, D.D.A. & Brown, D. 1986. Excavations at Island MacHugh 1985: interim report. *Ulster Journal of Archaeology* 49, 99-102.

Ivens, R.J. 1987. The Early Christian monastic enclosure at Tullylish, Co. Down. *Ulster Journal of Archaeology* 50, 55-121.

Jones, M. 2007. Eating out: Prehistoric food preparation on the route of the Loughrea Bypass, Co. Galway. *Journal of the Galway Archaeological and Historical Society* 59, 149-157.

Keeley, V. 1988. 'Brehon's Chair, Taylorsgrange. In Bennett, I. (ed.), Excavations 1987: summary accounts of archaeological excavations in Ireland. Bray: Wordwell Ltd, 14-5, no.16.

Keeley, V. 1996. Ballydavis. In Bennett, I. (ed.), Excavations 1995: summary accounts of archaeological excavations in Ireland. Bray: Wordwell Ltd, 173-4, no. 173.

Keeley, V. 1999. Iron Age Discoveries at Ballydavis. In Lane, P.G. and Nolan, W. (eds.) Laois History and Society: Interdisciplinary Essays on the History of an Irish County. Dublin: Geography Publications, 25-34.

Kelly, E. 1974. (Aughinish Island) Sites 1 + 2. In Delaney, T.G. (ed.), *Excavations 1974:* summary reports of archaeological excavations in Ireland. Association of Young Irish Archaeologists/The Ulster Archaeological Society/The Group for the Study of Irish Historic Settlement, Belfast, 21, no. 25/26.

King, H.A. 1996. New Graveyard, Clonmacnoise. In Bennett, I. (ed.), *Excavations 1995:* summary accounts of archaeological excavations in Ireland. Bray: Wordwell Ltd, 76-77, no. 240. Lanting, J., Brindley, A., Buckley, V. and Condit, T. 1991. Preliminary Carbon 14 Dates

From The Doon of Drumsna. *Emania*, 9, 66.

Larsson, E. 2006. Ballycullen Site 3, Oldcourt. In Bennett, I. (ed.), *Excavations 2003: summary accounts of archaeological excavations in Ireland*. Bray: Wordwell Ltd, 175-6, no. 651.

Lennon, A.M. 2002. Cloongownagh. In Bennett, I. (ed.), Excavations 2000: summary accounts of archaeological excavations in Ireland. Bray: Wordwell Ltd, 290-291, no. 849.

Linanne, S.J. 2007. Tullyallen. In Bennett, I. (ed.), Excavations 2004: summary accounts of archaeological excavations in Ireland. Bray: Wordwell Ltd, 269-270, no. 1126.

Lynch, A. 1981. Man and Environment in South-West Ireland. *British Archaeological Reports* 85, 85, 99.

Lynch, R. 2000. 'The Brehon's Chair', Taylorsgrange. In Bennett, I. (ed.), Excavations 1998: summary accounts of archaeological excavations in Ireland. Bray: Wordwell Ltd, 69-70, no. 222.

Lynn, C.J. 1983. Two raths at Ballyhenry, County Antrim. *Ulster Journal of Archaeology* 46, 67-91.

Lynn, C.J. 1985. Excavations on a mound at Gransha, County Down, 1972 and 1982: An interim report. *Ulster Journal of Archaeology* 48, 81-90.

Lynn, C.J. 1986. Navan Fort. Emania 1, 11-19.

Lynn, C.J. 1989. An interpretation of 'The Dorsey'. Emania 6, 5-9.

Lynn, C.J. 1990. Dorsey. In Bennett, I. (ed.), Excavations 1989: summary accounts of archaeological excavations in Ireland. Bray: Wordwell Ltd, 12, no. 4.

Lynn, C.J. 1991-92. Excavations at the Dorsey, County Armagh, 1977. *Ulster Journal of Archaeology* 54 and 55, 61-77.

Lynn. C.J. 2000a. Navan Fort, Navan. In Bennett, I. (ed.), Excavations 1999: summary accounts of archaeological excavations in Ireland. Bray: Wordwell Ltd, 6, no. 21.

Lynn, C.J. 2000b. Navan Fort Site C Excavations, June 1999. Emania 18, 5-16.

Lynn, C.J. 2002a. Navan. In Bennett, I. (ed.), Excavations 2000: summary accounts of archaeological excavations in Ireland. Bray: Wordwell Ltd, 10-11, no. 29.

Lynn, C.J. 2002b. Navan Fort Site C Excavations, May 2000. Emania 19, 5-18.

Lynn, C. 2003. Navan. In Bennett, I. (ed.), Excavations 2001: summary accounts of archaeological excavations in Ireland. Bray: Wordwell Ltd, 6, no. 27.

Lynn, C.J. 2004. Navan. In Bennett, I. (ed.), Excavations 2002: summary accounts of archaeological excavations in Ireland. Bray: Wordwell Ltd, 11-12, no. 35.

Mallory, J.P. 1988a. 'Haughey's Fort', Tray. In Bennett, I. (ed.), Excavations 1987: summary accounts of archaeological excavations in Ireland. Bray: Wordwell Ltd, 10, no. 5.

Mallory, J.P. 1988b. Trial Excavations at Haughey's Fort. Emania 4, 5-20.

Mallory, J.P. and McCormick, F. 1988. Excavations at Ballymulholland, Magilligan Foreland, Co. Londonderry. *Ulster Journal of Archaeology* 51, 103-114.

Mallory, J.P. and Warner, R.B. 1988. The Date of Haughey's Fort. Emania 5, 36-40.

Mallory, J.P. 1989/90. Ballymulholland C659350 Iron Age settlement. In Excavations

Bulletin 1980-1984: Summary Account of Archaeological Excavations in Ireland. *The Journal of Irish Archaeology* V, 71, no. 63.

Mallory, J.P. 1991. Excavations at Haughey's Fort: 1989-1990. Emania 8, 10-26.

Mallory, J.P. 1991-92. A Neolithic settlement at Bay Farm II, Carnlough, Co. Antrim. *Ulster Journal of Archaeology* 54-55, 3-12.

Mallory, J.P. and McNeill, T.E. 1991. *The Archaeology of Ulster: From Colonization to Plantation*. Belfast: The Institute of Irish Studies, Queen's University of Belfast

Mallory, J.P. 1995a. Haughey's Fort and the Navan Complex in the Late Bronze Age. In: J. Waddell and Shee Twohig, E. (eds.) *Ireland in the Bronze Age.* Dublin: The stationary Office, 73-86.

Mallory, J.P 1995b. Haughey's Fort- Macha's Other Twin? Archaeology Ireland 9 (1), 28-30.

Mallory, J.P. 2000. Navan. Bennett, I. (ed.), Excavations 1998: summary accounts of archaeological excavations in Ireland. Bray: Wordwell Ltd, 3, no. 10.

Manning, C. 1986. Archaeological excavation of a succession of enclosures at Millockstown, Co. Louth. *Proceedings of the Royal Irish Academy* 86, 4-181.

Manning, C. 1989/90. Millockstown N977875 Iron Age/Early Christian Settlements. In Manning, C. and Hurl., D. Excavations Bulletin 1980-84. *The Journal of Irish Archaeology* V, 76, no. 141.

May, A. Mc. L. 1950. Two Neolithic Hearths, Gorcorbies, Co. Londonderry. *Ulster Journal of Archaeology*, 13, 27-39.

McAulay, I.R. & Watts, W.A. 1961. Dublin radiocarbon dates I. *Radiocarbon* 3, 26-38. McDonald, P. 2002. Excavations at Crossreagh West, County Londonderry. *Ulster Journal of Archaeology* 61, 1-7

McCarthy, A. 1987. 'Poul Gorm', Glengarriff. In Cotter, C. (ed.), Excavations 1986: summary accounts of archaeological excavations in Ireland. Irish Academic Publications, Dublin, 15, no. 17. McConway, C. 1996. Derryloughan. In Bennett, I. (ed.), Excavations 1995: summary accounts of archaeological excavations in Ireland. Bray: Wordwell Ltd, 83-4, no. 262.

McCormick, F., Gibbons, M., McCormac, F.G. & Moore, J. 1996. Bronze Age to Medieval shell middens near Ballyconneely, Co. Galway. *The Journal of Irish Archaeology* 7, 77-84.

McGowen, L. 2007. Killegland/Ballybin. In Bennett, I. (ed.), Excavations 2004: summary accounts of archaeological excavations in Ireland. Bray: Wordwell Ltd, 320, no. 1269.

McLoughlin, C. 2004. Kerlogue. In Bennett, I. (ed.), Excavations 2002: summary accounts of archaeological excavations in Ireland. Bray: Wordwell Ltd, 517-8, no. 1915.

McNeill, T. 1974. Dunsilly. In Delaney, T.G. (ed.), Excavations 1974: summary reports of archaeological excavations in Ireland. Association of Young Irish Archaeologists/The Ulster Archaeological Society/The Group for the Study of Irish Historic Settlement, Belfast, 8-9, no. 4.

McNeill, T. 1975-76. Dunsilly. In Delaney, T.G. (ed.), Excavations 1975-76: summary reports of archaeological excavations in Ireland. Association of Young Irish Archaeologists/The Ulster Archaeological Society/The Group for the Study of Irish Historic Settlement, Belfast, 6-7-9, no. 5.

McNeill, T.E. 1991-2. Excavations at Dunsilly, Co. Antrim. *Ulster Journal of Archaeology* 54-55, 78-112.

McQuade, M. 2005. Archaeological Excavation of a Multi-Period Prehistoric Settlement at Waterunder, Mell, Co. Louth. *The County Louth Archaeological and Historical Journal* XXVI (1), 31-66.

Meulengracht, A., McGovern, P. & Lawn, B. 1981. University of Pennsylvania radiocarbon dates XXI. Radiocarbon 23 (2), 227-240.

Moloney, A. and Jennings, D. 1993. Annaghcorrib. In Bennett, I. (ed.), Excavations 1992: summary accounts of archaeological excavations in Ireland. Bray: Wordwell Ltd, 27-8, no. 83.

Moore, C. and O'Dowd, J. 2007. Mind-Boggling Wetland Discoveries. *Archaeology Ireland* 21 (1), 34-35.

Moore, M. 1989. The 'Moat' at Castletown Kilberry, Co. Meath. *Ríocht na Midhe* 8 (2), 21-29. Mossop, M. 2004a. Marshes Upper, Dundalk. In Bennett, I. (ed.), *Excavations 2002: summary accounts of archaeological excavations in Ireland*. Bray: Wordwell Ltd, 375-378, no. 1335.

Mossop, M. 2004b. Area 8, Marshes Upper, Dundalk. In Bennett, I. (ed.), Excavations 2002: summary accounts of archaeological excavations in Ireland. Bray: Wordwell Ltd, 378, no. 1338.

Mossop, M. 2004c. Area 16, Marshes Upper, Dundalk. In Bennett, I. (ed.), *Excavations 2002: summary accounts of archaeological excavations in Ireland*. Bray: Wordwell Ltd, 379-380, no. 1341.

Mossop, M. 2004d. Area 17, Marshes Upper, Dundalk. In Bennett, I. (ed.), *Excavations 2002: summary accounts of archaeological excavations in Ireland*. Bray: Wordwell Ltd, 380, no. 1342. Mount, C. 1994. From Knoxspark to Tír na nÓg. *Archaeology Ireland* 8, 22-23.

- Mount, C. 1995. Knoxspark. In Bennett, I. (ed.), Excavations 1994: summary accounts of archaeological excavations in Ireland. Bray: Wordwell Ltd, 78, no. 206.
- Mullins, C. 2000. Taghmon. In Bennett, I. (ed.), Excavations 1999: summary accounts of archaeological excavations in Ireland. Bray: Wordwell Ltd, 304-5, no. 888.
- Mullins, C. 2002. Taghmon. In Bennett, I. (ed.), Excavations 2000: summary accounts of archaeological excavations in Ireland. Bray: Wordwell Ltd, 358, no. 1069.
- Murphy, D. 2000a. Drumbo. In Bennett, I. (ed.), Excavations 1998: summary accounts of archaeological excavations in Ireland. Bray: Wordwell Ltd, 4, no. 16.
- Murphy, D. 2000b. Drumcalpin. Bennett, I. (ed.), Excavations 1998: summary accounts of archaeological excavations in Ireland. Bray: Wordwell Ltd, 4-5, no. 18.
- Murphy, D. 2003a. Clonmoney West. In Bennett, I. (ed.), Excavations 2001: summary accounts of archaeological excavations in Ireland. Bray: Wordwell Ltd, 13-14, no. 55.
- Murphy, D. 2003b. K-E-K M4 Motorway, Contract 1, Kinnegad 2. Unpublished report for Archaeological Consultancy Services Ltd.
- Murphy, D. 2003c. Killulla. In Bennett, I. (ed.), Excavations 2001: summary accounts of archaeological excavations in Ireland. Bray: Wordwell Ltd, 17-18, no. 71.
- Murphy, D. 2003d. Killulla. In Bennett, I. (ed.), Excavations 2001: summary accounts of archaeological excavations in Ireland. Bray: Wordwell Ltd, 18, no. 72.
- Murphy, D. 2003e. Smithstown. In Bennett, I. (ed.), Excavations 2001: summary accounts of archaeological excavations in Ireland. Bray: Wordwell Ltd, 25, no. 100.
- Murphy, D. 2003f. Smithstown. In Bennett, I. (ed.), Excavations 2001: summary accounts of archaeological excavations in Ireland. Bray: Wordwell Ltd, 25, no. 101.
- Murphy, D. and Clarke, L. 2003. Site 17, Lagavooreen. In Bennett, I. (ed.), Excavations 2001: summary accounts of archaeological excavations in Ireland. Bray: Wordwell Ltd, 309-11, no. 1006.
- Murphy, D. 2004a. Hardwood 3. In Bennett, I. (ed.), Excavations 2002: summary accounts of archaeological excavations in Ireland. Bray: Wordwell Ltd, 413-414, no. 1466.
- Murphy, D. 2004b. K-E-K M4 Motorway, Contract 1, Rossan 6. Unpublished report for Archaeological Consultancy Services Ltd.
- Murphy, D. 2004c. M4 Kinnegad-Enfield-Kilcock Motorway, Contract 1, Hardwood 2. Unpublished report for Archaeological Consultancy Services Ltd.
- Murphy, D. 2004d M4 Kinnegad-Enfield-Kilcock Motorway Scheme, Contract 1. Hardwood 3. Unpublished report for Archaeological Consultancy Services Ltd.
- Murphy, D. 2006. Lisnagar Demesne 3. In Bennett, I. (ed.), Excavations 2003: summary accounts of archaeological excavations in Ireland. Bray: Wordwell Ltd, 65, no. 289.
- Murray, C. 2000. Killoran 16. In Bennett, I. (ed.), Excavations 1998: summary accounts of archaeological excavations in Ireland. Bray: Wordwell Ltd, 199-200, no. 614.
- Murray, C. 2005a. Killoran 16. In Gowen, M., Ó Néill, J. and Phillips, M. (eds.). *The Lisheen Mine Archaeological Project 1997-8*. Wicklow: Wordwell, 296-298.
- Murray, C. 2005b. Derryfadda 13. In Gowen, M., Ó Néill, J. and Phillips, M. (eds.). *The Lisheen Mine Archaeological Project 1997-8*. Wicklow: Wordwell, 229-231.
- Murray, C. 2005c. Derryfadda 210. In Gowen, M., Ó Néill, J. and Phillips, M. (eds.). *The Lisheen Mine Archaeological Project 1997-8*. Wicklow: Wordwell, 240.
- Murray, C. 2005d. Derryfadda 209. In Gowen, M., Ó Néill, J. and Phillips, M. (eds.). *The Lisheen Mine Archaeological Project 1997-8*. Wicklow: Wordwell, 238-239.
- Murray, C. 2005e. Derryfadda 208. In Gowen, M., Ó Néill, J. and Phillips, M. (eds.). *The Lisheen Mine Archaeological Project 1997-8*. Wicklow: Wordwell, 238.
- Murray, C. 2005f. Derryfadda 201. In Gowen, M., Ó Néill, J. and Phillips, M. (eds.). *The Lisheen Mine Archaeological Project 1997-8*. Wicklow: Wordwell, 235.
- Murray, C. and Ó Néill, J. 2005a. Derryfadda 6. In Gowen, M., Ó Néill, J. and Phillips, M. (eds.). *The Lisheen Mine Archaeological Project 1997-8*. Wicklow: Wordwell, 227-228.
- Murray, C. and Ó Néill, J. 2005b. Derryfadda 9. In Gowen, M., Ó Néill, J. and Phillips, M. (eds.). *The Lisheen Mine Archaeological Project 1997-8*. Wicklow: Wordwell, 228-229.

Murray, C. and Ó Néill, J. 2005c. Derryfadda 215. In Gowen, M., Ó Néill, J. and Phillips, M. (eds.). *The Lisheen Mine Archaeological Project 1997-8*. Wicklow: Wordwell, 242-243.

Murray, C. and Ó Néill, J. 2005d. Derryfadda 214. In Gowen, M., Ó Néill, J. and Phillips, M. (eds.). *The Lisheen Mine Archaeological Project 1997-8*. Wicklow: Wordwell, 242.

Murray, C. and Ó Néill, J. 2005e. Derryfadda 206. In Gowen, M., Ó Néill, J. and Phillips, M. (eds.). *The Lisheen Mine Archaeological Project 1997-8*. Wicklow: Wordwell, 237.

Murray, C. and Ó Néill, J. 2005f. Derryfadda 203. In Gowen, M., Ó Néill, J. and Phillips, M. (eds.). *The Lisheen Mine Archaeological Project 1997-8*. Wicklow: Wordwell, 235-236.

Newman, C. 1991. 'Raffin Fort', Raffin. In Bennett, I. (ed.), Excavations 1990: summary accounts of archaeological excavations in Ireland. Bray: Wordwell Ltd, 48, no. 94.

Newman, C. 1992. 'Raffin Fort', Raffin. In Bennett, I. (ed.), Excavations 1991: summary accounts of archaeological excavations in Ireland. Bray: Wordwell Ltd, 39, no. 107.

Newman, C. 1993a. Sleeping in Elysium. Archaeology Ireland 7 (3), 20-23.

Newman, C. 1993b. The show's not over until the Fat Lady sings. *Archaeology Ireland* 7 (4), 8-9.

Newman, C. 1993c. 'Raffin Fort'. In Bennett, I. (ed.), Excavations 1992: summary accounts of archaeological excavations in Ireland. Bray: Wordwell Ltd, 52, no. 153.

Newman, C. 1994. 'Raffin Fort', Raffin. In Bennett, I. (ed.), Excavations 1993: summary accounts of archaeological excavations in Ireland. Bray: Wordwell Ltd, no. 183.

Newman, C. 1997. *Tara: An Archaeological Survey. Dublin*, Royal Irish Academy/Discovery Programme.

Ní Lionáin, C. 2007. Life, Death and Food Production in Bronze Age Ireland: recent excavations at Stamullin, Co. Meath. *Archaeology Ireland* 20 (2) 18-21.

Nolan, J. 2006. Excavation of a children's burial ground at Tonybaun, Ballina, County Mayo. In New Routes to the Past- Archaeology and the National Roads Authority Monograph Series No. 3, 89-101 and 134-135.

Noonan, D. 2003a. Muckridge 1. In Bennett, I. (ed.), Excavations 2001: summary accounts of archaeological excavations in Ireland. Bray: Wordwell Ltd, 53, no. 225.

Noonan, D. 2003b. N-25 Youghal Bypass. In Bennett, I. (ed.), Excavations 2001: summary accounts of archaeological excavations in Ireland. Bray: Wordwell Ltd, 55-56, no. 238.

O'Brien, W. 1992. Boulder-burials: a Later Bronze Age megalith tradition in south-west Ireland. *Journal of the Cork Historical and Archaeological Society* 97, 11-35.

O'Brien, W. 2000a. Lissyviggeen. In Bennett, I. (ed.), Excavations 1998: summary accounts of archaeological excavations in Ireland. Bray: Wordwell Ltd, 94-95, no. 282.

O'Brien, R. 2000b. Tullahedy. In Bennett, I. (ed.), Excavations 1999: summary accounts of archaeological excavations in Ireland. Bray: Wordwell Ltd, 290, no. 839.

O'Brien, W. 2004. Barrees. In Bennett, I. (ed.), Excavations 2002: summary accounts of archaeological excavations in Ireland. Bray: Wordwell Ltd, 61, no. 238.

O'Brien, R. and Russell, I. 2005. The Hiberno-Scandinavian site of Woodstown 6, County Waterford. In Recent Archaeological Discoveries on National Road Schemes 2004-Archaeology and the National Roads Authority Monograph Series No. 2, 111-124 and 152-153.

O'Callaghan, N. 2007. Camp. In Bennett, I. (ed.), Excavations 1997: summary accounts of archaeological excavations in Ireland. Bray: Wordwell Ltd, 177-178, no. 732.

O'Carroll, E. 1998. Drumcullaun. In Bennett, I. (ed.), Excavations 1997: summary accounts of archaeological excavations in Ireland. Bray: Wordwell Ltd, 6, no. 20.

O'Carroll, E. 2000. Tumbeagh Bog, Tumbeagh. Bennett, I. (ed.), Excavations 1999: summary accounts of archaeological excavations in Ireland. Bray: Wordwell Ltd, 264, no. 755.

O'Connell, A. 2007a. Iron Age enclosure at Lismullen, Co. Meath. *Archaeology Ireland* 21 (2), 10-13.

O'Connell, A. 2007b. The Elusive Iron Age. Seanda 2, 52-56.

O'Connor, D.J. 2007. Harlockstown. In Bennett, I. (ed.), Excavations 2004: summary accounts of archaeological excavations in Ireland. Bray: Wordwell Ltd, 316, no. 1249.

- O'Donovan, E. 2007. Shannakea Beg. In Grogan, E., Johnston, P. and O'Donnell, L. *The Bronze Age Landscapes of the Pipeline to the West.* Wicklow: Wordwell, 216, no. 201.
- Ó Drisceoil, C. forthcoming. Carrickmines Great, County Dublin and the problem of Irish Iron Age settlement.
- Ó Faoláin, S. 2004. Meadowlands Hotel, Cloonalour, Tralee. In Bennett, I. (ed.), Excavations 2002: summary accounts of archaeological excavations in Ireland. Bray: Wordwell Ltd, 224-5, no. 840.
- O'Hara, R. 2003. Kinnegad-Enfield-Kilcock Bypass, Contract 2, Moyvalley 1. Unpublished excavation report for ACS Ltd.
- O'Hara, R. 2004a. Johnstown 3. In Bennett, I. (ed.), Excavations 2002: summary accounts of archaeological excavations in Ireland. Bray: Wordwell Ltd, 416-7, no. 1472.
- O'Hara, R. 2004b. Moyvalley 1. In Bennett, I. (ed.), Excavations 2002: summary accounts of archaeological excavations in Ireland. Bray: Wordwell Ltd, 260, no. 961.
- O'Hara, R. 2005. Kinnegad-Enfield-Kilcock Bypass, Contract 2, Johnstown 3, Co. Kildare. Unpublished excavation report for ACS Ltd.
- O'Kelly, M.J. 1954. Excavations and Experiments in Ancient Irish Cooking-Places. *Journal of the Royal Society of Antiquaries of Ireland* 84, 105-146.
- O'Kelly, M.J. 1982. Newgrange. London: Thames and Hudson.
- Ó Maoldúin, R. 2006. Ballydavis. In Bennett, I. (ed.), Excavations 2003: summary accounts of archaeological excavations in Ireland. Bray: Wordwell Ltd, 285, no. 1054.
- Ó Néill, J. 1998. DER241, 243, 314 and 316, Derryville Bog, Killoran. In Bennett, I. (ed.), Excavations 1997: summary accounts of archaeological excavations in Ireland. Bray: Wordwell Ltd, 164, no. 501.
- Ó Néill, J. 2005. Killoran 314. In Gowen, M., Ó Néill, J. and Phillips, M. (eds.). *The Lisheen Mine Archaeological Project 1997-8*. Wicklow: Wordwell, 280-281.
- O'Sullivan, A. 1995. Marshlanders. Archaeology Ireland 9 (2), 8-11.
- O'Sullivan, A. and Sheehan, J. 1996 *The Iveragh Peninsula- An Archaeological Survey of South Kerry*. Cork: Cork University Press.
- O'Sullivan, A., Kelly, P. and Sands, R. 2007a. Coolure Demesne. In Bennett, I. (ed.), *Excavations 2004: summary accounts of archaeological excavations in Ireland.* Bray: Wordwell Ltd, 439, no. 1750.
- O'Sullivan, A., Sands, R., and Kelly, E.P. 2007b. *Coolure Demesne Crannog, Lough Derravaragh*. Wicklow: Wordwell.
- O'Sullivan, J. 2007. The quiet landscape: archaeological discoveries on a road schemes in east Galway. In New Routes to the Past- Archaeology and the National Roads Authority Monograph Series No. 3, 81-100 and 155-157.
- Olson, E.A. & Broecker, W.S. 1961. Lamont natural radiocarbon measurements VII. Radiocarbon 3, 141-175.
- Olsson, I. and Kilicci, S. 1964. Uppsala natural radiocarbon measurements IV. Radiocarbon 6, 291-307.
- Opie, H. 1996. 'Fort William', Carrowgobbadagh. In Bennett, I. (ed.), Excavations 1995: summary accounts of archaeological excavations in Ireland. Bray: Wordwell Ltd, 78, no. 247.
- Owens, M. 1970. Scrabo td. In Delaney, T.G. (ed.), Excavations 1970. Association of Young Irish Archaeologists/ The Ulster Archaeological Society, Belfast, 9, no. XVI.
- Owens, M. 1971. Scrabo. In Delaney, T.G. (ed.), Excavations 1971: summary reports of archaeological excavations in Ireland. Association of Young Irish Archaeologists/The Ulster Archaeological Society/The Group for the Study of Irish Historic Settlement, Belfast, 11, no. 14.
- Pearson, G.W. and Pilcher, J.R. 1975. Belfast Radiocarbon dates VIII. Radiocarbon 17 (2), 226-238.
- Pearson, G.W. 1979. Belfast radiocarbon dates IX. Radiocarbon 21 (2), 274-290.
- Protsch, R. and Weninger, B. 1984. Frankfurt Radiocarbon dates I. Radiocarbon 26 (2), 185-195.

- Quinn, B. 2006. Area 3, Magheracar. In Bennett, I. (ed.), Excavations 2003: summary accounts of archaeological excavations in Ireland. Bray: Wordwell Ltd, 94, no. 420.
- Raftery, B. 1970. Rathgall (td. Rath East). In Delaney, T.G. (ed.), *Excavations 1970*. Association of Young Irish Archaeologists/The Ulster Archaeological Society, Belfast, 21-23, no. XXXV.
- Raftery, B. 1971. Rathgall (td. Rath East). In Delaney, T.G. (ed.), Excavations 1971: summary reports of archaeological excavations in Ireland. Association of Young Irish Archaeologists/The Ulster Archaeological Society/The Group for the Study of Irish Historic Settlement, Belfast, 26-28, no. 36.
- Raftery, B. 1973. Rathgall (td. Rath East). In Delaney, T.G. (ed.), Excavations 1973: summary reports of archaeological excavations in Ireland. Association of Young Irish Archaeologists/The Ulster Archaeological Society/The Group for the Study of Irish Historic Settlement, Belfast, 28-29, no. 40.
- Raftery, B. 1976. Rathgall and the Irish hillfort problem. In Harding, D.W. Hillforts: Later Prehistoric Earthworks in Britain and Ireland London: Academic Press, 339-357.
- Raftery, B. 1983. *A catalogue of Irish Iron Age antiquities*. Veröffentlichungen des vorgeschichtlichen Seminars Marburg 1, Marburg.
- Raftery, B. 1987/8. Rath East (Rathgall). In Excavations bulletin 1977-1979: Summary Account of Archaeological Excavations in Ireland, *The Journal of Irish Archaeology* IV, 79, no. 77.
- Raftery, B. 1986. Corlea/Cloonbreany. In Cotter, C. (ed.), Excavations 1985: summary accounts of archaeological excavations in Ireland. Dublin: Irish Academic Publications, 28, no. 37.
- Raftery, B. 1987a. Ancient Trackways in Corlea Bog, Co. Longford. *Archaeology Ireland* 1 (2), 60-64.
- Raftery, B. 1987b. 'Corlea Bog', Corlea, Cloonbreany. In Cotter, C. (ed.), *Excavations 1986:* summary accounts of archaeological excavations in Ireland. Dublin: Irish Academic Publications, 29-30, no. 62.
- Raftery, B. 1987/88. Rath East (Rathgall) S902731 Hillfort. In Excavations Bulletin 1977-1979: Summary Account of Archaeological Excavations in Ireland. *The Journal of Irish Archaeology* IV, 79.
- Raftery, B. 1989. Derryoghil, Corlea, Cloonbony. In Bennett, I. (ed.), Excavations 1989: summary accounts of archaeological excavations in Ireland. Bray: Wordwell Ltd, 27, no. 44.
- Raftery, B. 1990. Trackways Through Time. Dublin: Headline Publishing.
- Raftery, B. 1996. Trackway Excavations in the Mountdillon Bogs, Co. Longford 1985-1991. Irish Archaeological Wetland Unit Transactions: Volume 3. Dublin: Crannog Publication Raftery, B. 1995. The Conundrum of the Irish Iron Age Pottery. In Raftery, B. Sites and Sights of the Iron Age-Essays on Fieldwork and Museum Research presented to Ian Mathieson Stead. Oxford: Oxford Books, 149-156.
- Read, C. 2003. Magheracar. In Bennett, I. (ed.), Excavations 2001: summary accounts of archaeological excavations in Ireland. Bray: Wordwell Ltd, 68-69, no. 291.
- Reid, M. 1998. Ballyogan and Stepaside. Bennett, I. (ed.), Excavations 1997: summary accounts of archaeological excavations in Ireland. Bray: Wordwell Ltd, 24, no. 80.
- Reid, M. 2000. Ninch/Laytown. In Bennett, I. (ed.), Excavations 1999: summary accounts of archaeological excavations in Ireland. Bray: Wordwell Ltd, 242, no. 705.
- Roche, H. 1998. Rath na Ríogh (Tara), Castleboy. In Bennett, I. (ed.), *Excavations 1997: summary accounts of archaeological excavations in Ireland*. Bray: Wordwell Ltd, 139, no. 419.
- Roche, H. 1999. Late Iron Age Activity at Tara, Co. Meath. Ríocht na Midhe X, 18-30.
- Roche, H. 2002. Excavations at Rath na Ríg, Tara, Co. Meath, 1997. *Discovery Programme Reports* 6, 19-82.
- Roycroft, N. 2006. Iron Age Patterns: Silent Sites. Seanda 1, 9.
- Russell, I.R., Mossop, M. and Corcoran, E. 2002. Claristown 2: a cemetery and later cairn; excavations for the Drogheda Bypass M1 Motorway. *Ríocht na Midhe* XIII, 23-31.

- Russell, I. 2003a. Kilsharvan 16, Kilsharvan. In Bennett, I. (ed.), Excavations 2001: summary accounts of archaeological excavations in Ireland. Bray: Wordwell Ltd, 18, no. 101.
- Russell, I. 2003b. Claristown 2, Claristown. In Bennett, I. (ed.), Excavations 2001: summary accounts of archaeological excavations in Ireland. Bray: Wordwell Ltd, 288-9, no. 947.
- Russell, I. 2003c. Claristown 3, Claristown. In Bennett, I. (ed.), Excavations 2001: summary accounts of archaeological excavations in Ireland. Bray: Wordwell Ltd, 289, no. 948.
- Russell, I. 2003d. Claristown 4, Claristown. In Bennett, I. (ed.), Excavations 2001: summary accounts of archaeological excavations in Ireland. Bray: Wordwell Ltd, 289, no. 949.
- Russell, I. 2003e. Kilsharvan 4, Kilsharvan. In Bennett, I. (ed.), Excavations 2001: summary accounts of archaeological excavations in Ireland. Bray: Wordwell Ltd, 305, no. 989.
- Russell, I. 2003f. Kilsharvan 5, Kilsharvan. In Bennett, I. (ed.), Excavations 2001: summary accounts of archaeological excavations in Ireland. Bray: Wordwell Ltd, 305, no. 990.
- Russell, I. 2003g. Kilsharvan 16, Kilsharvan. In Bennett, I. (ed.), Excavations 2001: summary accounts of archaeological excavations in Ireland. Bray: Wordwell Ltd, 308, no. 1001.
- Russell, I. 2003h. Shallon 1. In Bennett, I. (ed.), Excavations 2001: summary accounts of archaeological excavations in Ireland. Bray: Wordwell Ltd, 334, no. 1052.
- Ryan, M. 1976. Fulacht Fiadh at Rath More. *Journal of the Kerry Archaeological and Historical Society* 9, 11-15.
- Rynne, E. 1962-65. Toghers in Littleton Bog Co. Tipperary. North Muster Antiquarian Journal IX, 138-144
- Schweitzer, H. 2007. Rath. In Bennett, I. (ed.), Excavations 2004: summary accounts of archaeological excavations in Ireland. Bray, Wordwell Ltd, 336, no. 1319.
- Sheridan, A. 2001. Donegore Hill and other Irish Neolithic enclosures: a view from outside. In Darvill, T. & Thomas, J. (eds.) *Neolithic Enclosures in Atlantic Northwest Europe*. Oxford, Oxbow Books, 171-189.
- Smith, A.G., Pearson, G.W. & Pilcher, J.R. 1970. Belfast radiocarbon dates I. Radiocarbon 12 (1), 285-290.
- Smith, A.G., Pearson, G.W. & Pilcher, J.R. 1971a. Belfast radiocarbon dates III. Radiocarbon 13 (1), 103-125.
- Smith, A.G., Pearson, G.W. & Pilcher, J.R. 1971b. Belfast radiocarbon dates IV. Radiocarbon 13 (2), 450-467.
- Smith, A.G., Pearson, G.W. & Pilcher, J.R. 1973. Belfast radiocarbon dates V. Radiocarbon 15 (1), 212-228.
- Smith, A.G., Pearson, G.W. & Pilcher, J.R. 1974. Belfast radiocarbon dates VI. Radiocarbon 16 (2), 269-276.
- Smith, A.G., Pilcher, J.R. & Pearson, G.W. 1971. New radiocarbon dates from Ireland. *Antiquity* 45, 97-102.
- Sneedon, D. 2005. Prehistoric Activity at Ballynacraig, Newry, County Down. *Ulster Journal of Archaeology* 64, 1-11.
- Stafford, E. 2003. Site 17 Lagavooreen. In Bennett, I. (ed.), Excavations 2001: summary accounts of archaeological excavations in Ireland. Bray: Wordwell Ltd, 309, no. 1005.
- Stevens, P. 1998a. DER306 (Including DER300), Killoran. In Bennett, I. (ed.), Excavations 1997: summary accounts of archaeological excavations in Ireland. Bray: Wordwell Ltd, 167, no. 510.
- Stevens, P. 1998b. DER69, Killoran. In Bennett, I. (ed.), Excavations 1997: summary accounts of archaeological excavations in Ireland. Bray: Wordwell Ltd, 167, no. 509.
- Stevens, P. 1998c. DER246, Killoran. In Bennett, I. (ed.), Excavations 1997: summary accounts of archaeological excavations in Ireland. Bray: Wordwell Ltd, 167-8, no. 511.
- Stevens, P. 1998d. DER226, Killoran. In Bennett, I. (ed.), Excavations 1997: summary accounts of archaeological excavations in Ireland. Bray: Wordwell Ltd, 168, no. 512.
- Stevens, P. 1998e. DER301, Killoran. In Bennett, I. (ed.), Excavations 1997: summary accounts of archaeological excavations in Ireland. Bray: Wordwell Ltd, 168, no. 513.

Stevens, P. 1998f. DER248, Killoran. In Bennett, I. (ed.), Excavations 1997: summary accounts of archaeological excavations in Ireland. Bray: Wordwell Ltd, 168, no. 514.

Stevens, P. 2000. Castleinch: 1. In Bennett, I. (ed.), Excavations 1999: summary accounts of archaeological excavations in Ireland. Bray: Wordwell Ltd, 139, no. 431.

Stevens, P. 2005a. New Evidence for the Bronze and Iron Age in the County Kilkenny: 1999 Gas Pipeline Excavations. *Old Kilkenny Review* 57, 7-31.

Stevens, P. 2005b. Killoran 306. In Gowen, M., Ó Néill, J. and Phillips, M. (eds.). *The Lisheen Mine Archaeological Project 1997-8*. Wicklow: Wordwell, 278-279.

Stevens, P. 2005c. Killoran 69. In Gowen, M., Ó Néill, J. and Phillips, M. (eds.). *The Lisheen Mine Archaeological Project 1997-8*. Wicklow: Wordwell, 256-257.

Stevens, P. 2005d. Killoran 226. In Gowen, M., Ó Néill, J. and Phillips, M. (eds.). *The Lisheen Mine Archaeological Project 1997-8*. Wicklow: Wordwell, 259-260.

Stevens, P. 2005e. Killoran 248. In Gowen, M., Ó Néill, J. and Phillips, M. (eds.). *The Lisheen Mine Archaeological Project 1997-8*. Wicklow: Wordwell, 271-272.

Stevens, P. 2005f. Killoran 301. In Gowen, M., Ó Néill, J. and Phillips, M. (eds.). *The Lisheen Mine Archaeological Project 1997-8*. Wicklow: Wordwell, 275-276.

Stevens, P. 2005g. Killoran 26. In Gowen, M., Ó Néill, J. and Phillips, M. (eds.). *The Lisheen Mine Archaeological Project 1997-8*. Wicklow: Wordwell, 304-305.

Stevens, P. 2007. Soldiers' Hill, Wattstown. In Bennett, I. (ed.), Excavations 2004: summary accounts of archaeological excavations in Ireland. Bray: Wordwell Ltd, 78, no. 375.

Stevens, P. and Cross May, S. 2005. Killoran 75. In Gowen, M., Ó Néill, J. and Phillips, M. (eds.). *The Lisheen Mine Archaeological Project 1997-8*. Wicklow: Wordwell, 257-259.

Stuckenrath, R. and Mielke, J.E. 1973. Smithsonian Institution radiocarbon measurements VIII. *Radiocarbon* 15 (2), 388-424.

Taylor, K. 2004. Inchagreenoge (BGE 3/45/1). In Bennett, I. (ed.), Excavations 2002: summary accounts of archaeological excavations in Ireland. Bray: Wordwell Ltd, 322-324, no. 1179.

Taylor, K. 2007a. Ballincurra. In Grogan, E., Johnston, P. and O'Donnell, L. *The Bronze Age Landscapes of the Pipeline to the West.* Wicklow: Wordwell, 237-238, no. 1080.

Taylor, K. 2007b. Knockuregare. In Grogan, E., Johnston, P. and O'Donnell, L. *The Bronze Age Landscapes of the Pipeline to the West.* Wicklow: Wordwell, 293-237, no. 1206.

Tobin, R. 2003. Houses, enclosures and kilns- excavations at Corbally, Co. Kildare. *Archaeology Ireland* 17 (3), 32-37.

van Geel, B., Buurman, J., & Waterbolk, H. T. (1996). Archaeological and palaeoecological indications of an abrupt climate change in The Netherlands, and evidence for climatological teleconnections around 2650 BP. *Journal of Quaternary Science* 11, 451-460.

Waddell, J. 1987/8. Excavation at 'Dathi's Mound', Rathcroghan, Co. Roscommon. *The Journal of Irish Archaeology* IV, 23-36.

Waddell, J. 1998a. The Knockans (Teltown), Oristown. In Bennett, I. (ed.), Excavations 1997: summary accounts of archaeological excavations in Ireland. Bray: Wordwell Ltd, 143, no. 430.

Waddell, J. 1998b. The Prehistoric Archaeology of Ireland. Wicklow: Wordwell.

Waddell, J. 2000. The Knockans, Teltown, Oristown. Bennett, I. (ed.), *Excavations 1998: summary accounts of archaeological excavations in Ireland*. Bray: Wordwell Ltd, 165, no. 519.

Wailes, B. 1970. Dún Ailinne (Knockaulin td.). In Delaney, T.G. (ed.), *Excavations 1970*. Association of Young Irish Archaeologists/The Ulster Archaeological Society, Belfast, 11-12, no. XX.

Wailes, B. 1971. Dún Ailinne (td. Knockaulin). In Delaney, T.G. (ed.), *Excavations 1971: summary reports of archaeological excavations in Ireland.* Association of Young Irish Archaeologists/The Ulster Archaeological Society/The Group for the Study of Irish Historic Settlement, Belfast, 14-15, no. 19.

Wailes, B. 1972. Dún Ailinne (Knockaulin td.). In Delaney, T.G. (ed.), Excavations 1972: summary reports of archaeological excavations in Ireland. Association of Young Irish

Archaeologists/The Ulster Archaeological Society/The Group for the Study of Irish Historic Settlement, Belfast, 16-17, no. 19.

Wailes, B. 1974. Dún Ailinne (td. Knockaulin). In Delaney, T.G. (ed.), *Excavations 1974: summary reports of archaeological excavations in Ireland.* Association of Young Irish Archaeologists/The Ulster Archaeological Society/The Group for the Study of Irish Historic Settlement, Belfast, 17, no. 19.

Wailes, B. 1990. Dun Ailinne: A Summary Excavation Report. Emania 7, 10-21.

Wailes, B. 2007. Dún Ailinne. Philadelphia: University of Pennsylvania Museum of Archaeology and Anthropology.

Walsh, A. 1987. Excavating the Black Pig's Dyke. Emania 3, 5-11.

Walsh, F. 2006. Neolithic Monanny, County Monaghan. In New Routes to the Past-Archaeology and the National Roads Authority Monograph Series No. 3, 7-17 and 129-130.

Walsh, G. 1993. 'Lislackagh', Lislackagh. In Bennett, I. (ed.), Excavations 1992: summary accounts of archaeological excavations in Ireland. Bray: Wordwell Ltd, 48, no. 146.

Walsh, G. 1995. Iron Age Settlement in Co. Mayo. Archaeology Ireland 9 (2), 7-8.

Ward, K. and Becker, K. 2007. Archaeological Monitoring and Excavation Report, Newtown Little, Stepaside, Co. Dublin. Unpublished report for Margaret Gowen and Co. Ltd.

Warner, R.B. 1972. Clogher Demesne. In Delaney, T.G. (ed.), Excavations 1972: summary reports of archaeological excavations in Ireland. Association of Young Irish Archaeologists/ The Ulster Archaeological Society/The Group for the Study of Irish Historic Settlement, Belfast, 27-8, no. 31.

Warner, R.B. 1973. Clogher Demesne. In Delaney, T.G. (ed.), Excavations 1973: summary reports of archaeological excavations in Ireland. Association of Young Irish Archaeologists/ The Ulster Archaeological Society/The Group for the Study of Irish Historic Settlement, Belfast, 5-12, no. 33.

Warner, R. and Brannon, N.F. 1985. The Mount Sandel area in Later Prehistoric and Historic Times. In. Woodman, P.C. Excavations at Mount Sandel 1973-77. Northern Ireland Archaeological Monograph: No. 2, 193-198.

Warner, R.B., Mallory, J.P. and Ballie, M.G.L. 1990. Irish Early Iron Age Sites: a Provisional Map of Absolute Dated Sites. *Emania* 7, 46-50.

Waterman, D.M. 1965. The Court Cairn at Annaghmare, Co. Armagh. *Ulster Journal of Archaeology* 28, 3-46.

Waterman, D.M. 1970. Navan Fort (Navan td.). In Delaney, T.G. (ed.), *Excavations 1970*. Association of Young Irish Archaeologists/The Ulster Archaeological Society, Belfast, 3, no. V.

Waterman, D.M. 1997. Excavations at Navan Fort 1961-71. Belfast: The Stationary Office. Weir, D. and Conway, C. 1988. Haughey's Fort: A Preliminary Palaeobotanical Analysis. Emania 4, 28-31.

Whitaker, J. 2006. Cloncreen Bog, Ballykilleen. In Bennett, I. (ed.), Excavations 2003: summary accounts of archaeological excavations in Ireland. Bray: Wordwell Ltd, 410-11, no. 1516.

Whitaker, J. 2007. Lullymore East Bog, Lullybeg/Lullymore East. In Bennett, I. (ed.), Excavations 2004: summary accounts of archaeological excavations in Ireland. Bray: Wordwell Ltd, 203, no. 850.

Wilkins, B. 2007. Time and tide: Five millennia of environmental change and human activity on the banks of the Suir. In *New Routes to the Past- Archaeology and the National Roads Authority Monograph Series 4*, 61-71.

Williams, B. 1978. Excavations at Lough Eskragh, County Tyrone. *Ulster Journal of Archaeology* 41, 37-48.

Williams, B.B. 1981-82. A prehistoric complex at Ballygroll and Mullaboy, County Londonderry. *Ulster Journal of Archaeology* 44 and 45, 29-46.

Williams, B.B. 1984. Excavations at Kilsmullan, Co. Fermanagh. *Ulster Journal of Archaeology* 47, 5-8.

Williams, B.B. 1986. Excavations at Altanagh, County Tyrone. *Ulster Journal of Archaeology* 49, 33-88.

Williams, B.B. 1987/88. Altanagh, H622619 Prehistoric Burial Site. In Excavations bulletin 1977-1979: Summary Account of Archaeological Excavations in Ireland, *The Journal of Irish Archaeology* IV, 78, no. 69.

Williams, B.B. 1989/90. Kilsmullan, H248654 Early Iron Age stone structure. In Excavations bulletin 1980-1984: Summary Account of Archaeological Excavations in Ireland, *The Journal of Irish Archaeology* V, 75, no. 109.

Woodman, P.C. 1985. Excavations at Mount Sandel 1973-77. Belfast: HMSO.

Hyperlinks:

http://www.acsltd.ie

http://www.aegisarchaeology.com

http://www.crds.ie

http://excavations.ie

Appendix 1 – Graphs and Maps

List of Graphs

Graph 1: Number of Late Bronze Age and Iron Age sites

Graph 2: Number of Iron Age multi-period sites

Graph 3 Multiperiod sites through the Iron Age and their associated phases

Graph 4: Sum graphs of radiocarbon dates for different site types dating to the

Irish Late Bronze Age and Iron Age

Graph 5: Iron Age site types

List of Maps

Map 1: After Raftery 1983, map 23, with additions

Map 2: After Raftery 1983, map 23

Map 3: After Raftery 1983, map 23 and Raftery 1994

Map 4: Distribution of Iron Age sites (700 BC to AD400) recorded in this project

Map 5: Distribution of Iron Age sites and NRA and a selection of recent NRA road schemes

Map 6: Distribution of La Tène artefacts and Developed and Late Iron Age sites

Map 7: Early Iron Age sites

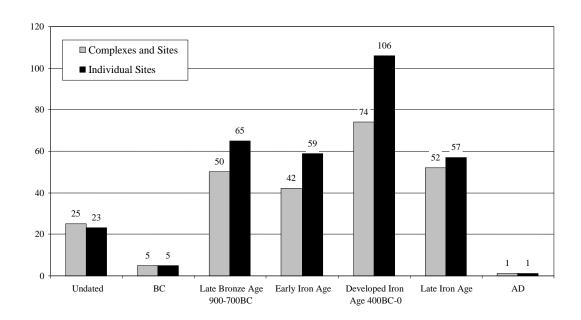
Map 8: Developed Iron Age sites

Map 9: Late Iron Age sites

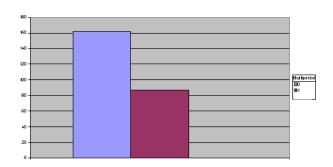
Map10: All Iron Age sites by classification

Map 12: Iron Age enclosure and settlement sites

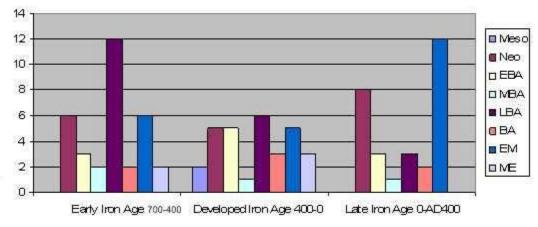
Map 13: Iron Age structures



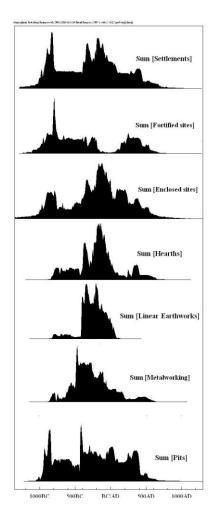
Graph 1: Number of Late Bronze Age and Iron Age sites




Graph 2: Number of Iron Age multi-period sites

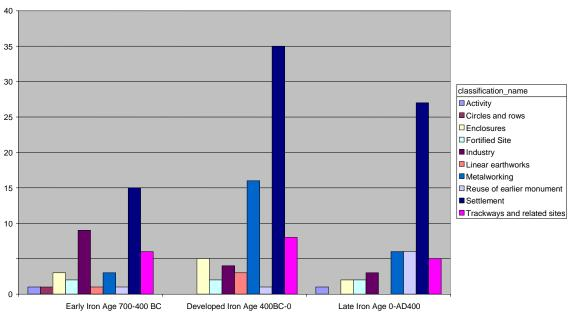


Graph 3:Multiperiod sites through the Iron Age and their associated phases

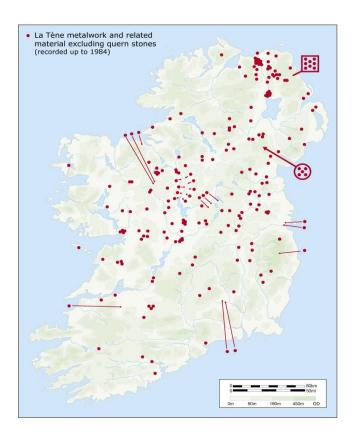




Graph 4: Sum graphs of radiocarbon dates for different site types dating to the Irish Late Bronze Age and Iron Age



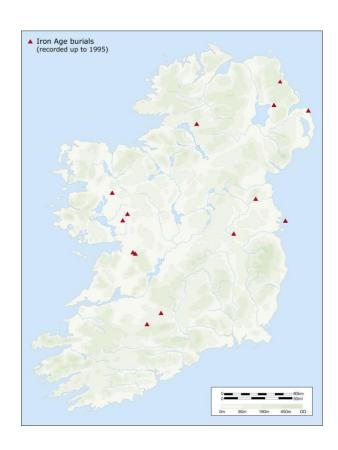
Graph 5: Iron Age site types



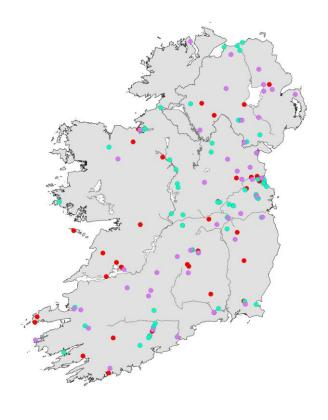
Map 1: After Raftery 1983, map 23, with additions



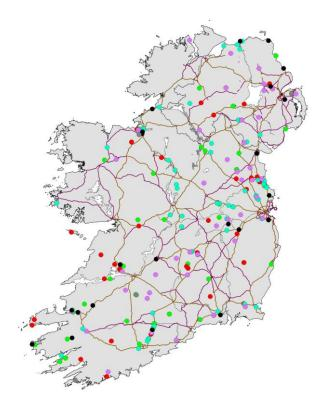
Map 3: Distribution of Iron Age settlement and Royal Sites after Raftery 1983, map 23



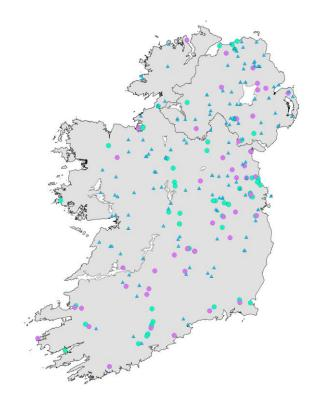
Map 1: After Raftery 1983, map 23



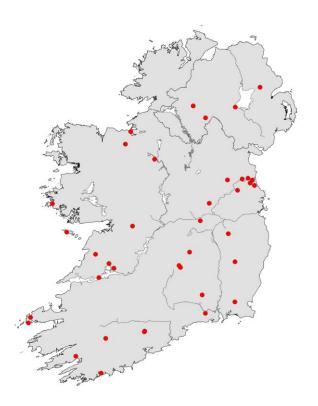
Map 4: Distribution of Iron Age sites recorded in this project



Map 5: Distribution of Iron Age sites and and recent NRA road schemes



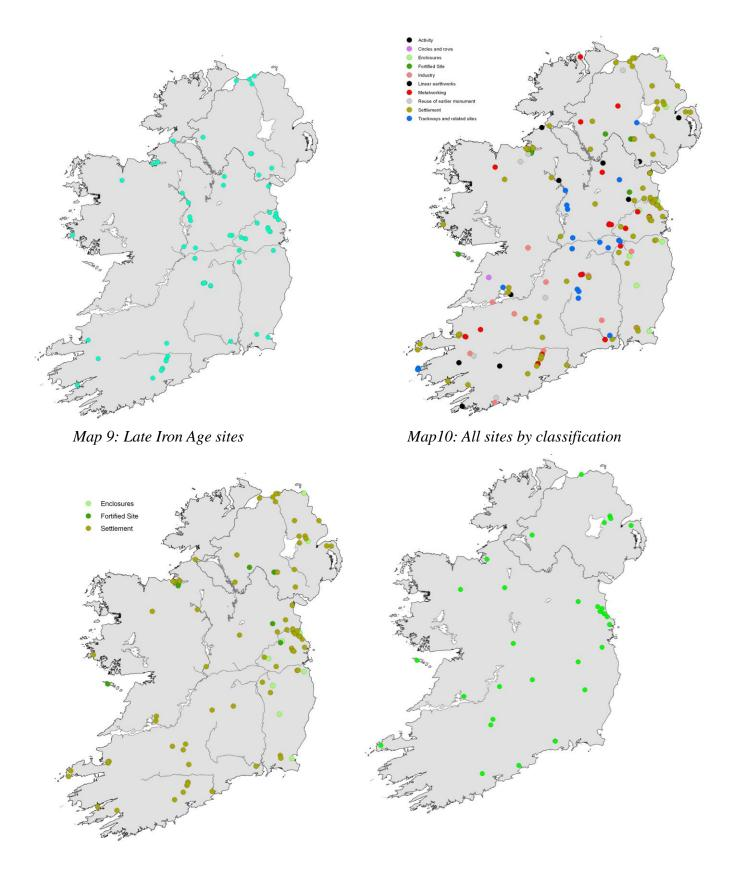
Map 6: Distribution of La Tène artefacts and Developed and Late Iron Age sites



Map 7: Early Iron Age sites



Map 8: Developed Iron Age sites



Map 11: Iron Age enclosure and settlement sites Map 12: Iron Age structures

Townland	Other Name	County
Adamstown	Adamstown 1	Waterford
Adamstown	Adamstown 2 and 2 ext	Waterford
Aghareagh West,	The Black Pig's Dyke, The Worm Ditch, The Black Pigs Race	Monaghan
Ahanaglogh- Graiguesh	Ahanaglogh-Graigueshoneen	Waterford
Altanagh	Altanagh	Tyrone
Altar	Altar	Cork
Annaghcorrib	Annaghcorrib, Garryduff bog	Galway
Annaghmare	Annaghmare	Armagh
Ardsallagh	Ardsallagh 2	Meath
Armagh	Armagh	Armagh
Aughinish Island	Aughinish Island	Limerick
Ballinaspig More	Ballinaspig More 5 (Part 4)	Cork
Ballincurra	Ballincurra	Limerick
Ballingayrour	Ballingayrour	Limerick
Ballinvinny North	Ballyvinny North AR 26	Cork
Ballybrowney Lower	Ballybrowney Lower (Part 2)	Cork
Ballyclogh	Ballynoe West, Ballyclogh, site 2	Cork
Ballycullen, Oldcourt	Ballycullen Site 3, Oldcourt	Dublin
Ballydavis	Ballydavis	Laois
Ballydavis	Ballydavis	Laois
Ballydavis	Ballydavis	Laois
Ballydrehid	Ballydrehid	Tipperary
Ballygalley Hill	Larne	Antrim
Ballyhenry	Ballyhenry, Rath 2	Antrim
Ballykilleen	Cloncreen Bog, Ballykilleen	Offaly
Ballymackeamore	Ballymackeamore	Limerick
Ballymacrea Lower	White Rocks	Antrim
Ballymullholland	Ballymullholland 1	Derry
Ballynacarrick	Ballynacarrick (ED Ballintra) 1 (Part 2)	Donegal
Ballynahina	Ballynahina 1	Cork
Ballynattin	Ballynattin	Wicklow
Ballyogan and Stepasid	Ballyogan and Stepaside	Dublin
Ballyvelly	Ballyvelly	Kerry
Balregan	Balregan	Louth
Balriggan	Balriggan	Louth
Balriggan	Balriggan	Louth
Baltrasna	Baltrasna	Meath
Barnasallagh	Barnasallagh 1	Laois
Barrees	Barrees	Cork

Baunaghra	Baunaghra	Laois
Bay Farm	Bay Farm II	Antrim
Bay Farm	Bay Farm III	Antrim
Beaghmore	Beaghmore	Tyrone
Bray	Valentia Island	Kerry
Bray	Valentia Island	Kerry
Bray	Valentia Island	Kerry
Bricketstown	Bricketstown	Wexford
Broughal	Derrybrat bog, Track A	Offaly
Broughal	Derrybrat Bog, Track B	Offaly
Broughal	Derrybrat Bog, Track C	Offaly
Cahiracon	Cahiracon	Clare
Cahiracon	Cahiracon	Clare
Cahiracon	Cahiracon P	Clare
Caltragh	Caltragh (Carbury Barony), Caltragh Area 1C (Part 2)	Sligo
Camp	Camp	Kerry
Carrickmines Great	Carrickmines Great	Dublin
Carrigeendaniel	Carrigeendaniel	Kerry
Carrowgobbadagh	Fort William	Sligo
Carrowmore	Carrowmore 26	Sligo
Cashelkeelty	Cashelkeelty	Kerry
Castle Upton, Templepa	Castle Upton, Templepatrick	Antrim
Castleboy	Rath na Ríogh, Tara	Meath
Castleboy	Rath na Ríogh, Tara	Meath
Castleboy	Rath of the Synods, Tara.	Meath
Castleinch	Castleinch	Kilkenny
Castletown Kilberry	Castletown Kilberry	Meath
Cathedral Hill	Cathedral Hill	Armagh
Catstown	Catstown	Kilkenny
Caw	Caw	Derry
Chancellorsland	Chancellorsland	Tipperary
Cherryville	Cherryville Site 12	Kildare
Churchtown	Crossfinton Point	Wexford
Claidh Dubh	Claidh Dubh	Cork
Claristown	Claristown 2	Meath
Claristown	Claristown 3	Meath
Claristown	Claristown 4	Meath
Clogher	Clogher Demesne	Tyrone
Cloghers	Cloghers	Kerry
Clonad	Clonad, OF-CL00002	Offaly

Clonard or Folkstown G Clonard or Folkstown Great Dublin Clondrohid Clondrohid Cork? Clonmacnoise Clonmacnoise Offaly Clonmoney Clonmoney Clare Clonsast Clonsast Offaly Cloonalour Meadowland Kerry Cloongownagh Cloongownagh Roscommon

Cloongownagh Cloongownagh Roscommon

Coarha More, Valentia I Coarha More, Valentia Island Kerry Colp West Colp West Meath Colp West Colp West Meath Cookstown Cookstown Meath Cooleeny Cooleeny 100, DER100 Tipperary Cooleeny Cooleeny 141, DER141 **Tipperary** Cooleeny Cooleeny 143, DER143 **Tipperary** Cooleeny Cooleeny 169, DER169 Tipperary Cooleeny Cooleeny 178, DER178 Tipperary Cooleeny Cooleeny 31, DER31 Tipperary Cooleeny Cooleeny 325, DER325 **Tipperary** Cooleeny Cooleeny 62, DER62 Tipperary Coolfin Coolfin 2 Laois Coolgarriv Coolgarriv Kerry

Coolure Demesne Coolure Demesne Westmeath Corbally Kildare Corbally Corbally Kildare Corbally Corlea and Derraghan Corlea 1 Longford Cragbrien Cragbrien Clare Cragbrien Cragbrien P Clare Crossnacreevy Crossnacreevy Down Crossreagh West Cros sreagh West Derry Cuffsborough Cuffsborough 4 Laois Cuffsborough Cuffsborough 5 Laois Culleenamore Culleenamore, Settlement 15A Sligo Curraghatoor Curraghatoor Tipperary

Curraheen Curraheen 4 (Part 2) Cork

Derraghan More Derraghan More Longford

Derrinsallagh Derrinsallagh 4 Laois

Derrinsallagh Derrinsallagh 5 Laois

Derryart Derryart Longford

Curraheen 1 (part 4)

Cork

Curraheen

Derryfadda	Derryfadda 13	Tipperary
Derryfadda	Derryfadda 201	Tipperary
Derryfadda	Derryfadda 203	Tipperary
Derryfadda	Derryfadda 206	Tipperary
Derryfadda	Derryfadda 208	Tipperary
Derryfadda	Derryfadda 209	Tipperary
Derryfadda	Derryfadda 210	Tipperary
Derryfadda	Derryfadda 214	Tipperary
Derryfadda	Derryfadda 215	Tipperary
Derryfadda	Derryfadda 6	Tipperary
Derryfadda	Derryfadda 9	Tipperary
Derryfadda, Killoran, C	Derryville Bog P	Tipperary
Derryloughan	Derryloughan	Tyrone
Derrymore Island	Lough Gara, Kila 021	Sligo
Derryoghil	Derryoghil 1	Longford
Derryoghil	Derryoghil 18	Longford
Derryoghil	Derryoghil 24	Longford
Derryoghil	Derryoghil 34	Longford
Derryoghil	Derryoghil 38	Longford
Derryoghil	Derryoghil 4	Longford
Derryoghil	Derryoghil 5	Longford
Derryoghil	Derryoghil Bog P	Longford
Derryville	Derryville	Tipperary
Derryvorrigan	Derryvorrigan 1	Laois
Donegore Hill	Donegore Hill	Antrim
Doon of Drumsna	Doon of Drumsna	Roscommon
Dorsy/Tullynavall	The Dorsey	Armagh
Drinnanstown South	Drinnanstown South	Kildare
Drombeg	Drombeg	Cork
Drombeg	Drombeg	Cork
Dromteewakeen	Dromteewakeen	Kerry
Drumbo	Drumbo	Cavan
Drumcalpin	Drumcalpin	Cavan
Drumcullaun	Drumcullaun	Clare
Dundalk	Marshes Upper, Area 16	Louth
Dundalk	Marshes Upper, Area 16	Louth
Dundalk	Marshes Upper, Area 17	Louth
Dundalk	Marshes Upper, Area 17	Louth
Dundalk	Marshes Upper, Area 17	Louth
Dundalk	Marshes Upper, Area 17	Louth

Dundalk	Marshes Upper, Area 17	Louth
Dundalk	Marshes Upper, Area 17 P	Louth
Dundalk	Marshes Upper, Area 8	Louth
Dundalk	Marshes Upper, Area 8	Louth
Dundalk	Marshes Upper, Area 9	Louth
Dundrum	Dundrum	Down
Dungeer	Dungeer	Wexford
Dunsilly	Dunsilly	Antrim
Edercloon	EDC10	Longford
Edercloon	EDC12	Longford
Edercloon	EDC19	Longford
Edercloon	EDC1c	Longford
Edercloon	EDC25	Longford
Edercloon	EDC26a	Longford
Edercloon	EDC27	Longford
Edercloon	EDC28	Longford
Edercloon	EDC31	Longford
Edercloon	EDC34	Longford
Edercloon	EDC37	Longford
Edercloon	EDC40	Longford
Edercloon	EDC44	Longford
Edercloon	EDC6	Longford
Edercloon	EDC7	Longford
Edercloon	EDC9	Longford
Edercloon	Edercloon C	Longford
Fahan	Dunbeg	Kerry
False Bay	False Bay	Galway
Fermoy	Fermoy	Cork
Fermoy	Fermoy 4	Cork
Fermoy	Fermoy Wood	Cork
Flemingtown	Flemingtown	Dublin
Galboly Lower	Galboly Lower	Antrim
Glen	Croaghaun	Sligo
Glengarriff	Poul Gorm	Cork
Goodland	Goodland	Antrim
Gortcorbies	Gortcorbies	Derry
Grange West	Grange West	Sligo
Gransha	Gransha	Down
Greeneenagh	Greeneenagh	Galway
Griffinstown	Griffinstown 3	Westmeath

Hardwood	Hardwood 3	Meath
Harlockstown	Harlockstown 19	Meath
Inch Island	Lough Gara, Kila 016	Sligo
Island MacHugh	Island MacHugh	Tyrone
Islandmagrath	Islandmagrath	Clare
Johnstown	Johnstown 1	Meath
Johnstowne	Johnstown 3	Meath
Kerlogue	Kerlogue, site 4/5	Wexford
Killeens	Killeens, Site 1	Cork
Killegland/Ballybin	Killegland/Ballybin, Site 22	Meath
Killemly	Killemly	Tipperary
Killoran	Killoran 16	Tipperary
Killoran	Killoran 18	Tipperary
Killoran	Killoran 18	Tipperary
Killoran	Killoran 18	Tipperary
Killoran	Killoran 226	Tipperary
Killoran	Killoran 234	Tipperary
Killoran	Killoran 246	Tipperary
Killoran	Killoran 248	Tipperary
Killoran	Killoran 26	Tipperary
Killoran	Killoran 301	Tipperary
Killoran	Killoran 306	Tipperary
Killoran	Killoran 312	Tipperary
Killoran	Killoran 314	Tipperary
Killoran	Killoran 315	Tipperary
Killoran	Killoran 69	Tipperary
Killoran	Killoran 75	Tipperary
Killoran	Killoran 75	Tipperary
Killoran	Killoran 75	Tipperary
Killulla	Killulla	Clare
Killulla	Killulla	Clare
Killydonoghoe	Killydonoghoe AR 7	Cork
Kilmanineeh West	Kilmaniheen West (Site AR03)	Kerry
Kilmashogue	Kilmashogue	Dublin
Kilmurvey, Inismor	Dún Aonghasa	Galway
Kilrussane	Kilrussane AR 27	Cork
Kilsharvan	Kilsharvan 16	Meath
Kilsharvan	Kilsharvan 4	Meath
Kilsharvan	Kilsharvan 5	Meath
Kilsmullan	Kilsmullan	Fermanagh

Kinnegad Kinnegad 2 Westmeath Knockaulin Kildare Dún Ailinne P Knockaulin Dún Ailinne, Mauve Phase Kildare Knockaulin Dún Ailinne, Rose Phase Kildare Knockaulin Dún Ailinne, White Phase Kildare Knockbrack Knockbrack P Kerry Knockbrack Knockbrack, Pit 3 Kerry Knockbrack Knockbrack, Pit 5 Kerry Knockcommane Limerick Knockcommane Site 4700.1b Knocknalappa Knocknalappa Clare Knocknarea Knocknarea, Hut 2 Sligo Knockuregare Limerick Knockuregare Knowth Knowth Meath Knoxspark Knoxspark Sligo Lack West Lack West Mayo Lagavooreen Lagavooreen, Site 17 Meath Lagavooreen Lagavooreen, Site 17 Meath Leap Leap 1 Laois Leigh Littleton Bog, Track A **Tipperary** Leigh Littleton Bog, Track B Tipperary Lislackagh Lislackagh Mayo Lismullin Lismullin Meath Lisnagar Demesne Cork Lisnagar Demesne Lisnagar Demesne Cork Lisnagar Demesne 1 (Part 2) Lisnaskea Lisdoo Fermanagh Lissyviggeen Lissyviggeen Kerry Lixnaw Clogher Kerry Lough Eskragh Lough Eskragh P Tyrone Lough Eskragh Lough Eskragh Site A Tyrone Lough Eskragh Lough Eskragh Site C Tyrone Luffertan Luffertan Sligo Lullybeg/Lullymore Eas Lullymore East Bog Kildare Lullymore Bog Lullymore Bog, Track 2 Kildare Lusk Lusk Dublin Lyracrumpane Lyracrumpane Kerry Magheraboy Magheraboy Area 2C (Part 2) Sligo Magheracar Magheracar Donegal Magheracar Maghercar Donegal Mannin Mannin 2 Galway Mannin Bay Mannin 1(MN1) Galway

Marshes Upper Marshes Upper Louth Maulane East Maulane East 1 Cork Millockstown Millockstown Louth Monanny Monanny 1 Monaghan Monanny Monanny 1 Monaghan Monganstown Monganstown 1 Westmeath Monknewtown Monknewtown Meath Mooghaun South Mooghaun Fort Clare Mount Sandel Mount Sandel Derry Moynagh Lough Moynagh Lough Meath Moyvalley Moyvalley 1 Kildare Muckerstown Muckerstown Meath Muckridge Muckridge 1 Cork Mullaboy Slievegore bog, Wall 20 Derry Mullaghbane Mullaghbane Tyrone Narraghmore Narraghmore Kildare Navan Navan Fort, Emain Macha P Armagh Navan Navan Fort, Emain Macha P Armagh Navan Navan Fort, Site A Armagh Navan Navan Fort, Site B Armagh Navan Navan Fort, Site C/Site A phase A Armagh Newgrange Newgrange Meath Newrath Newrath, Site 34 Kilkenny Newry Ballynacraig Down Ninch/Laytown Ninch/Laytown Meath Parksgrove Parksgrove 1 Kilkenny Parksgrove Parksgrove 2 Kilkenny Parksgrove Parksgrove 3 Kilkenny Parksgrove Parksgrove P Kilkenny Portrush Hopefield Road, Portrush Antrim Raffin Raffin Fort Meath Rahally Rahally Galway Raheennamadra Raheennamadra Limerick Rath Rath, Site 27 Meath Rath East Rathgall Wicklow Rathcroghan Dathi's Mound Roscommon

Rath-Healy Rath-Healy 2 Cork
Rathtinaun Lough Gara Sligo/Roscommon

Roscommon

Reanascreena South Reanascreena South Cork

Lough Gara P

Rathtinaun

Reask Reask Kerry Ross Lough Gara, Kila 046 Sligo Rossan Rossan 1 Meath Rossan Rossan 6 Meath Scartbarry Scartbarry 6 Cork Scartbarry 6 Scartbarry Cork Scartbarry Startbarry 3 Cork Armagh Scotch Street Scotch Street Scrabo Scrabo Down Shallon Shallon 1 Meath Shanballyedmond Shanballyedmond Tipperary Shannakea Beg Shannakea Beg Clare Skahanagh North Skahanagh North Cork Smithstown Smithstown Clare Smithstown Smithstown Clare Smithstown Smithstown Clare Stag Park Stagpark 1 Cork Stamullin Stamullin Meath Stepaside Newtown Little, Stepaside Dublin Stepaside Newtown Little, Stepaside Dublin Taghmon Wexford Taghmon Taylorsgrange Brehon's Chair Dublin Teeshan Teeshan Antrim Teltown Knockans Meath Toberagnee Lyles Hill Antrim Tonybaun Tonybaun Mayo Toomore Toomore Cork Tralee Cloghermore Kerry Trantstown Trantstown AR 29 Cork Tray Haughey's Fort Armagh Tullahedy Tullahedy Tipperary Tully Aldergrove Antrim Tully Tully Lough Monoghan Tullyallen Tullyallen Louth Tullylish Tullylish Down Tumbeagh Tumbeagh Bog Offaly Waterunder Mell Louth Wattstown Soldier's Hill, Wattstown Derry Williamstown Williamstown Waterford Woodstown Woodstown 6 Waterford

Townland	Ballygalley Hill	Other Name	Larne		County	Antrim
SMR		NGR		Classification	Ring	fort
Director			Company	7	Licen	ce Number
Reference	Anonymous 1958, 218; I	McAulay and W	/atts 1961	, 36.		
Townland	Ballyhenry	Other Name	Ballyhen	ry, Rath 2	County	Antrim
SMR		NGR J31	4847	Classification	Ditc	h
Director			Company	7	Licen	ce Number
Reference	Lynn 1983, 67-91.					
Townland	Ballymacrea Lower	Other Name	White Ro	ocks	County	Antrim
SMR		NGR		Classification	Hear	th
Director			Company	7	Licen	ce Number
Reference	Pearson and Pilcher 1973	5, 226-238; Col	lins 1977,	21-26; Warner, Mal	lory and B	aillie 1990, 47.
Townland SMR Director Reference	Bay Farm Mallory 1991-92, 3-12.			Classification	County Hear Licen	Antrim th ce Number
Townland	Bay Farm	Other Name	Bay Farn	n III	County	Antrim
SMR		NGR		Classification	Pit a	nd stake or postholes
Director			Company	7	Licen	ce Number
Reference	Warner, Mallory and Bar	illie 1990, 47.				
Townland	Castle Upton, Templepa	Other Name	Castle U ₁	pton, Templepatrick	County	Antrim
SMR		NGR J22	25859	Classification	Hou	se
Director			Company	7	Licen	ce Number
Reference	Gahan 1998, 3.			•		

Townland	Donegore Hill	Other Name	Donegore	e Hill	Coun	Antrim
SMR		NGR		Classification	5	Structure
Director			Company	7	Li	icence Number
Reference	Sheridan 2001,171-189.					
		,				
Townland	Dunsilly	Other Name	Dunsilly		Coun	Antrim Antrim
SMR		NGR J1	41889	Classification	I	Hearth
Director			Company	7	Li	icence Number
Reference	McNeill 1974, 8-9; McN 47; McNeill, 1991-2, 78-		6-9; Pears	on 1979, 278; Warne	r, Mall	lory and Baillie 1990,
	47, Wichell, 1991-2, 76-	112.				
Townland	Galboly Lower	Other Name	Galboly I	Lower	Coun	nty Antrim
SMR		NGR		Classification	I	Field wall
Director			Company	7	Li	icence Number
Reference	Hartwell 1987, 10.	_				
Townland	Goodland	Other Name	Goodland	d	Coun	Antrim Antrim
SMR		NGR D	200413	Classification	I	Enclosure
Director			Company	7	Li	icence Number
Reference	Olson and Broecker 1961	l, 141-175; Sn	nith, Pearso	on and Pilcher 1971a	, 108.	
		l	0 1		~	
Townland	Portrush	·		d Road, Portrush	Coun	nty Antrim
SMR		NGR no	t exact si	Classification	_	Structure
Director			Company	7	Li	icence Number
Reference	http://www.acsltd.ie.					
Townland	Teeshan	Other Name	Teeshan		Coun	nty Antrim
	recondi	·		~		
SMR		NGR		Classification	_	Crannóg
Director			Company		Li	icence Number
Reference	Smith, Pearson and Pilch	er 1970, 291-2	297.			

Townland	Toberagnee	Other Name	Lyles Hi	ill	County	Antrim
SMR		NGR		Classification	Enc	losure
Director			Compan	y	Licen	ce Number
Reference	Warner, Mallory and Bai	illie 1990, 47; I	Mallory a	nd McNeill 1991, 124	; Sheridan	2001, 178.
Townland	Tully	Other Name	Aldergro	ove	County	Antrim
SMR		NGR		Classification	Ring	gfort
Director			Compan	y	Licen	ce Number
Reference	Harper 1970, 2-3; Smith,	, Pearson and P	Pilcher 197	73, 215-216; Warner,	Mallory a	nd Baillie 1990, 47.
		_				
Townland	Annaghmare	Other Name	Annaghi	mare	County	Armagh
SMR		NGR H	905178	Classification	Reu	se of megalithic monument
Director			Compan	у	Licen	ce Number
Reference	Waterman 1965, 3-46; V	Warner, Mallor	y and Bail	llie 1990, 47.		
Townland	Armagh	Other Name	Armagh		County	Armagh
	Armagn	.				
SMR		NGR H	874453	Classification	Hilli	
Director			Compan	у	Licen	ce Number
Reference	Smith, Pearson, and Pilc	her 1971a, 103	-104.			
Townland	Cathedral Hill	Other Name	Cathedra	al Hill	County	Armagh
SMR			874453	Classification		losure
Director		NGK II	Compan	ļ	_	ce Number
Reference	Brown and Harper 1984,	100 161: War		*		ice Number
Keierence	Brown and Traiper 1984,	109-101, war	nei, Manc	ory and Danne 1990,	+/.	
Townland	Dorsy/Tullynavall	Other Name	The Dor	rsey	County	Armagh
SMR	28:8	NGR H9	38189-	Classification	Line	ear earthwork
Director			Compan	y	Licen	ce Number
Reference	Baillie 1988, 37-40; Lyn	n 1989, 5-9; Ly	ynn 1990,	12; Lynn 1991-92, 6	 1-77; Hurl	and McSparron

	2004, 41-49.		
Fownland	Navan	Other Name Navan Fort, Emain Macha P County Armagh	
SMR	12:15, 12:12	NGR H 847 452 Classification Enclosure	
Director	Chris Lynn	Company Licence Number	er AE/02/68
Reference	Waterman 1970, 3; 2003, 6; Lynn 2004	Lynn 1986, 11-19; Baillie 1988, 37-40; Lynn 2000a, 6; Lynn 2002a, 104, 11-12.	-1; Lynn
Fownland	Navan	Other Name Navan Fort, Emain Macha P County Armagh	
SMR	12:15, 12:12	NGR H 847 452 Classification Enclosure	
Director	Chris Lynn	Company Licence Number	er AE/01/53
Reference	Waterman 1970, 3; 2003, 6; Lynn 2004	Lynn 1986, 11-19; Baillie 1988, 37-40; Lynn 2000a, 6; Lynn 2002a, 10, 11-12.	0-1; Lynn
Townland	Navan	Other Name Navan Fort, Site A County Armagh	
SMR	Navan	NGR H 847 452 Classification Enclosure	
SMR Director		NGR H 847 452 Classification Enclosure Company Licence Number	er
SMR Director Reference		NGR H 847 452 Classification Enclosure	er
SMR Director Reference	Mallory and McNei	NGR H 847 452 Classification Enclosure Company Licence Number 111 1991, 118; Waterman, 1997.	er
SMR Director Reference Townland	Mallory and McNei	NGR H 847 452 Classification Enclosure Company Licence Number and 1991, 118; Waterman, 1997. Other Name Navan Fort, Site B County Armagh	
Townland SMR Director Reference Townland SMR Director Reference	Mallory and McNei	NGR H 847 452 Classification Enclosure Company Licence Number and 1991, 118; Waterman, 1997. Other Name Navan Fort, Site B County Armagh NGR H 847452 Classification Enclosure	er
SMR Director Reference Townland SMR Director	Mallory and McNei Navan Smith, Pearson and 1997.	NGR H 847 452 Classification Enclosure Company Licence Number and Indiana County Armagh Other Name Navan Fort, Site B County Armagh NGR H 847452 Classification Enclosure Company Licence Number Pilcher 1970, 285-290; Mallory and McNeill 1991, 118, 146-150; Water Company Comp	er
SMR Director Reference Townland SMR Director Reference	Mallory and McNei Navan Smith, Pearson and	NGR H 847 452 Classification Enclosure Company Licence Number 11 1991, 118; Waterman, 1997. Other Name Navan Fort, Site B County Armagh NGR H 847452 Classification Enclosure Company Licence Number 11 1991, 118; Waterman, 1997.	er
SMR Director Reference Townland SMR Director Reference	Mallory and McNei Navan Smith, Pearson and 1997.	NGR H 847 452 Classification Enclosure Company Licence Number and Indiana County Armagh Other Name Navan Fort, Site B County Armagh NGR H 847452 Classification Enclosure Company Licence Number Pilcher 1970, 285-290; Mallory and McNeill 1991, 118, 146-150; Water Company Comp	er
SMR Director Reference Townland SMR Director	Mallory and McNei Navan Smith, Pearson and 1997.	NGR H 847 452 Classification Enclosure Company Licence Number iill 1991, 118; Waterman, 1997. Other Name Navan Fort, Site B County Armagh NGR H 847452 Classification Enclosure Company Licence Number Pilcher 1970, 285-290; Mallory and McNeill 1991, 118, 146-150; Water Managh Navan Fort, Site C/Site A ph County Armagh	er

Other Name Scotch Street

Townland Scotch Street

County Armagh

SMR		NGR ap	oprox	Classification	Hearth	
Director			Company	y	Licence Number	r
Reference	Warner, Mallory and Ba	illie 1990, 48.				
m 1 1	T	lou v	TT 1	1 D .		
Townland	Tray	Other Name	Haughey	's Fort	County Armagh	
SMR	12:13	NGR H	835453	Classification	Hillfort	
Director			Company	у	Licence Number	r
Reference	Mallory 1988a, 10; Mall Mallory and McNeill 19					10-26;
Townland	Drumbo	Other Name	Drumbo		County Cavan	
SMR		NGR C	entroid on	Classification	Burnt mound	
Director	Deirdre Murphy		Company	у	Licence Number	98E0164
Reference	Murphy 2000a, 4.					
Townland	Drumcalpin	Other Name	Drumcal	pin	County Cavan	
SMR		NGR C	entroid on	Classification	Fulacht fiadh	
Director	Deirdre Murphy		Company	у	Licence Number	98E0164
Reference	Murphy 2000b, 4-5.					
		7				
Townland	Cahiracon	Other Name	Cahiraco	on	County Clare	
SMR		NGR		Classification	Fulacht fiadh	
Director	Emer Dennehy		Company	у	Licence Number	02E0952
Reference	Dennehy 2007, 188-9, no	o. 112a, fig II.	14.			
Townland	Cahiracon	Other Name	Cahiraco	on	County Clare	
SMR		NGR		Classification	Fulacht fiadh	
Director	Emer Dennehy and Ross	Macleod	Company	у	Licence Number	02E1137
Reference	Dennehy and Macleod 2	007, 184-186,	no. 119, fi	g. II.12.		

Townland	Cahiracon	Other Name	Cahiracon	n P	County	Clare
SMR		NGR		Classification	Fula	cht fiadh
Director			Company		Licen	ce Number
Reference	Dennehy and Macleod 20 Dennehy 2007 188-189,					188, no.120;
	[ai					
Townland	Clonmoney	Other Name	Clonmone	ey	County	Clare
SMR		NGR		Classification	Depo	osits
Director	Deidre Murphy		Company		Licen	ce Number 01E0242
Reference	Murphy 2003, 13-14.					
Townland	Cragbrien	Other Name	Cragbrien	ı	County	Clare
SMR		NGR		Classification	Fula	cht fiadh
Director	Graham Hull		Company		_	ce Number 02E1299
Reference	Hull 2007, 203-4, no. 15			L		
Townland	Cragbrien	Other Name	Cragbrien	P	County	Clare
SMR		NGR		Classification		
Director			Company		Licen	ce Number
Reference	Hull 2007, 202-204, nos.	153, 154, 155,	, 156.			
Townland	Drumcullaun	Other Name	Drumeulle	alin	County	Clare
	Brumeumaun				Post	
SMR Director	Ellen O'Carroll	NGR	Company	Classification		ce Number 97E348
Reference	O'Carroll 1998, 6.		Company		Licen	TE Number 97E348
	5 Cuiton 1770, 0.					
Townland	Islandmagrath	Other Name	Islandmag	grath	County	Clare
SMR		NGR Cer	ntroid on	Classification	Trac	kway
Director	Aidan O'Sullivan		Company		Licen	ce Number 04E0738
Reference	O'Sullivan 1995, 8-11; B	rindley and La	nting 1998,	, 45-67.	-	

Townland	Killulla	Other Name Killulla	County Clare
SMR		NGR Classification	Fulacht fiadh
Director	Deirdre Murphy	Company	Licence Number 01E0342
Reference	Murphy 2003d, 18.		
		_	
Townland	Killulla	Other Name Killulla	County Clare
SMR		NGR Classification	House
Director	Deirdre Murphy	Company	Licence Number 01E0022
Reference	Murphy 2003c, 17-18.		
Townland	Knocknalappa	Other Name Knocknalappa	County Clare
SMR	42:117	NGR Centroid on Classification	Wooden platform
Director	Aidan O'Sullivan	Company	Licence Number E116
Reference	Grogan, O'Sullivan, O'C	Carroll and Hagen 1999, 111-123.	
		_	
Townland	Mooghaun South	Other Name Mooghaun Fort	County Clare
SMR	42:73	NGR R408706 Classification	Hillfort
Director	Eoin Grogan	Company	Licence Number 92E0093
Reference	Grogan 1994, no. 12; Gr	rogan 1995, 57-61; Grogan 1999, 125-130.	
		-	
Townland	Shannakea Beg	Other Name Shannakea Beg	County Clare
SMR		NGR Classification	Fulacht fiadh
Director	Edmond O'Donovan	Company	Licence Number 02E0087
Reference	O'Donovan 2007, 216, n	10.201.	
Townland	Smithstown	Other Name Smithstown	County Clare
SMR		NGR Classification	Fulacht fiadh
Director	Deirdre Murphy	Company	Licence Number 01E0522
Reference	Murphy 2003e, 25.		

Townland	Smithstown	Other Name	Smithstov	vn	County	Clare	
SMR		NGR		Classification	Fulac	cht fiadh	
Director	Deirdre Murphy		Company		Liceno	ce Number	01E0523
Reference	Murphy 2003f, 25.						
Townland	Smithstown	Other Name	Smithstov	wn	County	Clare	
SMR		NGR		Classification	Fulac	cht fiadh	
Director			Company		Licenc	ce Number	
Reference	Unpublished Archaeolog	ical Developm	ent Service	s Ltd.			
Townland	Altar	Other Name	Altar		County	Cork	
SMR		NGR Ce	entroid on	Classification	Reus	e of megalit	hic monument
Director			Company		Liceno	ce Number	
Reference	Brindley and Lanting 199	91/2, 19-20.					
	D III . M	I a	D 111	. 14 . 5 (D . A)	~ .	G 1	
Townland	Ballinaspig More	Other Name	Ballinasp	ig More 5 (Part 4)		Cork	
SMR		NGR		Classification	Hous	se	
Director	Ed Danaher		Company		Liceno	ce Number	02E1033
Reference	NRA database.						
Townland	Ballinvinny North	Other Name	Ballyvinn	y North AR 26	County	Cork	
SMR		NGR		Classification	Bow	l furnace	
Director	Rory Sherlock		Company		Liceno	ce Number	01E0501
Reference	NRA database.						
Townland	Ballybrowney Lower	Other Name	Ballybrov	vney Lower (Part 2	County	Cork	
SMR		NGR		Classification	Encl	osure	
Director	Eamonn Cotter		Company		Liceno	ce Number	03E1058

Reference	NRA database.						
Γownland	Ballyclogh	Ython Nome	Rallymoa	West, Ballyclogh, s	County	Cork	
	Banyclogn	_			_		
MR		NGR Ce		Classification	_	cht fiadh	
Director			Company		Licen	ce Number	
eference	Brindley, Lanting, and Mod	ok 1990, 26.					
ownland	Ballynahina	Other Name	Ballynahii	na 1	County	Cork	
MR		NGR	(Classification	Fula	cht fiadh	
irector	Annette Quinn,		Company		Licen	ce Number	03E1186
eference	NRA database.						
ownland	Barrees	Other Name	Barrees		County	Cork	
MR		_		Classification		cht fiadh	
irector	William O'Brien	NGK CC	Company	Classification	_	ce Number	02E0914
eference	O'Brien 2004, 61.		Company			ce rumber	0220711
	,						
ownland	Claidh Dubh	Other Name	Claidh Du	bh	County	Cork	
MR		NGR N7	02974	Classification	Trac	kway	
irector	Martin Doody		Company		Licen	ce Number	93E0122
eference	Doody 1995, 12-38; Doody	y 1996, 22.					
ownland	Curraheen	Other Name	Curraheen	1 (part 4)	County	Cork	
MR		NGR		Classification	Hear	rths and pits	
irector	Ed Danaher		Company		Licen	ce Number	01E1209
eference	NRA database.			-			
_					-		
ownland	Curraheen	Other Name	Curraheen	4 (Part 2)	County	Cork	
MR		NGR		Classification	Pit		

Ian Russell		Company		Licence Number	02E1297
NRA database.					
Drombeg	Other Name	Drombeg		County Cork	
	NGR Ce	ntroid on Cla	assification	Stone circle	
		Company		Licence Number	
Fahy 1959, 1-27; Hedges,	Housley, Ran	nsey and van	Klinken 1993, 314.		
Durankan	od N	D 1		G 4 G 1	
Drombeg	_				
	NGR Ce	ntroid on Cla	assification	Fulacht fiadh	
		Company		Licence Number	
Fahy 1960, 1-17; McAula	y and Watts 1	961, 35-36; B	srindley, Lanting an	d Mook 1990, 26.	
Fermov	Other Name	Fermov		County Cork	
Termoy				County Cork	
			assification		
		Company		Licence Number	05E0078
Eachtra Iron Age dates					
Fermoy	Other Name	Fermov 4		County Cork	
	<u></u>				
Eamonn Cottor			assification	•	02E1620
Eamonn Cotter		Company		Licence Number	03E1039
ND A detabase				-	
NRA database.				-	
NRA database.				-	
	Other Name	Fermoy Woo	bd	County Cork	
	Other Name		od assification	County Cork Fulacht fiadh	
	NGR	Cla			04E1014
Fermoy Bruce Sutton	NGR			Fulacht fiadh	04E1014
Fermoy	NGR	Cla		Fulacht fiadh	04E1014
Fermoy Bruce Sutton	NGR	Cla		Fulacht fiadh	04E1014
	Drombeg Fahy 1959, 1-27; Hedges, Drombeg Fahy 1960, 1-17; McAula Fermoy Eachtra Iron Age dates	Drombeg Other Name NGR Ce	Drombeg NGR Centroid on Cla Company Fahy 1959, 1-27; Hedges, Housley, Ramsey and van Drombeg NGR Centroid on Cla Company Fahy 1960, 1-17; McAulay and Watts 1961, 35-36; B Fermoy Other Name Fermoy NGR Centroid on Cla Company Eachtra Iron Age dates Fermoy Other Name Fermoy Other Name Fermoy Company Eachtra Iron Age dates	Drombeg NGR Centroid on Classification Company Fahy 1959, 1-27; Hedges, Housley, Ramsey and van Klinken 1993, 314. Drombeg Other Name Drombeg NGR Centroid on Classification Company Fahy 1960, 1-17; McAulay and Watts 1961, 35-36; Brindley, Lanting an Fermoy Other Name Fermoy NGR Centroid on Classification Company Eachtra Iron Age dates Fermoy Other Name Fermoy Other Name Fermoy Other Name Fermoy Other Name Company Company Eachtra Iron Age dates	Drombeg Other Name Drombeg County Cork NGR Centroid on Classification Stone circle Company Licence Number Fahy 1959, 1-27; Hedges, Housley, Ramsey and van Klinken 1993, 314. Drombeg Other Name Drombeg County Cork NGR Centroid on Classification Fulacht fiadh Company Licence Number Fahy 1960, 1-17; McAulay and Watts 1961, 35-36; Brindley, Lanting and Mook 1990, 26. Fermoy Other Name Fermoy County Cork NGR Centroid on Classification Company Licence Number Eachtra Iron Age dates Fermoy Other Name Fermoy 4 County Cork NGR Centroid on Classification Fulacht fiadh Fermoy Other Name Fermoy 4 County Fermoy Other Name Fermoy 4 Fulacht fiadh Fu

SMR	NGR V930562 Classification	Midden
Director	Company	Licence Number
Reference	McCarthy 1986, 15; Warner, Mallory and Baillie 1990, 48.	
Tarreland	Killeens Other Name Killeens, Site 1	Country Code
Townland		County Cork
SMR	NGR Centroid on Classification	Fulacht fiadh
Director	Company	Licence Number
Reference	Brindley, Lanting and Mook 1990, 26; O'Kelly 1954, 105-146.	
Townland	Killydonoghoe Other Name Killydonoghoe AR 7	County Cork
SMR	NGR Classification	Pit
Director	Rory Sherlock Company	Licence Number 01E0495
Reference	NRA database.	
Townland	Kilrussane Other Name Kilrussane AR 27	County Cork
SMR	NGR Classification	Furnace
Director	Rory Sherlock, Company	Licence Number 01E0701
		Licence Number 01E0701
Reference	NRA database.	
Townland	Lisnagar Demesne	County Cork
SMR	NGR Classification	Fulacht fiadh
Director	Deidre Murphy Company	Licence Number 03E1459
Reference	Murphy 2006, 65; Unpublished ACS.	
Townland	Lisnagar Demesne 1 (Part 2)	County Cork
SMR	NGR Classification	Furnace
Director	Deirdre Murphy Company	Licence Number 03E1510
Reference	NRA database.	

Townland	Maulane East	Other Name	Maulane	East 1	County	Cork	
SMR		NGR		Classification	Pit		
Director	Aidan O'Connell		Company	7	Licence	e Number	03E1286
Reference	NRA database.				<u> </u>		
Townland	Muckridge	Other Name	Muckrids	ge 1	County	Cork	
		·					
SMR		NGR 20		Classification	Pit		
Director	Daniel Noonan,		Company		Licenc	e Number	01E0429
Reference	Noonan 2003a, 18; NRA	database.					
Townland	Rath-Healy	Other Name	Dath Hag	dv 2	County	Cork	
	Raul-Heary	.		•		COIK	
SMR		NGR		Classification	Pit		
Director	Deirdre Murphy		Company	7	Licenc	e Number	03E1475
Reference	NRA database.						
Townland	Reanascreena South	Other Name		eena South Classification		Cork e of megalit	
SMR Director Reference	O'Brien 1992, 11-35.	NGR Ce	Company		_	ce Number	hic monument
Director	O'Brien 1992, 11-35.	NGR Ce			_		nic monument
Director	O'Brien 1992, 11-35.	NGR Ce			_		nic monument
Director	O'Brien 1992, 11-35.	NGR Ce	Company	,	Licence		nic monument
Director Reference			Company	,	Licence	e Number	nic monument
Director Reference Townland		Other Name	Company	y 6 Classification	Licence County Fulace	ce Number	A014/002
Director Reference Townland SMR		Other Name	Company	y 6 Classification	Licence County Fulace	Cork	
Director Reference Townland SMR Director	Scartbarry	Other Name	Company	y 6 Classification	Licence County Fulace	Cork	
Director Reference Townland SMR Director Reference	Scartbarry Eachtra Archaeological I	Other Name NGR Projects.	Scartbarr Company	y 6 Classification	County Fulac Licence	Cork Cht fiadh	
Director Reference Townland SMR Director Reference	Scartbarry	Other Name NGR Projects. Other Name	Scartbarry Company Scartbarry	y 6 Classification y 6	County Fulac Licence County	Cork cht fiadh ce Number	
Director Reference Townland SMR Director Reference Townland	Scartbarry Eachtra Archaeological I	Other Name NGR Projects.	Scartbarr Company Scartbarr	y 6 Classification y 6 Classification	County Fulac County Fulac	Cork Cork Cork Cork Cork Cork Cork	
Director Reference Townland SMR Director Reference	Scartbarry Eachtra Archaeological I	Other Name NGR Projects. Other Name	Scartbarry Company Scartbarry	y 6 Classification y 6 Classification	County Fulac County Fulac	Cork cht fiadh ce Number	

Townland	Scartbarry	Other Name	Startbarry 3	County Cork
SMR		NGR	Classification	Pit
Director	Tara O'Neill		Company	Licence Number 03E1800
Reference	NRA database.			
T1	Skahanagh North	Other Name	Chahamaah Nasah	Company Control
Townland	Skananagii Norui	-		County Cork
SMR		NGR	Classification	Pit
Director			Company	Licence Number
Reference	NRA database.			
Townland	Stag Park	Other Name	Stagpark 1	County Cork
SMR		NGR	Classification	Pit
Director	Bruce Sutton		Company	Licence Number 04E1120
Reference	NRA database.			
Townland	Toomore	Other Name	Toomore	County Cork
Townland SMR	Toomore	Other Name	Toomore Classification	County Cork Reuse of megalithic monument
	Toomore	-		
SMR		NGR	Classification	Reuse of megalithic monument Licence Number
SMR Director		NGR	Classification	Reuse of megalithic monument Licence Number
SMR Director Reference	O'Brien, Northover and	NGR Cameron 1989	Classification Company /90, 9-17; Brindley and Lanting	Reuse of megalithic monument Licence Number g 1992, 21-24.
SMR Director		NGR Cameron 1989	Classification	Reuse of megalithic monument Licence Number
SMR Director Reference	O'Brien, Northover and	NGR Cameron 1989	Classification Company /90, 9-17; Brindley and Lanting	Reuse of megalithic monument Licence Number g 1992, 21-24.
SMR Director Reference Townland	O'Brien, Northover and	NGR Cameron 1989	Classification Company /90, 9-17; Brindley and Lanting Trantstown AR 29	Reuse of megalithic monument Licence Number g 1992, 21-24. County Cork
SMR Director Reference Townland SMR	O'Brien, Northover and o	NGR Cameron 1989	Classification Company /90, 9-17; Brindley and Lanting Trantstown AR 29 Classification	Reuse of megalithic monument Licence Number g 1992, 21-24. County Cork Furnace
SMR Director Reference Townland SMR Director	O'Brien, Northover and Trantstown Rory Sherlock	NGR Cameron 1989	Classification Company /90, 9-17; Brindley and Lanting Trantstown AR 29 Classification	Reuse of megalithic monument Licence Number g 1992, 21-24. County Cork Furnace
SMR Director Reference Townland SMR Director	O'Brien, Northover and Trantstown Rory Sherlock	NGR Cameron 1989	Classification Company /90, 9-17; Brindley and Lanting Trantstown AR 29 Classification Company	Reuse of megalithic monument Licence Number g 1992, 21-24. County Cork Furnace
SMR Director Reference Townland SMR Director Reference	O'Brien, Northover and the Company of the Company o	NGR Cameron 1989/	Classification Company /90, 9-17; Brindley and Lanting Trantstown AR 29 Classification Company AR25, Ballyvergan West	Reuse of megalithic monument Licence Number g 1992, 21-24. County Cork Furnace Licence Number 01E0501 County Cork
SMR Director Reference Townland SMR Director Reference	O'Brien, Northover and the Company of the Company o	NGR Cameron 1989/	Classification Company /90, 9-17; Brindley and Lanting Trantstown AR 29 Classification Company	Reuse of megalithic monument Licence Number g 1992, 21-24. County Cork Furnace Licence Number 01E0501

SMR NGR Classification Deposits Director Company Licence Number 06E0085 Reference Eachtra Archaeological Projects. Townland Ballymullholland Other Name Ballymullholland 1 County Derry SMR NGR C659350 Classification Midden Director Company Licence Number Reference Mallory and McCormick 1988, 103-114; Warner. Mallory and Baillie. 1990, 48; Mallory 1989/90, 71. Townland Caw Other Name Caw County Derry SMR NGR C24604183 Classification Bowl furnace Director Paul Bowen Company Licence Number AE-02/97 Reference Bowen 2006, 80-8. Townland Crossreagh West Other Name Cros sreagh West County Derry SMR NGR C8213 365 Classification Hearth, pits and stake or posth Director Philip MacDonald Company Licence Number AE-02/65 Reference McDonald 2002, 1-7. Townland Gortcorbies Other Name Gortcorbies County Derry SMR NGR C743259 Classification Reuse of megalithic monument Director Company Licence Number Reference Smith, Pearson, and Pilcher 1971b, 453-454. Townland Mount Sandel Other Name Mount Sandel County Derry SMR NGR C1assification Settlement Director Smith, Pearson, and Pilcher 1971b, 453-454.	Townland	Clondrohid	Other Name	Clondrohi	id	County Cork?
Townland Ballymullholland Other Name Ballymullholland 1 County Derry SMR NGR C659350 Classification Midden Director Company Licence Number Reference Mallory and McCormick 1988, 103-114; Warner, Mallory and Baillie, 1990, 48; Mallory 1989;90, 71. Townland Caw Other Name Caw County Derry SMR NGR C24604183 Classification Bowl furnace Director Paul Bowen Company Licence Number AE/02/97 Reference Bowen 2006, 80-8. Townland Crossreagh West Other Name Cross sreagh West County Derry SMR NGR C8213 365 Classification Hearth, pits and stake or posth Director Philip MacDonald Company Licence Number AE/02/65 Reference McDonald 2002, 1-7. Townland Gortcorbies Other Name Gortcorbies County Derry Townland Gortcorbies Other Name Gortcorbies County Derry SMR NGR C743259 Classification Reuse of megalithic monument Director Company Licence Number Reference Smith, Pearson, and Pilcher 1971b, 453-454. Townland Mount Sandel Other Name Mount Sandel County Derry SMR NGR Classification Settlement	SMR		NGR		Classification	Deposits
Townland Ballymullholland Other Name Ballymullholland 1 County Derry SMR NGR C659350 Classification Midden Director Company Licence Number Reference Mallory and McCormick 1988, 103-114; Warner, Mallory and Baillie, 1990, 48; Mallory 1989/90, 71. Townland Caw Other Name Caw County Derry SMR NGR C24604183 Classification Bowl furnace Director Paul Bowen Company Licence Number AE/02/97 Reference Bowen 2006, 80-8. Townland Crossreagh West Other Name Cros sreagh West County Derry SMR NGR C8213 365 Classification Hearth, pits and stake or posth Director Philip MacDonald Company Licence Number AE/02/65 Reference McDonald 2002, 1-7. Townland Gortcorbies Other Name Gortcorbies County Derry SMR NGR C743259 Classification Reuse of megalithic monument Director Company Licence Number AE/02/65 Reference Smith, Pearson, and Pilcher 1971b, 453-454.	Director			Company		Licence Number 06E0085
SMR NGR C659350 Classification Midden Director Company Licence Number Reference Mallory and McCormick 1988, 103-114; Warner, Mallory and Baillie, 1990, 48; Mallory 1989/90, 71. Townland Caw Other Name Caw County Derry SMR NGR C24604183 Classification Bowl furnace Director Paul Bowen Company Licence Number AE/02/97 Reference Bowen 2006, 80-8. Townland Crossreagh West Other Name Cros sreagh West County Derry SMR NGR C8213 365 Classification Hearth, pits and stake or posth Director Philip MacDonald Company Licence Number AE/02/65 Reference McDonald 2002, 1-7. Townland Gortcorbies Other Name Gortcorbies County Derry SMR NGR C743259 Classification Reuse of megalithic monument Director Company Licence Number Mount Sandel County Derry Reference Smith, Pearson, and Pilcher 1971b, 453-454.	Reference	Eachtra Archaeological I	Projects.			
SMR NGR C659350 Classification Midden Director Company Licence Number Reference Mallory and McCormick 1988, 103-114; Warner, Mallory and Baillie, 1990, 48; Mallory 1989/90, 71. Townland Caw Other Name Caw County Derry SMR NGR C24604183 Classification Bowl furnace Director Paul Bowen Company Licence Number AE/02/97 Reference Bowen 2006, 80-8. Townland Crossreagh West Other Name Cros sreagh West County Derry SMR NGR C8213 365 Classification Hearth, pits and stake or posth Director Philip MacDonald Company Licence Number AE/02/65 Reference McDonald 2002, 1-7. Townland Gortcorbies Other Name Gortcorbies County Derry SMR NGR C743259 Classification Reuse of megalithic monument Director Company Licence Number Mount Sandel County Derry Reference Smith, Pearson, and Pilcher 1971b, 453-454.						
SMR NGR C659350 Classification Midden Director Company Licence Number Reference Mallory and McCormick 1988, 103-114; Warner, Mallory and Baillie, 1990, 48; Mallory 1989/90, 71. Townland Caw Other Name Caw County Derry SMR NGR C24604183 Classification Bowl furnace Director Paul Bowen Company Licence Number AE/02/97 Reference Bowen 2006, 80-8. Townland Crossreagh West Other Name Cros sreagh West County Derry SMR NGR C8213 365 Classification Hearth, pits and stake or posth Director Philip MacDonald Company Licence Number AE/02/65 Reference McDonald 2002, 1-7. Townland Gortcorbies Other Name Gortcorbies County Derry SMR NGR C743259 Classification Reuse of megalithic monument Director Company Licence Number Mount Sandel County Derry Reference Smith, Pearson, and Pilcher 1971b, 453-454.		_	_			
Director Company Licence Number Reference Mallory and McCormick 1988, 103-114; Warner, Mallory and Baillie, 1990, 48; Mallory 1989/90, Townland Caw Other Name Caw County Derry SMR NGR C24604183 Classification Bowl furnace Director Paul Bowen Company Licence Number AE/02/97 Reference Bowen 2006, 80-8. Townland Crossreagh West Other Name Cros sreagh West County Derry SMR NGR C8213 365 Classification Hearth, pits and stake or posth Director Philip MacDonald Company Licence Number AE/02/65 Reference McDonald 2002, 1-7. Townland Gortcorbies Other Name Gortcorbies County Derry SMR NGR C743259 Classification Reuse of megalithic monument Director Company Licence Number Reference Smith, Pearson, and Pilcher 1971b, 453-454. Townland Mount Sandel Other Name Mount Sandel County Derry SMR NGR Classification Settlement	Townland	Ballymullholland	Other Name	Ballymull	holland 1	County Derry
Reference Mallory and McCormick 1988, 103-114; Warner, Mallory and Baillie, 1990, 48; Mallory 1989/90,	SMR		NGR Co	659350	Classification	Midden
Townland Caw Other Name Caw County Derry SMR NGR C24604183 Classification Bowl furnace Director Paul Bowen Company Licence Number AE/02/97 Reference Bowen 2006, 80-8. Townland Crossreagh West Other Name Cros sreagh West County Derry SMR NGR C8213 365 Classification Hearth, pits and stake or posth Director Philip MacDonald Company Licence Number AE/02/65 Reference McDonald 2002, 1-7. Townland Gortcorbies Other Name Gortcorbies County Derry SMR NGR C743259 Classification Reuse of megalithic monument Director Company Licence Number AE/02/65 Reference Smith, Pearson, and Pilcher 1971b, 453-454. Townland Mount Sandel Other Name Mount Sandel County Derry SMR NGR C1assification Settlement	Director			Company		Licence Number
Townland Caw Other Name Caw County Derry SMR NGR C24604183 Classification Bowl furnace Director Paul Bowen Company Licence Number AE/02/97 Reference Bowen 2006, 80-8. Townland Crossreagh West Other Name Cros sreagh West County Derry SMR NGR C8213 365 Classification Hearth, pits and stake or posth Director Philip MacDonald Company Licence Number AE/02/65 Reference McDonald 2002, 1-7. Townland Gortcorbies Other Name Gortcorbies County Derry SMR NGR C743259 Classification Reuse of megalithic monument Director Company Licence Number Reference Smith, Pearson, and Pilcher 1971b, 453-454. Townland Mount Sandel Other Name Mount Sandel County Derry SMR NGR C1assification Settlement	Reference	_	1988, 103-11	4; Warner,	Mallory and Baillie,	1990, 48; Mallory 1989/90,
SMR		71.				
SMR						
Director Paul Bowen Company Licence Number AE/02/97 Reference Bowen 2006, 80-8. Townland Crossreagh West Other Name Cros sreagh West County Derry SMR NGR C8213 365 Classification Hearth, pits and stake or posth Director Philip MacDonald Company Licence Number AE/02/65 Reference McDonald 2002, 1-7. Townland Gortcorbies Other Name Gortcorbies County Derry SMR NGR C 743259 Classification Reuse of megalithic monument Director Company Licence Number Reference Smith, Pearson, and Pilcher 1971b, 453-454. Townland Mount Sandel Other Name Mount Sandel County Derry SMR NGR Classification Settlement	Townland	Caw	Other Name	Caw		County Derry
Director Paul Bowen Company Licence Number AE/02/97 Reference Bowen 2006, 80-8. Townland Crossreagh West Other Name Cros sreagh West County Derry SMR NGR C8213 365 Classification Hearth, pits and stake or posth Director Philip MacDonald Company Licence Number AE/02/65 Reference McDonald 2002, 1-7. Townland Gortcorbies Other Name Gortcorbies County Derry SMR NGR C 743259 Classification Reuse of megalithic monument Director Company Licence Number Reference Smith, Pearson, and Pilcher 1971b, 453-454. Townland Mount Sandel Other Name Mount Sandel County Derry SMR NGR Classification Settlement	SMR		NGR C	24604183	Classification	Bowl furnace
Reference Bowen 2006, 80-8. Townland Crossreagh West Other Name Cros sreagh West County Derry SMR NGR C8213 365 Classification Hearth, pits and stake or posth Director Philip MacDonald Company Licence Number AE/02/65 Reference McDonald 2002, 1-7. Townland Gortcorbies Other Name Gortcorbies County Derry SMR NGR C 743259 Classification Reuse of megalithic monument Director Company Licence Number Reference Smith, Pearson, and Pilcher 1971b, 453-454. Townland Mount Sandel Other Name Mount Sandel County Derry SMR NGR C Classification Settlement		Paul Bowen			O.M. 55.11.0.1.1.0.1	
Townland Crossreagh West Other Name Cros sreagh West County Derry SMR				- Company		
SMR						
SMR						
Director Philip MacDonald Company Licence Number AE/02/65 Reference McDonald 2002, 1-7. Townland Gortcorbies Other Name Gortcorbies County Derry SMR NGR C 743259 Classification Reuse of megalithic monument Director Company Licence Number Reference Smith, Pearson, and Pilcher 1971b, 453-454. Townland Mount Sandel Other Name Mount Sandel County Derry SMR NGR Classification Settlement	Townland	Crossreagh West	Other Name	Cros si	reagh West	County Derry
Reference McDonald 2002, 1-7. Townland Gortcorbies Other Name Gortcorbies County Derry SMR NGR C 743259 Classification Reuse of megalithic monument Director Company Licence Number Reference Smith, Pearson, and Pilcher 1971b, 453-454. Townland Mount Sandel Other Name Mount Sandel County Derry SMR NGR Classification Settlement	SMR		NGR C	8213 365	Classification	Hearth, pits and stake or posth
Townland Gortcorbies Other Name Gortcorbies County Derry SMR NGR C 743259 Classification Reuse of megalithic monument Director Company Licence Number Reference Smith, Pearson, and Pilcher 1971b, 453-454. Townland Mount Sandel Other Name Mount Sandel County Derry SMR NGR Classification Settlement	Director	Philip MacDonald		Company		Licence Number AE/02/65
SMR NGR C 743259 Classification Reuse of megalithic monument Director Company Licence Number Reference Smith, Pearson, and Pilcher 1971b, 453-454. Townland Mount Sandel Other Name Mount Sandel County Derry SMR NGR Classification Settlement	Reference	McDonald 2002, 1-7.				
SMR NGR C 743259 Classification Reuse of megalithic monument Director Company Licence Number Reference Smith, Pearson, and Pilcher 1971b, 453-454. Townland Mount Sandel Other Name Mount Sandel County Derry SMR NGR Classification Settlement						
SMR NGR C 743259 Classification Reuse of megalithic monument Director Company Licence Number Reference Smith, Pearson, and Pilcher 1971b, 453-454. Townland Mount Sandel Other Name Mount Sandel County Derry SMR NGR Classification Settlement						
Director Company Licence Number Reference Smith, Pearson, and Pilcher 1971b, 453-454. Townland Mount Sandel Other Name Mount Sandel County Derry SMR NGR Classification Settlement	Townland	Gortcorbies	Other Name	Gortcorbi	es	County Derry
Reference Smith, Pearson, and Pilcher 1971b, 453-454. Townland Mount Sandel Other Name Mount Sandel County Derry SMR Classification Settlement	SMR		NGR C	743259	Classification	Reuse of megalithic monument
Townland Mount Sandel Other Name Mount Sandel County Derry SMR Classification Settlement	Director			Company		Licence Number
SMR NGR Classification Settlement	Reference	Smith, Pearson, and Pilc	her 1971b, 453	3-454.		
SMR NGR Classification Settlement						
SMR NGR Classification Settlement						
	Townland	Mount Sandel	Other Name	Mount Sa	ndel	County Derry
Director Matt Mossop Company Licence Number 02E0201	SMR		NGR		Classification	Settlement
	Director	Matt Mossop		Company		Licence Number 02E0201

Reference	Warner and Brannon	1985, 193-198.					
	No. 11. 1	⊐ v	a:	W II 20	7 a .	D	
Fownland	Mullaboy	Other Name	Shevegore	bog, Wall 20	County	Derry	
SMR		NGR C5	332640 (Classification	Field	d wall	
Director			Company		Licen	ce Number	
Reference	Williams 1981-82, 29	0-46.					
ownland	Wattstown	Other Name	Soldier's F	Iill, Wattstown	County	Derry	
SMR		NGR N8	36203090 (Classification	Pit		
Director	Tim Stevens		Company		Licen	ce Number	AE/04/114
Reference	Stevens 2007, 78.						
Townland	Ballynacarrick	Other Name	Ballynaca	rick (ED Ballintra	County	Donegal	
MR		NGR	(Classification	Hear	rth	
Director	Fintan Walsh		Company		Licen	ce Number	04E0015
Reference	NRA database.						
					٦		
Cownland	Magheracar	Other Name	Magheraca	nr	County	Donegal	
SMR	106:11, 12, 13, 14	NGR G7	795588	Classification	Stor	e platform	
irector	Christopher Read		Company		Licen	ce Number	01E0683
Reference	Read 2003, 68-69.						
ownland	Magheracar	Other Name	Magherca		County	Donegal	
	- Tragneraear						
SMR	D.II. O :	NGR cf		Classification		ar earthwork	
Director	Billy Quinn		Company		Licen	ce Number	03E1013
Reference	Quinn 2006, 94.						
Townland	Crossnacreevy	Other Name	Crossnacre	eevv	County	Down	
				<u> </u>			, • 1
SMR		NGR J39	96 702	Classification	Occ	upational ma	terial

Director	Company Licence Number
Reference	Pearson and Pilcher 1975, 226-7.
Townland	Dundrum Other Name Dundrum County Down
SMR	NGR J405345 Classification Deposits
Director	Company Licence Number
Reference	Collins 1952, 2-26; McAulay and Watts 1961, 34.
Townland	Gransha Other Name Gransha County Down
SMR	NGR J 531769 Classification Enclosure
Director	Company Licence Number
Reference	Lynn, 1985, 81-90; Warner, Mallory and Baillie 1990, 48.
m 1 1	
Townland	Newry Other Name Ballynacraig County Down
SMR	NGR J0961 2731 Classification Deposits
Director	Company Licence Number
Reference	Sneddon 2005, 1-11.
Townland	Scrabo Other Name Scrabo County Down
SMR	NGR J 47772 Classification Structure
Director	Company Licence Number
Reference	Owens 1970, 9; Owens 1971, 11; Smith, Pearson and Pilcher 1971b, 451-2; Warner, Mallory and Baillie 1990, 48.
Townland	Tullylish Other Name Tullylish County Down
SMR	NGR Classification Ditch
Director	Company Licence Number
Reference	Ivens 1987, 55-121; Warner, Mallory and Baillie 1990, 48
Townland	Ballycullen, Oldcourt Other Name Ballycullen Site 3, Oldcourt County Dublin

SMR		NGR		Classification	Structure	
Director	Ellinor Larsson		Company	y	Licence Number	02E1473
Reference	Larsson 2006, 175-6, no. 6	51; Ó Drisce	eoil forthco	oming, 14.		
Townland	Ballyogan and Stepasid C	ther Name	Ballyoga	an and Stepaside	County Dublin	
SMR	21:1	NGR		Classification	Enclosure	
Director	Martin Reid		Compan	у	Licence Number	97E467
Reference	Reid 1998, 24.					
<i>m</i>	Camialania - Carat	WI NT	G : 1		G (D);	
Townland	Carrickmines Great C	other Name	Carrickn	nines Great	County Dublin	
SMR		NGR		Classification	House	
Director			Compan	y	Licence Number	
Reference	Ó Drisceoil forthcoming.					
Townland	Clonard or Folkstown G	other Name	Clonard	or Folkstown Great	County Dublin	
			Cronura			
SMR	E D	NGR		Classification	Hearth	0250200
Director	Emmet Byrnes	40.4 C H	Company	У	Licence Number	02E0298
Reference	Byrnes 2007b, 217-218, no	. 494, fig. II	1.36.			
Townland	Flemingtown	ther Name	Fleming	town	County Dublin	
SMR		NGR		Classification	Enclosure	
Director	Emmet Byrnes		Compan		Licence Number	02E0297
Reference	Byrnes 2007a, 219- 220, no	o. 593, fig. I		′		
Townland	Kilmashogue	ther Name	Kilmash	ogue	County Dublin	
SMR		NGR		Classification	Reuse of megalit	thic monument
Director			_			
			Compan	у	Licence Number	

Townland	Lusk	Other Name Lusk	County Dublin
SMR		NGR Centroid on Classification	Enclosure
Director		Company	Licence Number
Reference	Giacometti 2007, 36-39).	
Townland	Stepaside	Other Name Newtown Little, Stepaside	County Dublin
	Stepaside		
SMR		NGR Classification	Pit and stake or postholes
Director	Kara Ward	Company	Licence Number 05E0333
Reference	Ward and Becker 2007		
Townland	Stepaside	Other Name Newtown Little, Stepaside	County Dublin
SMR		NGR Classification	Pit and stake or postholes
Director	Kara Ward	Company	Licence Number 05E0089
Reference	Ward and Becker 2007		
Townland	Taylorsgrange	Other Name Brehon's Chair	County Dublin
SMR	22:33	NGR 0130265 Classification	Pit
Director	Rob Lynch,	Company	Licence Number 96E0091
Reference	Keeley 1988, 14-15; Ly	ynch 2000, 69-70.	
Townland	Kilsmullan	Other Name Kilsmullan	County Fermanagh
SMR		NGR H248654 Classification	Furnace
Director		Company	Licence Number
Reference	Williams 1984, 5-8; W	illiams 1989/90, 75; Warner, Mallory and Baill	ie 1990, 48.
Tarreland	Lisnaskea	Other News Lindes	Country Formonoch
Townland	Lisiiaskea	Other Name Lisdoo	County Fermanagh
SMR		NGR H363332 Classification	Stakes-holes
Director		Company	Licence Number
Reference	Brannon 1981-2, 53-59).	

Townland	Annaghcorrib Other Name Annaghcorrib, Garryduff bo	County Galway
SMR	NGR M940250 Classification	Trackway
Director	Company	Licence Number
Reference	Raftery 1990, 25; Moloney and Jennings 1993, 27-8.	
Townland	False Bay Other Name False Bay	County Galway
SMR	NGR L640450 Classification	Midden
Director	Company	Licence Number
Reference	McCormick, Gibbons, McCormac and Moore 1996, 77-84.	
Townland	Greeneenagh Other Name Greeneenagh	County Galway
SMR	NGR Centroid on Classification	Fulacht fiadh
Director	Company	Licence Number
Reference	Jones 2007, 149-157.	
Townland	Kilmurvey, Inismor Other Name Dún Aonghasa	County Galway
SMR	NGR L817097 Classification	Cliff fort
Director	Clare Cotter Company	Licence Number 92E0102
Reference	Cotter 1994, no.112; Cotter 1995a, 39-40; Cotter 1995b, 1-11; Cotter 19	996, 1-14.
Townland	Mannin Other Name Mannin 2	
Townland		County Galway
SMR	NGR L640450 Classification	County Galway Midden
SMR Director	NGR L640450 Classification Company	County Galway
SMR	NGR L640450 Classification	County Galway Midden
SMR Director	NGR L640450 Classification Company	County Galway Midden
SMR Director	NGR L640450 Classification Company McCormick, Gibbons, McCormac and Moore 1996, 77-84.	County Galway Midden
SMR Director Reference	NGR L640450 Classification Company McCormick, Gibbons, McCormac and Moore 1996, 77-84.	County Galway Midden Licence Number
SMR Director Reference Townland	NGR L640450 Classification Company McCormick, Gibbons, McCormac and Moore 1996, 77-84. Mannin Bay Other Name Mannin 1(MN1)	County Galway Midden Licence Number County Galway

Townland	Rahally Other Name	Rahally	County Galway
SMR	NGR	Classification	Hillfort
Director	Gerry Mullins	Company	Licence Number E2006
Reference	O'Sullivan 2007, 81-100 and 155-157.		
Townland	Ballyvelly Other Name	Ballyvelly	County Kerry
SMR	NGR Ce	entroid on Classification	Settlement
Director		Company	Licence Number
Reference	Unpublished Eachtra Archaeological Pr	rojects.	
Townland	Bray Other Name	Valentia Island	County Kerry
SMR	NGR V3	349758 Classification	Trackway
Director		Company	Licence Number
Reference	O'Sullivan and Sheehan 1996, 22; Brind	dley and Lanting 1998, 46.	
Townland	Bray Other Name	Valentia Island	County Kerry
SMR	NGR Ce	entroid on Classification	Trackway Licence Number
Director	O'Sullivan and Sheehan 1996, 21; Brine	Company	Licence Number
Reference	O Sumvan and Sneeman 1990, 21; Brine	uley and Lanting 1998, 46.	
Townland	Bray Other Name	Valentia Island	County Kerry
SMR	NGR V3	347755 Classification	Trackway
Director		Company	Licence Number
Reference	O'Sullivan and Sheehan 1996, 21; Brine		
Townland	Camp Other Name	Camp	County Kerry
SMR	NGR	Classification	Pit
Director	Niamh O'Callaghan	Company	Licence Number 03E1922
Reference	O'Callaghan 2007, 177-178		

<i>m</i> 1 1	Ci	laa v	C :	1	C 4 V	
Townland	Carrigeendaniel	Other Name	Carrigeend	laniei	County Kerr	y
SMR		NGR C	entroid on C	Classification	Hearths ar	nd pits
Director	Karl Brady		Company		Licence Nu	mber 00E0265
Reference	Brady 2002, 142-143.					
Townland	Cashelkeelty	Other Name	Cashelkeel	ty	County Kerr	y
SMR		NGR C	entroid on C	Classification	Stone circ	le
Director			Company		Licence Nu	mber
Reference	Lynch 1981, 66, 85.				<u> </u>	
Townland	Cloghers	Other Name	Cloghers		County Kerr	y
SMR		NGR C	entroid on C	Classification	Pit and sta	ke or postholes
Director			Company		Licence Nu	mber
Reference	Unpublished Eachtra Ar	chaeological P	rojects.			
		-				
Townland	Cloonalour	Other Name	Meadowla	nd	County Kerr	y
SMR		NGR		Classification	Pit and sta	ke or postholes
Director	Simon Ó Faoláin		Company		Licence Nu	
Reference	Ó Faoláin 2004, 224-5.		Company		Excelled 1 (d	0121115
	O I doldin 2004, 224 3.					
Townland	Coarha More, Valentia I	Other Name	Coarha Mo	ore, Valentia Islan	County Kerr	y
SMR		NGR V	379737 C	Classification	Structure	
Director	Alan Hayden	NOK V	Company	lassification	Licence Nu	mber 93E0120
	,	'Cullivan and S		5 207 9	Licence Nu	93E0120
Reference	Hayden 1994, no.120; O	Sumvan and S	эпеенан 1990	J, 371-8.		
Townland	Coolgarriv	Other Name	Coolgarriy		County Kerr	N.
	Coolguilly	1 Julei Maille	Coolgailly		County Kell	y
SMR						
DIVIK		NGR	C	Classification	Fulacht fia	

Reference	Unpublished Eachtra Archaeological Projects.	
Townland	Dromteewakeen Other Name Dromteewakeen	County Kerry
SMR	NGR V767806 Classification	Trackway
Director	Company	Licence Number
Reference	O'Sullivan and Sheehan 1996, 25, no. 41; Brindley and Lanting 1998,	47.
Townland	Fahan Other Name Dunbeg	County Kerry
SMR	NGR V342974 Classification	Ditch
Director	Company	Licence Number
Reference	Barry 1981, 295-329.	
		·
Townland	Kilmanineeh West Other Name Kilmaniheen West (Site AR	County Kerry
SMR	NGR Classification	Fulacht fiadh
Director	Graham Hull and Kate Taylor Company	Licence Number 04E0966
Reference	Hull, Taylor, Anthony, Comber, Cramp, Ford and Keys 2006, 11-15.	
Townland	Knockbrack P Knockbrack P	County Kerry
SMR	NGR Classification	Furnace
Director	Graham Hull and Kate Taylor Company	Licence Number 04E0965
Reference	Hull and Taylor 2006, 5-59.	
		<u> </u>
Townland	Knockbrack Other Name Knockbrack, Pit 3	County Kerry
SMR	NGR Classification	Furnace
Director	Graham Hull and Kate Taylor Company	Licence Number 04E0965
Reference	Hull and Taylor 2006, 5-59; NRA database.	
Townland	Knockbrack Other Name Knockbrack, Pit 5	County Kerry
		Pit
SMR	NGR Classification	FIL

Director	Graham Hull and Kate T	aylor	Company	Licence Number 04E0965
Reference	Hull, Taylor, Anthony, C	Comber, Camp	, Ford and Keys 2006, 5-59).
Townland	Lissyviggeen	Other Name	Lissyviggeen	County Kerry
SMR	67:20	<u> </u>	entroid on Classification	Deposits
Director	William O'Brien		Company	Licence Number 98E0178
Reference	O'Brien 2000a, 94-95.		1 1	
		,		
Townland	Lixnaw	Other Name	Clogher	County Kerry
SMR		NGR Q	0895 129 Classification	Kiln
Director			Company	Licence Number 04E0356
Reference	http://www.aegisarchaeo	logy.com		
Townland	Lyracrumpane	Other Name	Lyracrumpane	County Kerry
	Zyraerampane	<u> </u>		
SMR		NGR C	entroid on Classification	Fulacht fiadh
Director	D: 11 4 .: 114	1 1000 27	Company	Licence Number
Reference	Brindley, Lanting and M	ook 1990, 27.		
Townland	Reask	Other Name	Reask	County Kerry
SMR		NGR C	entroid on Classification	Settlement
Director		1,011	Oldobilion	
			Company	Licence Number
Reference			Company	
	Fanning 1981, 67-172; N 1990, 48.		Company	Licence Number
			Company	Licence Number
			Company McGovern and Lawn 1981.	Licence Number
Reference	1990, 48.	Meulengracht, Other Name	Company McGovern and Lawn 1981.	Licence Number 228.; Warner, Mallory and Baillie
Reference	1990, 48.	Meulengracht, Other Name	Company McGovern and Lawn 1981,	Licence Number 228.; Warner, Mallory and Baillie County Kerry
Townland SMR	1990, 48.	Meulengracht, Other Name	Company McGovern and Lawn 1981. Cloghermore entroid on Classification	Licence Number 228.; Warner, Mallory and Baillie County Kerry Furnace
Townland SMR Director	Tralee	Meulengracht, Other Name	Company McGovern and Lawn 1981. Cloghermore entroid on Classification	Licence Number 228.; Warner, Mallory and Baillie County Kerry Furnace
Townland SMR Director	Tralee	Meulengracht, Other Name	Company McGovern and Lawn 1981. Cloghermore entroid on Classification	Licence Number 228.; Warner, Mallory and Baillie County Kerry Furnace

Director		NGR		Classification	DOW	furnace	
D 6	Thaddius Breen		Company		Licenc	e Number	01E0955
Reference	NRA database.						
	[a	7			_		
Fownland	Corbally	Other Name	Corbally		County	Kildare	
SMR		NGR Ce	entroid on	Classification	Kiln		
Director	Redmond Tobin		Company		Liceno	e Number	01E0299
Reference	Tobin 2003, 32-37.						
Γownland	Corbally	Other Name	Corbally		County	Kildare	
SMR		NGR Ce	entroid on	Classification	Kiln		
Director	Redmond Tobin		Company		Licenc	e Number	00E0864
Reference	Tobin 2003, 32-37.						
Fownland SMR	Drinnanstown South	Other Name		cown South	Pit	Kildare	
Director	Ruth Elliott		Company		Liceno	e Number	01E0916
	Elliott 2003, 189-190.						
Reference	Emott 2003, 189-190.						
	Knockaulin	Other Name	Dún Ailin	ine P	County	Kildare	
Townland		-		nne P	County		
Townland		-			Enclo		
Fownland SMR Director Reference		NGR N s 1971, 14-15; \$	820 078 Company	Classification and Mielke 1973, 3	Enclo Liceno 88-424; Wa	osure e Number niles 1972, 1	
Fownland SMR Director Reference	Knockaulin Wailes 1970, 11; Wailes Wailes 1974, 17; Fishma	NGR N s 1971, 14-15; S an, Forbes and	820 078 Company Stuckenrath Lawn 1977,	Classification and Mielke 1973, 3, 188-288; Wailes 1	Enclo Liceno 88-424; Wa 990, 10-21	e Number niles 1972, 1 Wailes 200	
Fownland SMR Director Reference	Knockaulin Wailes 1970, 11; Wailes	NGR N s 1971, 14-15; S an, Forbes and	Company Stuckenrath Lawn 1977.	Classification and Mielke 1973, 3 , 188-288; Wailes 1	Enclo Licence 88-424; Wa 990, 10-21 County	e Number niles 1972, 1 Wailes 200	
Fownland SMR Director Reference	Knockaulin Wailes 1970, 11; Wailes Wailes 1974, 17; Fishma	NGR N s 1971, 14-15; S an, Forbes and	Company Stuckenrath Lawn 1977.	Classification and Mielke 1973, 3 , 188-288; Wailes 1 nne, Mauve Phase Classification	Enclo Licence 88-424; Wa 990, 10-21 County Enclo	e Number niles 1972, 1 Wailes 200	

Townland	Knockaulin Other Name Dún Ailinne, Rose Phase County Kildare
SMR	NGR Centroid on Classification Enclosure
Director	Company Licence Number
Reference	Wailes 2007, 13-16.
Townland	Knockaulin Other Name Dún Ailinne, White Phase County Kildare
SMR	NGR Centroid on Classification Enclosure
Director	Company Licence Number
Reference	Wailes 2007, 13.
Townland	Lullybeg/Lullymore East Other Name
SMR	NGR Classification Trackway
Director	Jane Whitaker Company Licence Number 04E1006
Reference	Whitaker 2007, 203.
Townland	Lullymore Bog
SMR	NGR faked Classification Trackway
Director	Company Licence Number
Reference	Brindley and Lanting 1998, 47.
Townland	Moyvalley Other Name Moyvalley 1 County Kildare
SMR	NGR Classification Hearth
Director	Robert O'Hara Company Licence Number 02E1088
Reference	O'Hara, R. 2003; O'Hara 2004b, 961
Townland	Narraghmore Other Name Narraghmore County Kildare
SMR	NGR Centroid on Classification Pit
Director	Company Licence Number
Reference	Fanning 1971, 15-16; Fishman, Forbes, and Lawn 1977, 223; Fanning, 1977-8, 71-2; Warner,
метегенсе	Mallory and Baillie 1990, 48.

Townland	Castleinch	Other Name Castlein	ch	County Kilkenny	
SMR		NGR	Classification	Fulacht fiadh	
Director	Paul Stevens	Company	у	Licence Number	99E0603
Reference	Stevens 2000, 139; Steve	ens 2005, 12-13, fig. 1 an	d 4.		
	F	,			
Townland	Catstown	Other Name Catstown	1	County Kilkenny	
SMR		NGR Centroid on	Classification	Fulacht fiadh	
Director		Company	у	Licence Number	
Reference	Ryan, 1976, 15; Brindley	y, Lanting and Mook 199	0, 27.		
Townland	Newrath	Other Name Newrath,	Site 34	County Kilkenny	
	rewratii		·		
SMR		NGR	Classification	Wooden hurdle	0250210
Director	Brendon Wilkins	Company	у	Licence Number	03E0319
Reference	Wilkins 2007, 61-79.				
Townland	Parksgrove	Other Name Parksgro	ve 1	County Kilkenny	
SMR		NGR	Classification	Furnace	
Director	Paul Stevens	Company		Licence Number	99E0597
Reference	Stevens 2005a, 7-31.		′		
	,				
Townland	Parksgrove	Other Name Parksgro	ve 2	County Kilkenny	
SMR		NGR	Classification	Fulacht fiadh	
Director	Paul Stevens	Company	y	Licence Number	99E0598
Reference	Stevens 2005a, 7-31, fig.	. 2, 7; plate 4.			
		_			
Townland	Parksgrove	Other Name Parksgro	ve 3	County Kilkenny	
SMR		NGR	Classification	Burnt mound	
Director					
	Paul Stevens	Company	У	Licence Number	99E0599

	Parksgrove	Other Name	Parksgrove P	County Kilkenny
SMR		NGR	Classification	Metalworking
Director			Company	Licence Number
Reference	Stevens 2005a, 7-31.			
Townland	Ballydavis	Other Name	Ballydavis	County Laois
SMR		NGR N	950250 Classification	Furnace
Director	V.J.Keeley		Company	Licence Number 95E111
Reference	Keeley 1996, 173-4, no.	173; Keeley, V	7. 1999, 25-34.	
		-		
Townland	Ballydavis	Other Name	Ballydavis	County Laois
SMR	13:26(02)	NGR	Classification	Enclosure
Director	Grace Fegan		Company	Licence Number 03E0151
Reference	Fegan 2006, 284-285, no	o. 1053; Ó Dris	sceoil unpublished	
m 1 1	D 11 1 :	la, v	D. H. L. :	
Townland	Ballydavis	Other Name		County Laois
			Classift andian	- 10
SMR		NGR	Classification	Bowl furnace
SMR Director	Ros O' Maolduin	NGR	Company	Licence Number 03E0966
	Ros O' Maolduin Ó Maoldúin 2006, 285,			
Director				
Director		no. 1054.		
Director Reference	Ó Maoldúin 2006, 285, 1	no. 1054.	Company	Licence Number 03E0966
Director Reference Townland	Ó Maoldúin 2006, 285, 1	no. 1054.	Company Barnasallagh 1	Licence Number 03E0966 County Laois
Director Reference Townland SMR	Ó Maoldúin 2006, 285, 1	Other Name	Company Barnasallagh 1 Classification Company	Licence Number 03E0966 County Laois Pit
Director Reference Townland SMR Director	Ó Maoldúin 2006, 285, 1	Other Name	Company Barnasallagh 1 Classification Company	Licence Number 03E0966 County Laois Pit
Director Reference Townland SMR Director	Ó Maoldúin 2006, 285, 1	Other Name	Company Barnasallagh 1 Classification Company	Licence Number 03E0966 County Laois Pit
Director Reference Townland SMR Director	Ó Maoldúin 2006, 285, 1	Other Name	Company Barnasallagh 1 Classification Company acy Services Ltd.	Licence Number 03E0966 County Laois Pit
Director Reference Townland SMR Director Reference	Ó Maoldúin 2006, 285, a Barnasallagh Unpublished Archaeolog	Other Name NGR gical Consultan	Company Barnasallagh 1 Classification Company acy Services Ltd.	Licence Number 03E0966 County Laois Pit Licence Number E2205

	Brindley and Lantin			
Townland	Coolfin	Other Name Coolfin 2		County Logis
	Coolini			County Laois
SMR		NGR Centroid on Cl	assification	Fulacht fiadh
Director		Company		Licence Number
Reference	Desmond 2007, 158			
Townland	Cuffsborough	Other Name Cuffsborou	gh 4	County Laois
SMR		NGR CI	assification	Bowl furnace
Director		Company		Licence Number
Reference	Desmond 2007, 127	-128 and 160.		
Townland	Cuffsborough	Other Name Cuffsborou	gh 5	County Laois
SMR			assification	Hearth, pits and stake or posth
Director		Company		Licence Number
Reference	Desmond 2007, 123			
	,			
Townland	Derrinsallagh	Other Name Derrinsallag	gh 4	County Laois
SMR		NGR CI	assification	Furnaces and kilns
		NGR Company	assification	Furnaces and kilns Licence Number E2180
Director	Desmond 2007, 128		assification	
Director	Desmond 2007, 128	Company	assification	
Director Reference		and 160; http://www.acsltd.ie.		Licence Number E2180
Director Reference Townland	Desmond 2007, 128 Derrinsallagh	and 160; http://www.acsltd.ie. Other Name Derrinsallag	gh 5	Licence Number E2180 County Laois
Director Reference Townland SMR		and 160; http://www.acsltd.ie. Other Name Derrinsallag		Licence Number E2180 County Laois Hearth, pits and stake or posth
Director Reference Townland SMR Director	Derrinsallagh	Company and 160; http://www.acsltd.ie. Other Name Derrinsallag NGR CI Company	gh 5 assification	Licence Number E2180 County Laois
SMR Director Reference Townland SMR Director Reference	Derrinsallagh	and 160; http://www.acsltd.ie. Other Name Derrinsallag	gh 5 assification	Licence Number E2180 County Laois Hearth, pits and stake or posth
Director Reference Townland SMR Director	Derrinsallagh	Company and 160; http://www.acsltd.ie. Other Name Derrinsallag NGR CI Company	gh 5 assification	Licence Number E2180 County Laois Hearth, pits and stake or posth
Director Reference Townland SMR Director	Derrinsallagh	Company and 160; http://www.acsltd.ie. Other Name Derrinsallag NGR CI Company	gh 5 lassification td.	Licence Number E2180 County Laois Hearth, pits and stake or posth

Director	Anne M. Lennon		Company	,	Lic	cence Number	E2193
Reference	Unpublished Archaeolog	gical Consultan	cy Service	s Ltd.			
Townland	Leap	Other Name	Lean 1		Count	ty Laois	
	Leup		Есар 1	Clausi'e and			
SMR	Eamonn Cotter	NGR	C	Classification		owl furnace	E2121
Director		-:1 C1t	Company		Lic	cence Number	E2131
Reference	Unpublished Archaeolog	gicai Consultano	cy Service	s Lta.			
Townland	Aughinish Island	Other Name	Aughinis	h Island	Count	ty Limerick	
SMR		NGR R2	85535	Classification	S	tone fort	
Director			Company	7	Lic	cence Number	
Reference	Kelly 1974, 21.						
m 1 1	D-II:	log v	D III		a		
Townland	Ballincurra	Other Name	Ballincui		Count		
SMR		NGR		Classification	S	tructure	
Director	Kate Tylor		Company		Lic	cence Number	02E0470
Reference	Taylor 2007a, 237-238, 1	no. 1080.					
Townland	Ballingayrour	Other Name	Ballingay	/rour	Count	ty Limerick	
SMR		NGR Ce	ntroid on	Classification	D	Pitch	
Director	Brian Halpin		Company	,	Lic	cence Number	02E0517
Reference	Halpin 2007a, 242-244,	no. 1088a, fig.	II.53.				
		-					
Townland	Ballymackeamore	Other Name	Ballymac	ekeamore	Count	ty Limerick	
SMR		NGR		Classification	F	ulacht fiadh	
Director	Brian Halpin		Company	,	Lie	cence Number	02E0526
Reference	Halpin 2007b, 247-248,	no. 1100, fig. I	I.57.				
Townland	Knockcommane	Other Name	Knookaa	mmane Site 4700.1	Count	ty Limerick	
rowmand	EMOCREOIIIIIalle	Joulet Name	KHOCKCO	mmane site 4/00.1	Coun	Limetick	

SMR		NGR					
Director			Company		Licence	Number	
Reference	Mallory unpublished, 167	7-171.					
Townland	Knockuregare	Other Name	Knockureg	gare	County L	imerick	
SMR		NGR	C	Classification	Pit		
Director	Kate Taylor		Company		Licence	Number	02E0394
Reference	Taylor 2007b, 293-297.						
Townland	Raheennamadra	Other Name	Raheennar	madra	County L	imerick	
SMR		NGR C	entroid on C	Classification	Structu	re	
Director			Company		Licence	Number	
Reference	Olsson and Kilicci 1964,	304-305.					
		1					
Townland	Corlea and Derraghan	Other Name		27. 46		ongford	
SMR	Corlea and Derraghan	·	095628	Classification	Trackw	/ay	
SMR Director		NGR N	095628 C		Trackw	vay Number	
SMR	Corlea and Derraghan Raftery 1986, 28; Raftery 52; Raftery 1995, 153;	NGR No. 1987a, 60-64	095628 C Company 4; Raftery 199	87b, 29-30, no.6	Trackw Licence 2; Raftery 1990,	Number	(s. 43-
SMR Director	Raftery 1986, 28; Raftery	NGR No. 1987a, 60-64	095628 C Company 4; Raftery 199	87b, 29-30, no.6	Trackw Licence 2; Raftery 1990,	Number	(s. 43-
SMR Director	Raftery 1986, 28; Raftery	NGR No. 1987a, 60-64	095628 C Company 4; Raftery 199	87b, 29-30, no.6	Trackw Licence 2; Raftery 1990,	Number	(s. 43-
SMR Director	Raftery 1986, 28; Raftery	NGR No. 1987a, 60-64	095628 C Company 4; Raftery 196 - 55, figs. 6-7	87b, 29-30, no.6 78; Brindley and	Licence 2; Raftery 1990, Lanting 1998,	Number	(s. 43-
SMR Director Reference	Raftery 1986, 28; Raftery 52; Raftery 1995, 153; Ra	NGR N 7 1987a, 60-64 aftery 1996, 7	095628 C Company 4; Raftery 196 - 55, figs. 6-2	87b, 29-30, no.6 78; Brindley and	Licence 2; Raftery 1990, Lanting 1998,	Number 37-46, fig	ss. 43-
SMR Director Reference	Raftery 1986, 28; Raftery 52; Raftery 1995, 153; Ra	NGR N 7 1987a, 60-64 aftery 1996, 7	095628 C Company 4; Raftery 196 - 55, figs. 6-2	87b, 29-30, no.6 78; Brindley and	Licence 2; Raftery 1990, Lanting 1998, 4	Number 37-46, fig 19-50. ongford	(s. 43-
SMR Director Reference Cownland	Raftery 1986, 28; Raftery 52; Raftery 1995, 153; Ra	NGR N 7 1987a, 60-64 aftery 1996, 7 Other Name	095628 C Company 4; Raftery 199 - 55, figs. 6-2	87b, 29-30, no.6 78; Brindley and	Trackw Licence 2; Raftery 1990, Lanting 1998, 4 County Trackw	Number 37-46, fig 19-50. ongford	gs. 43-
SMR Director Reference Cownland SMR Director	Raftery 1986, 28; Raftery 52; Raftery 1995, 153; Ra Derraghan More	NGR N 7 1987a, 60-64 aftery 1996, 7 Other Name	095628 C Company 4; Raftery 199 - 55, figs. 6-2	87b, 29-30, no.6 78; Brindley and	Trackw Licence 2; Raftery 1990, Lanting 1998, 4 County Trackw	Number 37-46, fig 19-50. ongford	s. 43-
SMR Director Reference Cownland SMR Director	Raftery 1986, 28; Raftery 52; Raftery 1995, 153; Ra Derraghan More	NGR N 7 1987a, 60-64 aftery 1996, 7 Other Name	095628 C Company 4; Raftery 199 - 55, figs. 6-2	87b, 29-30, no.6 78; Brindley and	Trackw Licence 2; Raftery 1990, Lanting 1998, 4 County Trackw	Number 37-46, fig 19-50. ongford	s. 43-
SMR Director Reference Cownland SMR Director	Raftery 1986, 28; Raftery 52; Raftery 1995, 153; Ra Derraghan More	NGR N 7 1987a, 60-64 aftery 1996, 7 Other Name	Company 4; Raftery 19: - 55, figs. 6- Derraghan Company	87b, 29-30, no.6 78; Brindley and	Trackw Licence 2; Raftery 1990, Lanting 1998, 4 County L Trackw Licence	Number 37-46, fig 19-50. ongford	ss. 43-
SMR Director Reference SMR Director Reference	Raftery 1986, 28; Raftery 52; Raftery 1995, 153; Ra Derraghan More Warner, Mallory and Bail	NGR N 7 1987a, 60-64 aftery 1996, 7 Other Name NGR lie 1990, 49.	Company 4; Raftery 196 - 55, figs. 6-2 Derraghan Company	87b, 29-30, no.6 78; Brindley and	Trackw Licence 2; Raftery 1990, Lanting 1998, 4 County L Trackw Licence	Number . 37-46, fig 19-50. ongford vay Number ongford	(s. 43-
SMR Director Cownland SMR Director Reference	Raftery 1986, 28; Raftery 52; Raftery 1995, 153; Ra Derraghan More Warner, Mallory and Bail	NGR N 7 1987a, 60-64 aftery 1996, 7 Other Name NGR lie 1990, 49.	Company 4; Raftery 196 - 55, figs. 6-7 Derraghan Company	87b, 29-30, no.6 78; Brindley and More Classification	Trackw Licence 2; Raftery 1990, Lanting 1998, 4 County L Trackw Licence County L	Number 37-46, fig 49-50. ongford vay Number ongford	(s. 43-

Townland	Derryoghil	Other Name	Derryoghi	1 1	County	Longford
SMR		NGR Ce	ntroid on	Classification	Trac	kway
Director			Company		Licen	ce Number
Reference	Raftery 1990, 22-25, fig	s. 37, 38; Rafter	ry 1996, 10°	7-115; Brindley and	Lanting 1	998, 45-67.
Townland	Derryoghil	Other Name	Derryoghi	1 18	County	Longford
	Berryogim	-			_	
SMR				Classification	_	kway
Director			Company		Licen	ce Number
Reference	Raftery 1996, 145; Brine	dley and Lanting	g 1998, 45-	67.		
Townland	Derryoghil	Other Name	Darryoghi	1.24	County	Longford
	Derryogiin	-			-	
SMR		NGR Ce	ntroid on	Classification	Trac	kway
Director			Company		Licen	ce Number
Reference	Raftery 1996, 150.					
Townland SMR Director	Derryoghil			1 34 Classification	_	Longford kway ce Number
Reference	Raftery 1996, 161; Brine	dley and Lanting	g 1998, 45-	67.		
Townland	Derryoghil	Other Name	Derryoghi	1 38	County	Longford
SMR		NGR Ce	ntroid on (Classification	Trac	kway
Director			Company		_	ce Number
Reference	Raftery 1996, 163, fig. 1		Company		Licen	
Reference	Raitely 1990, 103, 11g. 1					
Townland	Derryoghil	Other Name	Derryoghi	1 4	County	Longford
SMR		NGR Ce	ntroid on	Classification	Trac	kway
Director			Company		Licen	ce Number
Reference	Raftery 1996, 122-124,	figs. 195-196.				

Townland	Derryoghil Other Name Derryoghil 5 County Longford
SMR	NGR Centroid on Classification Wooden hurdle
Director	Company Licence Number
Reference	Raftery 1996, 125-126, fig. 198- 199; Brindley and Lanting, J.N. 1998, 45-67.
	·
Townland	Derryoghil Other Name Derryoghil Bog P County Longford
SMR	NGR Centroid on Classification Trackway
Director	Company Licence Number
Reference	Brindley and Lanting 1998, 45-67.
Townland	Edercloon Other Name EDC10 County Longford
SMR	NGR Centroid on Classification Trackway
Director	Company Licence Number
Reference	Cultural Resource and Development Services Ltd.
Townland	Edercloon Other Name EDC12 County Longford
SMR	NGR Centroid on Classification Trackway
Director	Company Licence Number
Reference	Cultural Resource and Development Services Ltd.
Townland	Edercloon Other Name EDC19 County Longford
SMR	NGR Centroid on Classification Trackway
Director	Company Licence Number
Reference	Cultural Resource and Development Services Ltd.
	2 2
Townland	Edercloon Other Name EDC1c County Longford
SMR	NGR Centroid on Classification Wooden platform
Director	Company Licence Number
Reference	Cultural Resources and Development Services Ltd.

Townland	Edercloon Other Name EDC25 County	Longford
SMR	NGR Centroid on Classification Trac	kway
Director	Company Licen	ce Number
Reference	Cultural Resource and Development Services Ltd.	
Townland	Edercloon Other Name EDC26a County	Longford
Townland	out that	Longford
SMR		kway
Director		ce Number
Reference	Cultural Resource and Development Services Ltd.	
Townland	Edercloon Other Name EDC27 County	Longford
SMR	NGR Centroid on Classification Wood	oden platform
Director	Company Licen	ce Number
Reference	Cultural Resource and Development Services Ltd.	
Townland	Edercloon Other Name EDC28 County	Longford
SMR	NGR Centroid on Classification Trac	kway
Director	Company Licen	ce Number
Reference	Cultural Resource and Development Services Ltd.	
Townland	Edercloon Other Name EDC31 County	Longford
SMR		kway
Director		ce Number
Reference		ce rumber
	Cultural resource and Development Bel vices Etc.	
Townland	Edercloon Other Name EDC34 County	Longford
SMR	NGR Centroid on Classification Wood	oden platform
Director	Company Licen	ce Number
Reference	Cultural Resource and Development Services Ltd.	

Townland	Edercloon	Other Name	EDC37	County Longford	
SMR		NGR C	entroid on Classification	Trackway	
Director			Company	Licence Number	
Reference	Cultural Resource and I	Development So	ervices Ltd.		
Townland	Edercloon	Other Name	EDC40	County Longford	
SMR		NGR C	entroid on Classification	Archaeological wood	
Director			Company	Licence Number	
Reference	Cultural Resource and I	Development Se	ervices Ltd.		
		7			
Townland	Edercloon	Other Name	e EDC44	County Longford	
SMR		NGR C	entroid on Classification	Trackway	
Director			Company	Licence Number	
Reference	Cultural Resource and I	Development So	ervices Ltd.		
Townland	Edercloon	Other Name	EDC6	County Longford	
SMR		NGR C	entroid on Classification	Trackway	
Director			Company	Licence Number	
Reference	Cultural Resource and I	Development Se	ervices Ltd.		
		Ta	DD 05	~	
Townland	Edercloon	Other Name		County Longford	_
SMR		NGR C	entroid on Classification	Trackway	
Director			Company	Licence Number	
Reference	Cultural Resource and I	Development Se	ervices Ltd.		
Townland	Edercloon	Other Name	e EDC9	County Longford	
SMR		NGR C	entroid on Classification	Wooden platform	
Director			Company	Licence Number	
	•				

Reference	Cultural Resource and D	evelopment Se	rvices Ltd.	
Townland	Edercloon	Other Name	Edercloon C	County Longford
SMR		NGR Ce	entroid on Classification	Trackway
Director			Company	Licence Number
Reference	Moore and O'Dowd 200'	7, 34-35.		
Townland	Balregan	Other Name	Balregan	County Louth
SMR		NGR	Classification	Pit and stake or postholes
Director			Company	Licence Number
Reference	Roycroft, 2006, 9.		^ * [
		-		
Townland	Balriggan	Other Name	Balriggan	County Louth
SMR		NGR	Classification	Kiln
Director			Company	Licence Number
Reference	Roycroft 2006, 9.			
Townland	Balriggan	Other Name	Balriggan	County Louth
SMR		NGR	Classification	Structure
Director			Company	Licence Number
Reference	Roycroft 2006, 9.			
	E	7		
Townland	Dundalk	Other Name	Marshes Upper, Area 16	County Louth
SMR		NGR	Classification	Stack furnace
Director	Matt Mossop		Company	Licence Number 02E0201
Reference	Mossop 2004a, 375-378	; Mossop 2004	c, 379-380.	
Townland	Dundalk	Other Name	Marshes Upper, Area 16	County Louth
SMR		NGR	Classification	Stack furnace
~			Camballeuron	~

Director	Matt Mossop		Company	Licence Number 02E0008
Reference	Mossop 2004a, 375-3	78; Mossop 200	4c, 379-380.	
Townland	Dundalk	Other Name	Marshes Upper, Area 17	County Louth
SMR		NGR	Classification	Kiln
Director	Matt Mossop		Company	Licence Number 02E0200
Reference	Mossop 2004a, 375-3	78; Mossop 200	4d, 380.	
Fownland	Dundalk	Other Name	e Marshes Upper, Area 17	County Louth
SMR		NGR	Classification	Kiln
Director	Matt Mossop		Company	Licence Number 02E0008
Reference	Mossop 2004a, 375-3	78; Mossop 200	4d, 380.	
D	Dundalla		. M. 1. IV. A. 17	Compte T. d
Townland	Dundalk		Marshes Upper, Area 17	County Louth
SMR		NGR	Classification	Pit and stake or postholes
Director	Matt Mossop		Company	Licence Number 02E0200
Reference	Mossop 2004a, 375-3	78; Mossop 200	4d, 380.	
Fownland	Dundalk	Other Name	e Marshes Upper, Area 17	County Louth
SMR		NGR	Classification	Enclosure
Director	Matt Mossop	<u> </u>	Company	Licence Number 02E0200
Reference	Mossop 2004d, 380.			
Fala d	Dundalk	Other News	e Marshes Upper, Area 17	County Louth
Townland	Dulidaik			
MR		NGR	Classification	Pit and stake or postholes
Director	Matt Mossop	50.16	Company	Licence Number 02E0008
Reference	Mossop 2004a, 375-3	78; Mossop 200	4d, 380.	
Fownland	Dundalk	Other Name	e Marshes Upper, Area 17 P	County Louth
	L.			

SMR		NGR		Classification	Hearth, pits and st	ake or posth
Director			Company		Licence Number	
Reference	Mossop 2004d, 380.					
Townland	Dundalk	Other Name	Marshas 1	Upper, Area 8	Country I outh	
	Dundark	<u> </u>			County Louth	
SMR		NGR	1	Classification	Hearth	
Director	Matt Mossop		Company		Licence Number	02E0008
Reference	Mossop 2004a, 375-378	, Mossop 2004	4b, 378.			
Townland	Dundalk	Other Name	e Marshes	Upper, Area 8	County Louth	
SMR		NGR		Classification	Hearth	
Director	Robert O'Hara		Company			02E0234
Reference	Mossop 2004a, 375-378:	· Mosson 200			Zicence i vaniser	
Kererence	110330р 2004а, 373 370	, 1410330p 200-	40, 370.			
Townland	Dundalk	Other Name	e Marshes	Upper, Area 9	County Louth	
SMR		NGR		Classification	Hearth	
Director	Matt Mossop		Company		Licence Number	02E0008
Reference	Mossop 2004a, 375-378.			<u> </u>		
Townland	Marshes Upper	Other Name	e Marshes	Upper	County Louth	
SMR		NGR J	060048	Classification	Pit	
Director			Company		Licence Number	
Director Reference	Gosling 1989/90, 76.		Company		Licence Number	
	Gosling 1989/90, 76.		Company		Licence Number	
					Licence Number	
	Gosling 1989/90, 76. Millockstown	Other Name			Licence Number County Louth	
Reference		<u> </u>	e Millockst			
Reference Townland		<u> </u>	e Millockst	cown Classification	County Louth	

Townland	Tullyallen	Other Name	Tullyallen	County Louth
SMR		NGR	Classification	Kiln
Director	Stephen J. Linnane		Company	Licence Number 02E0728
Reference	Linnane 2007, 269-270.		·	
		_		
Townland	Waterunder	Other Name	Mell	County Louth
SMR		NGR	Classification	Enclosure
Director	Melanie McQuade		Company	Licence Number 04E1687
Reference	McQuade 2005, 31-66.			
Townland	Lack West	Other Name	Lasla Wast	County Mayo
	Lack West	.		
SMR		NGR Ce	entroid on Classification	Fulacht fiadh
Director			Company	Licence Number
Reference	Buckley and Lawless 198	38, 23-25; Brir	ndley, Lanting and Mook 1990	0, 27.
Townland	Lislackagh	Other Name	Lislackagh	County Mayo
Townland SMR	Lislackagh 71:42	.	Lislackagh entroid on Classification	County Mayo House
		.		
SMR		NGR Ce	entroid on Classification	House
SMR Director	71:42	NGR Ce	entroid on Classification	House
SMR Director	71:42 Walsh 1993, 48; Walsh 1	NGR Ce	entroid on Classification	House
SMR Director	71:42	NGR Ce	entroid on Classification Company	House
SMR Director Reference	71:42 Walsh 1993, 48; Walsh 1	NGR Ce	entroid on Classification Company	House Licence Number
SMR Director Reference Townland	71:42 Walsh 1993, 48; Walsh 1	NGR Ce	entroid on Classification Company Tonybaun	House Licence Number County Mayo
SMR Director Reference Townland SMR	71:42 Walsh 1993, 48; Walsh 1 Tonybaun	NGR Ce	Company Tonybaun Classification Classification	House Licence Number County Mayo Furnace
SMR Director Reference Townland SMR Director	71:42 Walsh 1993, 48; Walsh 1 Tonybaun Joanna Nolan	NGR Ce	Company Tonybaun Classification Classification	House Licence Number County Mayo Furnace
SMR Director Reference Townland SMR Director Reference	71:42 Walsh 1993, 48; Walsh 1 Tonybaun Joanna Nolan Nolan 2006, 89-101.	NGR Ce	Company Tonybaun Classification Classification Classification	House Licence Number County Mayo Furnace Licence Number 03E0139
SMR Director Reference Townland SMR Director Reference	71:42 Walsh 1993, 48; Walsh 1 Tonybaun Joanna Nolan	NGR Ce	Company Classification Company Classification Company Ardsallagh 2	House Licence Number County Mayo Furnace Licence Number 03E0139 County Meath
SMR Director Reference Townland SMR Director Reference Townland	71:42 Walsh 1993, 48; Walsh 1 Tonybaun Joanna Nolan Nolan 2006, 89-101.	NGR Ce	Company Classification Company Classification Company Ardsallagh 2 Classification	House Licence Number County Mayo Furnace Licence Number 03E0139 County Meath Ringditch
SMR Director Reference Townland SMR Director Reference	71:42 Walsh 1993, 48; Walsh 1 Tonybaun Joanna Nolan Nolan 2006, 89-101.	NGR Ce	Company Classification Company Classification Company Ardsallagh 2	House Licence Number County Mayo Furnace Licence Number 03E0139 County Meath

Townland	Baltrasna	Other Name	Baltrasna		County Meath	
SMR		NGR	(Classification	Pit	
Director	Donal Fallon		Company		Licence Number	03E1354 ext
Reference	Fitzgerald, 2006, 131; Fa	allon 2007, 287	-288.			
Townland	Castleboy	Other Name	Rath na R	íogh, Tara	County Meath	
SMR	31:33	NGR		Classification	Furnace	
Director	Helen Roche		Company		Licence Number	97E0300
Reference	Roche 1998, 139; Roche	, 1999, 18-30;		2, 19-82.		
Townland	Castleboy	Other Name	Rath na R	íogh, Tara	County Meath	
SMR	31:33	NGR	(Classification	Enclosure	
Director	Helen Roche		Company		Licence Number	97E0300
Reference	Roche 1998, 139; Roche	1999, 18-30; I	Roche 2002	, 19-82.		
Torrelond	Castleboy	Odlass Nassa	D-41641-	- C	Country Marth	
Townland	Castleboy			e Synods, Tara.	County Meath	
SMR		NGR	(Classification	Enclosure	
Director			Company		Licence Number	
Director Reference	Waddell 1998b, 330.		Company		Licence Number	
	Waddell 1998b, 330.		Company		Licence Number	
	Waddell 1998b, 330. Castletown Kilberry	Other Name		n Kilberry	Licence Number County Meath	
Reference		<u> </u>	Castletow	<u> </u>	County Meath	
Reference		<u> </u>	Castletow	n Kilberry		aterial
Townland SMR		<u> </u>	Castletow 8763 729	<u> </u>	County Meath Occupational m	aterial
Townland SMR Director	Castletown Kilberry	<u> </u>	Castletow 8763 729	<u> </u>	County Meath Occupational m	aterial
Townland SMR Director	Castletown Kilberry	<u> </u>	Castletow 8763 729	<u> </u>	County Meath Occupational m	aterial
Townland SMR Director	Castletown Kilberry	<u> </u>	Castletow 8763 729	Classification	County Meath Occupational m	aterial
Townland SMR Director Reference	Castletown Kilberry Moore 1989, 21-29.	NGR N	Castletow 8763 729 (Company	Classification	County Meath Occupational m Licence Number	aterial
Townland SMR Director Reference	Castletown Kilberry Moore 1989, 21-29.	NGR N	Castletow 8763 729 (Company	Classification	County Meath Occupational m Licence Number County Meath	aterial

Townland	Claristown Other Name	Claristown 3	County Meath
SMR	NGR	Classification	Hearth
Director	Ian Russell	Company	Licence Number 01E0040
Reference	Russell 2003c, 289.		
Townland	Claristown Other Name	Claristown 4	County Meath
SMR	NGR	Classification	Pit
Director	Ian Russell	Company	Licence Number 01E0382
Reference	Russell 2003d, 289.		
Townland	Colp West Other Name	Colp West	County Meath
	NGR		Settlement
SMR Director		Classification	Licence Number 99E0472 ext
Reference	Linda Clarke and Donald Murphy Clarke 2003a, 290-292; http://www.acs		Licence Number 99E0472 ext
Kelefelice	Clarke 2003a, 290-292, http://www.acs	itu.ie.	
Townland	Colp West Other Name	Colp West	County Meath
SMR	NGR	Classification	Fulacht fiadh
Director	Linda Clarke	Company	Licence Number 01E0931
Reference	Clarke 2003b, 292-293.		
Townland	Cookstown Other Name	Cookstown	County Meath
SMR	NGR	Classification	Ringditch
Director	Richard Clutterbuck	Company	Licence Number 03E1252 ext
Reference	FitzGerald 2006, 29-42; Clutterbuck 20	007, 300-302; http://www.crds.i	2.
Townland	Hardwood Other Name	Hardwood 3	County Meath
SMR	NGR	Classification	Hearth Linear Number (02F1141
Director	Deidre Murphy	Company	Licence Number 02E1141
Reference	Murphy 2004a, 413-414; Murphy 2004	a.	

Reference Fitzgerald 2006, 29-42; O'Connor 2007, 316. Townland Johnstown Other Name Johnstown 1 County Meath SMR NGR Classification Enclosure Director Linda Clarke Company Licence Number 02E0462 Reference Clarke 2004. Townland Johnstowne Other Name Johnstown 3 County Meath SMR NGR Classification Bowl furnace Director Robert O'Hara Company Licence Number 02E1094 Reference O'Hara, 2003; O'Hara 2004a, 416-417. Townland Killegland/Ballybin Other Name Killegland/Ballybin, Site 22 County Meath SMR NGR Centroid on Classification Kiln	Director David J. O'Connor Company Licence Number 03E1526 ext Reference Fitzgerald 2006, 29-42; O'Connor 2007, 316. Townland Johnstown Other Name Johnstown 1 County Meath SMR NGR Classification Enclosure Director Linda Clarke Company Licence Number 02E0462 Reference Clarke 2004. Townland Johnstowne Other Name Johnstown 3 County Meath SMR NGR Classification Bowl furnace Director Robert O'Hara Company Licence Number 02E1094 Reference O'Hara, 2003; O'Hara 2004a, 416-417.	Townland	Harlockstown	Other Name	Harlocks	town 19	County	Meath	
Reference Fitzgerald 2006, 29-42; O'Connor 2007, 316. Townland Johnstown Other Name Johnstown 1 County Meath SMR NGR Classification Enclosure Director Linda Clarke Company Licence Number 02E0462 Reference Clarke 2004. Townland Johnstowne Other Name Johnstown 3 County Meath SMR NGR Classification Bowl furnace Director Robert O'Hara Company Licence Number 02E1094 Reference O'Hara, 2003; O'Hara 2004a, 416-417. Townland Killegland/Ballybin Other Name Killegland/Ballybin, Site 22 County Meath SMR NGR Centroid on Classification Kiln	Reference Fitzgerald 2006, 29-42; O'Connor 2007, 316. Townland Johnstown Other Name Johnstown 1 County Meath SMR NGR Classification Enclosure Linda Clarke Company Licence Number 02E0462 Reference Clarke 2004. Townland Johnstowne Other Name Johnstown 3 County Meath SMR NGR Classification Bowl furnace Director Robert O'Hara Company Licence Number 02E1094 Reference O'Hara, 2003; O'Hara 2004a, 416-417. Townland Killegland/Ballybin Other Name Killegland/Ballybin, Site 22 County Meath SMR NGR Centroid on Classification Kiln Director Laurence McGowan Company Licence Number 03E1327	SMR		NGR		Classification	Meta	alworking	
Townland Johnstown Other Name Johnstown 1 County Meath SMR NGR Classification Enclosure Director Linda Clarke Company Licence Number 02E0462 Reference Clarke 2004. Townland Johnstowne Other Name Johnstown 3 County Meath SMR NGR Classification Bowl furnace Director Robert O'Hara Company Licence Number 02E1094 Reference O'Hara, 2003; O'Hara 2004a, 416-417. Townland Killegland/Ballybin Other Name Killegland/Ballybin, Site 22 County Meath SMR NGR Centroid on Classification Kiln	Townland Johnstown Other Name Johnstown 1 County Meath SMR NGR Classification Enclosure Director Linda Clarke Company Licence Number 02E0462 Reference Clarke 2004. Townland Johnstowne Other Name Johnstown 3 County Meath SMR NGR Classification Bowl furnace Director Robert O'Hara Company Licence Number 02E1094 Reference O'Hara, 2003; O'Hara 2004a, 416-417. Townland Killegland/Ballybin Other Name Killegland/Ballybin, Site 22 County Meath SMR NGR Centroid on Classification Kiln Director Laurence McGowan Company Licence Number 03E1327	Director	David J. O'Connor		Company	,	Licen	ce Number	03E1526 ext
SMR NGR Classification Enclosure Director Linda Clarke Company Licence Number 02E0462 Reference Clarke 2004. Townland Johnstowne Other Name Johnstown 3 County Meath SMR NGR Classification Bowl furnace Director Robert O'Hara Company Licence Number 02E1094 Reference O'Hara, 2003; O'Hara 2004a, 416-417. Townland Killegland/Ballybin Other Name Killegland/Ballybin, Site 22 County Meath SMR NGR Centroid on Classification Kiln	SMR	Reference	Fitzgerald 2006, 29-42;	O'Connor 2007	', 316.				
SMR NGR Classification Enclosure Director Linda Clarke Company Licence Number 02E0462 Reference Clarke 2004. Townland Johnstowne Other Name Johnstown 3 County Meath SMR NGR Classification Bowl furnace Director Robert O'Hara Company Licence Number 02E1094 Reference O'Hara, 2003; O'Hara 2004a, 416-417. Townland Killegland/Ballybin Other Name Killegland/Ballybin, Site 22 County Meath SMR NGR Centroid on Classification Kiln	SMR								
SMR NGR Classification Enclosure Director Linda Clarke Company Licence Number 02E0462 Reference Clarke 2004. Townland Johnstowne Other Name Johnstown 3 County Meath SMR NGR Classification Bowl furnace Director Robert O'Hara Company Licence Number 02E1094 Reference O'Hara, 2003; O'Hara 2004a, 416-417. Townland Killegland/Ballybin Other Name Killegland/Ballybin, Site 22 County Meath SMR NGR Centroid on Classification Kiln	SMR		Tr	I a			a	26.4	
Director Linda Clarke Company Licence Number 02E0462 Reference Clarke 2004. Townland Johnstowne Other Name Johnstown 3 County Meath SMR NGR Classification Bowl furnace Director Robert O'Hara Company Licence Number 02E1094 Reference O'Hara, 2003; O'Hara 2004a, 416-417. Townland Killegland/Ballybin Other Name Killegland/Ballybin, Site 22 County Meath SMR NGR Centroid on Classification Kiln	Director Linda Clarke Company Licence Number 02E0462 Reference Clarke 2004. Townland Johnstowne Other Name Johnstown 3 County Meath SMR NGR Classification Bowl furnace Director Robert O'Hara Company Licence Number 02E1094 Reference O'Hara, 2003; O'Hara 2004a, 416-417. Townland Killegland/Ballybin Other Name Killegland/Ballybin, Site 22 County Meath SMR NGR Centroid on Classification Kiln Director Laurence McGowan Company Licence Number 03E1327	Townland	Johnstown	Other Name	Johnstow	n 1	County	Meath	
Reference Clarke 2004. Townland Johnstowne Other Name Johnstown 3 County Meath SMR NGR Classification Bowl furnace Director Robert O'Hara Company Licence Number 02E1094 Reference O'Hara, 2003; O'Hara 2004a, 416-417. Townland Killegland/Ballybin Other Name Killegland/Ballybin, Site 22 County Meath SMR NGR Centroid on Classification Kiln	Reference Clarke 2004. Townland Johnstowne Other Name Johnstown 3 County Meath SMR NGR Classification Bowl furnace Director Robert O'Hara Company Licence Number 02E1094 Reference O'Hara, 2003; O'Hara 2004a, 416-417. Townland Killegland/Ballybin Other Name Killegland/Ballybin, Site 22 County Meath SMR NGR Centroid on Classification Kiln Director Laurence McGowan Company Licence Number 03E1327	SMR		NGR		Classification	Encl	osure	
Townland Johnstowne Other Name Johnstown 3 County Meath SMR NGR Classification Bowl furnace Director Robert O'Hara Company Licence Number 02E1094 Reference O'Hara, 2003; O'Hara 2004a, 416-417. Townland Killegland/Ballybin Other Name Killegland/Ballybin, Site 22 County Meath SMR NGR Centroid on Classification Kiln	Townland Johnstowne Other Name Johnstown 3 County Meath SMR NGR Classification Bowl furnace Director Robert O'Hara Company Licence Number 02E1094 Reference O'Hara, 2003; O'Hara 2004a, 416-417. Townland Killegland/Ballybin Other Name Killegland/Ballybin, Site 22 County Meath SMR NGR Centroid on Classification Kiln Director Laurence McGowan Company Licence Number 03E1327	Director	Linda Clarke		Company		Licen	ce Number	02E0462
SMR NGR Classification Bowl furnace Director Robert O'Hara Company Licence Number 02E1094 Reference O'Hara, 2003; O'Hara 2004a, 416-417. Townland Killegland/Ballybin Other Name Killegland/Ballybin, Site 22 County Meath SMR NGR Centroid on Classification Kiln	SMR	Reference	Clarke 2004.						
SMR NGR Classification Bowl furnace Director Robert O'Hara Company Licence Number 02E1094 Reference O'Hara, 2003; O'Hara 2004a, 416-417. Townland Killegland/Ballybin Other Name Killegland/Ballybin, Site 22 County Meath SMR NGR Centroid on Classification Kiln	SMR								
SMR NGR Classification Bowl furnace Director Robert O'Hara Company Licence Number 02E1094 Reference O'Hara, 2003; O'Hara 2004a, 416-417. Townland Killegland/Ballybin Other Name Killegland/Ballybin, Site 22 County Meath SMR NGR Centroid on Classification Kiln	SMR	Tarreland	Lahnstayına	Other News	Lohnstorr	2	Communication	Mooth	
Director Robert O'Hara Company Licence Number 02E1094 Reference O'Hara, 2003; O'Hara 2004a, 416-417. Townland Killegland/Ballybin Other Name Killegland/Ballybin, Site 22 County Meath SMR NGR Centroid on Classification Kiln	Director Robert O'Hara Company Licence Number 02E1094 Reference O'Hara, 2003; O'Hara 2004a, 416-417. Townland Killegland/Ballybin Other Name Killegland/Ballybin, Site 22 County Meath SMR NGR Centroid on Classification Kiln Director Laurence McGowan Company Licence Number 03E1327		Johnstowne	.					
Reference O'Hara, 2003; O'Hara 2004a, 416-417. Townland Killegland/Ballybin Other Name Killegland/Ballybin, Site 22 County Meath SMR NGR Centroid on Classification Kiln	Reference O'Hara, 2003; O'Hara 2004a, 416-417. Townland Killegland/Ballybin Other Name Killegland/Ballybin, Site 22 County Meath SMR NGR Centroid on Classification Kiln Director Laurence McGowan Company Licence Number 03E1327			NGR		-	_		
Townland Killegland/Ballybin Other Name Killegland/Ballybin, Site 22 County Meath SMR	Townland Killegland/Ballybin Other Name Killegland/Ballybin, Site 22 County Meath SMR NGR Centroid on Classification Kiln Director Laurence McGowan Company Licence Number 03E1327	Director			Company	,	Licen	ce Number	02E1094
SMR NGR Centroid on Classification Kiln	SMR NGR Centroid on Classification Kiln Director Laurence McGowan Company Licence Number 03E1327	Reference	O'Hara, 2003; O'Hara 20	04a, 416-417.					
SMR NGR Centroid on Classification Kiln	SMR NGR Centroid on Classification Kiln Director Laurence McGowan Company Licence Number 03E1327								
SMR NGR Centroid on Classification Kiln	SMR NGR Centroid on Classification Kiln Director Laurence McGowan Company Licence Number 03E1327	Townland	Killegland/Ballybin	Other Name	Killeglan	d/Ballybin Site 22	County	Meath	
	Director Laurence McGowan Company Licence Number 03E1327								
D1 / 1				NGK Ce			_		0251227
	Reference FitzGerald 2006, 131; McGowan 2007, 320.			G 2007			Licen	ce Number	03E1327
Reference FitzGerald 2006, 131; McGowan 2007, 320.		Reference	FitzGerald 2006, 131; M	cGowan 2007,	320.				
Townland Kilsharvan Other Name Kilsharvan 16 County Meath		Townland	Kilsharvan	Other Name	Kilsharva	nn 16	County	Meath	
SMR NGR Classification Pit	Townland Kilsharvan Other Name Kilsharvan 16 County Meath	SMR		NGR		Classification	Pit		
			Ian Russell		Company	,	Licen	ce Number	01E0191
	SMR NGR Classification Pit	Reference	Russell 2003a, 308; Russ	sell 2003g, 18.					
Reference Russell 2003a, 308; Russell 2003g, 18.	SMR NGR Classification Pit Director Ian Russell Company Licence Number 01E0191								
Reference Russell 2003a, 308; Russell 2003g, 18.	SMR NGR Classification Pit Director Ian Russell Company Licence Number 01E0191								
Reference Russell 2003a, 308; Russell 2003g, 18.	SMR NGR Classification Pit Director Ian Russell Company Licence Number 01E0191	Townland	Kilsharvan	Other Name	Kilsharva	nn 4	County	Meath	
	SMR NGR Classification Pit Director Ian Russell Company Licence Number 01E0191 Reference Russell 2003a, 308; Russell 2003g, 18.	SMR		NGR		Classification	Pit		
Townland Kilsharvan Other Name Kilsharvan 4 County Meath	SMR NGR Classification Pit Director Ian Russell Company Licence Number 01E0191 Reference Russell 2003a, 308; Russell 2003g, 18. Townland Kilsharvan Other Name Kilsharvan 4 County Meath	Director	Ian Russell		Company	,	Licen	ce Number	01E0179
				7					
Townland Kilsharvan Other Name Kilsharvan 16 County Meath		Townland	Kilsharvan	Other Name	Kilsharva	nn 16	County	Meath	
Townland Kilsharvan Other Name Kilsharvan 16 County Meath		Townland	Kilsharvan	Other Name	Kilsharva	nn 16	County	Meath	
SMR NGR Classification Pit	Townland Kilsharvan Other Name Kilsharvan 16 County Meath	SMR		NGR		Classification	Pit		
SMR NGR Classification Pit	Townland Kilsharvan Other Name Kilsharvan 16 County Meath	SMR		NGR		Classification	Pit		
SMR NGR Classification Pit	Townland Kilsharvan Other Name Kilsharvan 16 County Meath	SMR		NGR		Classification	Pit		
SMR NGR Classification Pit	Townland Kilsharvan Other Name Kilsharvan 16 County Meath	SMR		NGR		Classification	Pit		
SMR NGR Classification Pit	Townland Kilsharvan Other Name Kilsharvan 16 County Meath	SMR		NGR		Classification	Pit		
	Townland Kilsharvan Other Name Kilsharvan 16 County Meath			.					
	Townland Kilsharvan Other Name Kilsharvan 16 County Meath			.					
CMD Classification Dis	Townland Kilsharvan Other Name Kilsharvan 16 County Meath	CMD		NCD		Classification	Die		
SMR NGR Classification Pit	Townland Kilsharvan Other Name Kilsharvan 16 County Meath	SMR		NGR		Classification	Pit		
SMR NGR Classification Pit	Townland Kilsharvan Other Name Kilsharvan 16 County Meath	SMR		NGR		Classification	Pit		
SMR Classification Pit	Townland Kilsharvan Other Name Kilsharvan 16 County Meath	SMR		NGR		Classification	Pit		
SMR Classification Pit	Townland Kilsharvan Other Name Kilsharvan 16 County Meath	SMR		NGR		Classification	Pit		
SMR NGR Classification Pit		SMR		NGR		Classification	Pit		
			Ian Russell			_		ce Number	01E0191
Director Ian Russell Company Licence Number 01E0191		Director	Ian Russell		Company		Licen	ce Number	01E0191
	SMR NGR Classification Pit	Reference	Russell 2003a, 308; Russ	sell 2003g, 18.			-		
Reference Russell 2003a, 308; Russell 2003g, 18.	SMR NGR Classification Pit Director Ian Russell Company Licence Number 01E0191								
Reference Russell 2003a, 308; Russell 2003g, 18.	SMR NGR Classification Pit Director Ian Russell Company Licence Number 01E0191								
Reference Russell 2003a, 308; Russell 2003g, 18.	SMR NGR Classification Pit Director Ian Russell Company Licence Number 01E0191	Townland	Kilsharvan	Other Name	Kilsharva	nn 4	County	Meath	
	SMR NGR Classification Pit Director Ian Russell Company Licence Number 01E0191 Reference Russell 2003a, 308; Russell 2003g, 18.			.					
Townland Kilsharvan Other Name Kilsharvan 4 County Meath	SMR NGR Classification Pit Director Ian Russell Company Licence Number 01E0191 Reference Russell 2003a, 308; Russell 2003g, 18. Townland Kilsharvan Other Name Kilsharvan 4 County Meath	SMR		NGR		Classification	Pit		
Townland Kilsharvan Other Name Kilsharvan 4 County Meath SMR Classification Pit	SMR NGR Classification Pit Director Ian Russell Company Licence Number 01E0191 Reference Russell 2003a, 308; Russell 2003g, 18. Townland Kilsharvan Other Name Kilsharvan 4 County Meath SMR NGR Classification Pit	Director	Ian Russell		Company	,	Licen	ce Number	01E0179

Reference	Russell 2003e, 305.						
	lane e	ī					
Townland	Kilsharvan	Other Name	Kilsharva	n 5	County	Meath	
SMR		NGR		Classification	Pit		
Director	Ian Russell		Company		Licen	ce Number	01E0180
Reference	Russell 2003f, 305.						
Townland	Knowth	Other Name	Knowth		County	Meath	
SMR		·		Classification		alworking	
Director		NOK IV	Company	Classification	_	ce Number	
Reference	Burleigh, Hewson and M	leeks 1976, 33,			Licen	ec rumber	
Townland	Lagavooreen	Other Name	Lagavoor	een, Site 17	County	Meath	
SMR		NGR		Classification	Pit		
Director	Donald Murphy and Line	da Clarke	Company		Licen	ce Number	01E0397
Reference	Clarke and Murphy 2002	2, 18-22; Murp	hy and Cla	ke 2003, 309-311; S	Stafford 20	03, 309.	
	le .	I a		g: 15	~ .		
Townland	Lagavooreen	Other Name	Lagavoor	een, Site 17	County	Meath	
SMR		NGR		Classification	Pit		
Director	Emmet Stafford		Company			ce Number	01E0396
Reference	Clarke and Murphy 2002	2, 18-22; Murp	hy and Clar	ke 2003, 309-311; S	Stafford 20	03, 309.	
Townland	Lismullin	Other Name	Lismullin		County	Meath	
SMR		\ 		Classification		losure	
Director			Company	Classification	_	ce Number	
Reference	O'Connell 2007a, 10-13;	O'Connell 200		http://www.acsltd.ie			
			-,,	£			
Townland	Monknewtown	Other Name	Monknew	vtown	County	Meath	
SMR		NGR Ce	entroid on	Classification	Hear	rth	

Director			Company		Licen	ce Number	
Reference	Smith, Pearson and Pilch	ner 1974, 269-2	76.				
Townland	Moynagh Lough	Other Name	Moynagh I	Lough	County	Meath	
SMR		NGR	C	Classification	Crar	nóg	
Director			Company		Licen	ce Number	
Reference	Bradley 1985-6, 79-92; I	Bradley 1991, 5	5-26; Bradle	y 1996, 69-70; Brad	dley 1997,	50-61.	
Townland	Muckerstown	Other Name			County	Meath	
SMR Director	Caitríona Moore	NGR		Classification	Pit	aa Numban	03E1331
Reference	FitzGerald 2006, 29-42.		Company		Licen	ce Number	03E1331
Kererence	1 HzGeraid 2000, 27-42.						
Townland SMR Director Reference	Newgrange Smith, Pearson and Pilch		ntroid on C	Classification	_	Meath se of megaliti ce Number	nic monument
Townland	Ninch/Laytown	Other Name	Ninch/Lay	town	County	Meath	
SMR	28:25	NGR Ce		Classification	Encl	losure	
Director	Martin Reid		Company		Licen	ce Number	98E0501
Reference	Reid 2000, 242.						
Townland SMR Director Reference	Raffin 11.41 Newman 1991, 48; Newr 52; Newman 1994, no.18	NGR N8	Company Newman 19	Classification 93a, 20-23; Newma		ce Number	1993c,
Townland	Rath	Other Name	Rath, Site	27	County	Meath	

SMR		NGR		Classification	Meta	alworking	
Director	Holger Schweitzer		Company		Licen	ce Number	03E1214 ext
Reference	FitzGerald 2006, 29-42	Schweitzer 200	07, 336.				
Townland	Rossan	Other Name	Rossan 1		County	Meath	
SMR	check	NGR		Classification	Pit		
Director	Eoin Corcoran		Company		Licen	ce Number	02E0866
Reference	Corcoran 2004 (digital	сору)					
Townland	Rossan	7 Odb No	D (Mandh	
	Rossan	Other Name			County	Meath	
SMR		NGR		Classification	_	l furnace	
Director	Deirdre Murphy		Company		Licen	ce Number	02E1068
Reference	Murphy 2004b.						
Townland	Shallon	Other Name	Shallon 1		County	Meath	
SMR		NGR		Classification	Meta	alworking	
Director	Ian Russell		Company		Licen	ce Number	01E0195
Reference	Russell 2003h, 334; Ste	vens 2005, 23.					
		_			_		
Townland	Stamullin	Other Name	Stamullin	1	County	Meath	
SMR		NGR Ce	entroid on	Classification	Encl	osure	
Director			Company		Licen	ce Number	
Reference	Ní Lionáin 2007, 18-21						
	m t	7			1	. .	
Townland	Teltown	Other Name	Knockans	S	County	Meath	
SMR		NGR		Classification	Line	ar earthwork	
Director	John Waddell and Made	eline O'Brien	Company		Licen	ce Number	97E0301
Reference	Waddell 1998a, 143; W	addell 2000, 16	55; Eogan 2	006, 16-29 .			

Townland	Aghareagh West,	Other Name The Black Pig's Dyke, The	County Monaghan
SMR		NGR H51 17 Classification	Linear earthwork
Director		Company	Licence Number
Reference	Walsh 1987, 5-11.		
Townland	Monanny	Other Name Monanny 1	County Monaghan
SMR		NGR Classification	Pit
Director	Ed Danaher	Company	Licence Number 02E1033
Reference	Walsh 2006, 7-17 and	129-130.	
		_	
Townland	Monanny	Other Name Monanny 1	County Monaghan
SMR		NGR Classification	Pit
Director	Fintan Walsh	Company	Licence Number 03E0888
Reference	Walsh 2006, 7-17 and	129-130.	
	m u	7	
Townland	Tully	Other Name Tully Lough	County Monoghan
SMR		NGR Classification	Crannóg
Director		Company	Licence Number
Reference	Warner, Mallory and B	aillie 1990, 49.	
m 1 1	Ballykilleen		G 4 Off I
Townland	Бапукшееп	Other Name Cloncreen Bog, Ballykilleen	County Offaly
SMR		NGR Classification	Trackway
Director	Jane Whitaker	Company	Licence Number 03E1119
Reference	Whitaker 2006, 410-41	1, no. 1516.	
Т	Droughs!	Other Name Demokrath T. J.A	Country Off-1-
Townland	Broughal	Other Name Derrybrat bog, Track A	County Offaly
SMR		NGR Centroid on Classification	Trackway
SMR Director		NGR Centroid on Classification Company	Trackway Licence Number

Townland	Broughal	Other Name	Derrybrat	t Bog, Track B	County Offaly	
SMR		NGR Ce	entroid on	Classification	Trackway	
Director			Company	,	Licence Number	
Reference	Brindley and Lanting 1998	8, 54.				
Townland	Broughal	Other Name	Derrybrat	t Bog, Track C	County Offaly	
SMR		NGR Ce	entroid on	Classification	Trackway	
Director			Company		Licence Number	
Reference	Brindley and Lanting 1998	8, 54.				
7 7. 1. 1.	Clauad		Cl. 1.0	OF CL 00002	G 4 Off I	
Townland	Clonad	Other Name		OF-CL00002	County Offaly	
SMR		NGR		Classification	Trackway	
Director	Eoin Corcoran		Company	,	Licence Number	04E0723
Reference	Corcoran 2007, 361-2.					
Townland	Clonmacnoise	Other Name	Clonmacı	noise	County Offaly	
Townland SMR	Clonmacnoise 5:58	_				
		_	entroid on	Classification	County Offaly Structure Licence Number	E558
SMR	5:58	_		Classification	Structure	E558
SMR Director	5:58 Heather A. King	_	entroid on	Classification	Structure	E558
SMR Director	5:58 Heather A. King	_	entroid on	Classification	Structure	E558
SMR Director	5:58 Heather A. King King 1996, 76-77.	_	entroid on Company	Classification	Structure	E558
SMR Director Reference	5:58 Heather A. King King 1996, 76-77.	NGR Ce	Clonsast	Classification	Structure Licence Number	E558
SMR Director Reference Townland	5:58 Heather A. King King 1996, 76-77.	NGR Ce	Clonsast	Classification	Structure Licence Number County Offaly	E558
SMR Director Reference Townland SMR	5:58 Heather A. King King 1996, 76-77.	NGR Ce	Clonsast entroid on Company	Classification	Structure Licence Number County Offaly Trackway Licence Number	E558
SMR Director Reference Townland SMR Director	5:58 Heather A. King King 1996, 76-77.	NGR Ce	Clonsast entroid on Company	Classification	Structure Licence Number County Offaly Trackway Licence Number	E558
SMR Director Reference Townland SMR Director Reference	5:58 Heather A. King King 1996, 76-77. Clonsast McAulay and Watts 1961,	Other Name NGR Ce	Clonsast entroid on Company	Classification Classification y and Ballie 1990, 49	Structure Licence Number County Offaly Trackway Licence Number O.	E558
SMR Director Reference Townland SMR Director	5:58 Heather A. King King 1996, 76-77. Clonsast McAulay and Watts 1961,	NGR Ce	Clonsast entroid on Company	Classification Classification y and Ballie 1990, 49	Structure Licence Number County Offaly Trackway Licence Number	E558
SMR Director Reference Townland SMR Director Reference	5:58 Heather A. King King 1996, 76-77. Clonsast McAulay and Watts 1961,	Other Name NGR Ce	Clonsast entroid on Company er, Mallory	Classification Classification y and Ballie 1990, 49	Structure Licence Number County Offaly Trackway Licence Number O.	E558
SMR Director Reference Townland SMR Director Reference	5:58 Heather A. King King 1996, 76-77. Clonsast McAulay and Watts 1961,	Other Name NGR Ce 29-30; Warn Other Name	Clonsast entroid on Company er, Mallory	Classification Classification y and Ballie 1990, 49 th Bog Classification	Structure Licence Number County Offaly Trackway Licence Number O. County Offaly	99E0378

Townland	Cloongownagh	Other Name	Cloongo	wnagh	County	Roscommon
SMR		NGR		Classification	Settl	ement
Director	Mary Henry		Compan	y	Licen	ce Number 99E0193
Reference	Henry 2000, 268; Lennor	n 2002, 290-29	1; NRA d	latabase; Ó Drisceoil f	orthcomin	g, 14.
						<u> </u>
Townland	Cloongownagh	Other Name	Cloongo	wnagh	County	Roscommon
SMR		NGR		Classification	Settl	ement
Director	Anne Marie Lennon		Compan	у	Licen	ce Number 99E0193 ext
Reference	Henry 2000, 268; Lennor	n 2002, 290-29	1; NRA d	latabase; Ó Drisceoil f	orthcomin	g, 14.
				_		
Townland	Doon of Drumsna	Other Name	Doon of	Drumsna	County	Roscommon
SMR		NGR M9	993966	Classification	Line	ar earthwork
Director			Company	у	Licen	ce Number
Reference	Condit and Buckley 1989), 12-14; Lantii	ng, Brindl	ey, Buckley, and Con-	dit 1991, 6	66.
Townland	Rathcroghan	Other Name	Dathi's N	Mound	County	Roscommon
	Tumor o gram	_	Dutin 5 I			
SMR Director		NGR	C	Classification	_	osure
	Waddell 1987/8, 23-36; V	Vornar Mallar	Company		Licen	ce Number
Reference	wadden 1987/8, 23-30;	warner, Manor	y and bai	ille 1990, 49.		
Townland	Rathtinaun	Other Name	Lough C	Sara P	County	Roscommon
SMR		NGR Ce	ntroid on	Classification	Cran	nóg
Director			Compan	y	Licen	ce Number
Reference	McAulay and Watts 1961	, 26-38; Warn	er, Mallor	ry and Baillie, 1990, 4	9; Fredeng	gren 2000, 26-28.
Townland	Caltragh	Other Name	Caltragh	(Carbury Barony),	County	Sligo
SMR		NGR Ce	ntroid on	Classification	Pit	
Director	Sue McCable		Company	y	Licen	ce Number 03E0544
Reference	NRA database.					

Townland	Carrowgobbadagh	Other Name	Fort Willia	ım	County	Sligo	
SMR		NGR G	677311 C	Classification	Ston	e fort	
Director	Hilary Opie, (on behalf	of John Chan	Company		Licen	ce Number	95E151
Reference	Opie 1996, 78.						
Townland	Carrowmore	Other Name	Carrowmo	re 26	County	Sligo	
SMR		NGR Ce	entroid on C	Classification	Pit		
Director			Company		Licen	ce Number	
Reference	Hakansson 1981, 399-40	00; Burenhult 1	984, 60; Wa	rner, Mallory and E	aillie 1990), 49.	
		-					
Townland	Culleenamore	Other Name	Culleenam	ore, Settlement 15	County	Sligo	
SMR		NGR Ce	entroid on C	Classification	Mide	len	
Director			Company		Licen	ce Number	
Reference	Protsch and Weninger 19	984, 185-195.					
T11	Dammara Ialan I] ou v	I 1.0	W.1 001	G 4	CI.	
Townland	Derrymore Island	Other Name			County	Sligo	
SMR		NGR		Classification	Cran		
Director			Company		Licen	ce Number	
Reference	Fredengren 2002, 46 (ap	pendix).					
Townland	Glen	Other Name	Croaghaun	ı	County	Sligo	
SMR		.		Classification			hic monument
Director		NGK U	Company	lassification	_	ce Number	ine monument
Reference	Bergh 1995, 225.		Company		Licent	- Tullibei	
- CHOICHUC	Bergii 1773, 223.						
Townland	Grange West	Other Name	Grange We	est	County	Sligo	
SMR		NGR Ce	entroid on C	Classification	Settl	ement	
Director			Company		Licen	ce Number	

Reference	Hakansson 1981, 384-403; Burenhult 1984, 73-97.
Townland	Inch Island Other Name Lough Gara, Kila 016 County Sligo
SMR	NGR Classification Crannóg
Director	Company Licence Number
Reference	Fredengren 2002, 185, 44 (appendix).
Townland	Knocknarea Other Name Knocknarea, Hut 2 County Sligo
SMR	NGR G626347 Classification Enclosure
Director	Company Licence Number
Reference	Hakansson 1981, 402; Bergh, 1995, 237-8.
Townland	Knoxspark Other Name Knoxspark County Sligo
SMR	NGR G672287 Classification Promotory fort
Director	Company Licence Number
Reference	Mount 1994, 22-23.
Townland	Luffertan Other Name Luffertan County Sligo
SMR	NGR Centroid on Classification Hearth, pits and stake or posth
Director	Company Licence Number
Reference	Warner, Mallory and Baillie 1990, 49; Burenhult 1984, 98-109.
Townland	Magheraboy Other Name Magheraboy Area 2C (Part 2 County Sligo
SMR Director	
Reference	NRA database.
Townland	Ross Other Name Lough Gara, Kila 046 County Sligo
SMR	NGR Centroid on Classification Crannóg

SMR NGR Centroid on Classification Crannóg	Roscommon
SMR NGR Centroid on Classification Crannóg	Roscommon
SMR NGR Centroid on Classification Crannóg	loscommon
SMR NGR Centroid on Classification Crannóg	Roscommon
Director Company Licence Number	
r. v	ber
Reference McAulay and Watts 1961, 34-35.	
Townland Ballydrehid Other Name Ballydrehid County Tippera	ary
SMR NGR Classification Structure	
Director Company Licence Num	ber
Reference McQuade unpublished, 175-182.	
Townland Chancellorsland Other Name Chancellorsland County Tippera	ary
SMR NGR Centroid on Classification Enclosure	
Director Martin Doody Company Licence Number	ber 92E128
Reference Doody 1995, 12-18; Doody 1996, 15-25; Doody 1999, 97-100.	
Townland Cooleeny Other Name Cooleeny 100, DER100 County Tippera	ary
SMR NGR faked Classification Trackway	
Director Company Licence Num	ber
Reference Gowen, Ó Néill and Phillips, 2005, 367.	
Townland Cooleeny Other Name Cooleeny 141, DER141 County Tippera	ary
SMR NGR Classification Trackway	
Director Company Licence Num	ber
Reference Gowen, Ó Néill, and Phillips 2005, 367.	
Townland Cooleeny Other Name Cooleeny 143, DER143 County Tippera	ary

SMR	NGR faked	Classification	Trackway
Director	Compa	any	Licence Number
Reference	Gowen, Ó Néill and Phillips 2005, 367.		
Townland	Cooleeny Other Name Coole	eny 169, DER169	County Tipperary
SMR	NGR faked	Classification	Trackway
Director	Compa	any	Licence Number
Reference	Gowen, Ó Néill and Phillips 2005, 367.		
Townland	Cooleeny Other Name Coole	ony 178 DED 179	County Tipperary
SMR	NGR faked	Classification	Trackway
Director	Compa	any	Licence Number
Reference	Gowen, Ó Néill and Phillips 2005, 367.		
Townland	Cooleeny Other Name Coole	eny 31, DER31	County Tipperary
SMR	NGR	Classification	Causeway
Director	Sarah Cross Compa	nny	Licence Number 97E0160
Reference	Cross 1998e, 170-1; Cross May 2005e, 224-22		15.5.
Townland	Cooleeny Other Name Coole	eny 325, DER325	County Tipperary
SMR	NGR	Classification	Archaeological wood
Director	Sarah Cross Compa	any	Licence Number 97E0160
Reference	Cross 1998f, 171; Cross May 2005d, 226-7.		
Townland	Cooleeny Other Name Coole	eny 62, DER62	County Tipperary
SMR	NGR faked	Classification	Trackway
Director	Compa	nny	Licence Number
Reference	Gowen, Ó Néill and Phillips 2005, 367.		

Townland	Curraghatoor Other Name Curraghatoor	County Tipperary
SMR	NGR S001108 Classification	Structure
Director	Company	Licence Number
Reference	Doody 1990, 46; Doody, M. 2007, 55	
Townland	Derryfadda 13 Derryfadda 13	County Tipperary
SMR	NGR Classification	Trackway
Director	Cara Murray and John Ó Néill Company	Licence Number 96E202
Reference	Murray 2005g, 229-231, fig.10.9.	
Townland	Derryfadda Other Name Derryfadda 201	County Tipperary
SMR	NGR NGR faked Classification	Trackway
Director	Cara Murray and John Ó Néill Company	Licence Number 96E202
Reference	Murray 2005f, 235, fig. 10.14.	
Townland	Derryfadda Other Name Derryfadda 203	County Tipperary
SMR	NGR Classification	Trackway
SMR Director	NGR Classification Cara Murray and John Ó Néill Company	Trackway Licence Number 96E202
Director	Cara Murray and John Ó Néill Company	
Director	Cara Murray and John Ó Néill Company	
Director	Cara Murray and John Ó Néill Company	
Director Reference	Cara Murray and John Ó Néill Company Murray and Ó Néill 2005f, 235-6, fig 10.15.	Licence Number 96E202
Director Reference Townland	Cara Murray and John Ó Néill Company Murray and Ó Néill 2005f, 235-6, fig 10.15. Derryfadda Other Name Derryfadda 206	Licence Number 96E202 County Tipperary
Director Reference Townland SMR	Cara Murray and John Ó Néill Company Murray and Ó Néill 2005f, 235-6, fig 10.15. Derryfadda Other Name Derryfadda 206 NGR Classification	County Tipperary Trackway
Director Reference Townland SMR Director	Cara Murray and John Ó Néill Company Murray and Ó Néill 2005f, 235-6, fig 10.15. Derryfadda Other Name Derryfadda 206 NGR Classification Cara Murray and John Ó Néill Company	County Tipperary Trackway
Director Reference Townland SMR Director Reference	Cara Murray and John Ó Néill Murray and Ó Néill 2005f, 235-6, fig 10.15. Derryfadda Other Name Derryfadda 206 NGR Classification Cara Murray and John Ó Néill Company Murray and Ó Néill 2005e, 237, fig 10.17; plate 9.3.	County Tipperary Trackway Licence Number 96E202
Director Reference Townland SMR Director Reference	Cara Murray and John Ó Néill Murray and Ó Néill 2005f, 235-6, fig 10.15. Derryfadda Other Name Derryfadda 206 NGR Classification Cara Murray and John Ó Néill Company Murray and Ó Néill 2005e, 237, fig 10.17; plate 9.3. Derryfadda Other Name Derryfadda 208	County Tipperary Trackway Licence Number 96E202 County Tipperary
Director Reference Townland SMR Director Reference	Cara Murray and John Ó Néill Murray and Ó Néill 2005f, 235-6, fig 10.15. Derryfadda Other Name Derryfadda 206 NGR Classification Cara Murray and John Ó Néill Company Murray and Ó Néill 2005e, 237, fig 10.17; plate 9.3.	County Tipperary Trackway Licence Number 96E202 County Tipperary Archaeological wood
Director Reference Townland SMR Director Reference	Cara Murray and John Ó Néill Murray and Ó Néill 2005f, 235-6, fig 10.15. Derryfadda Other Name Derryfadda 206 NGR Classification Cara Murray and John Ó Néill Company Murray and Ó Néill 2005e, 237, fig 10.17; plate 9.3. Derryfadda Other Name Derryfadda 208	County Tipperary Trackway Licence Number 96E202 County Tipperary

Townland	Derryfadda	Other Name	Derryfad	da 209	County	Tipperary	
SMR		NGR		Classification	Sta	ke row	
Director	Cara Murray and John Ó	Néill	Company	у	Lice	nce Number	96E202
Reference	Murray 2005d, 238-239,	fig 10.20; plat	e 14.5.				
Tarreland	Derryfadda	Other News	Down fod	do 210	C	Timmonomy	
Townland	Derryradda	Other Name	Derryrad		County	Tipperary	
SMR		NGR		Classification	_	ckway	
Director	Cara Murray and John Ó		Company	у	Lice	nce Number	96E202
Reference	Murray 2005c, 240, fig.	10.21.					
Townland	Derryfadda	Other Name	Derryfad	da 214	County	Tipperary	
SMR		NGR		Classification	Wo	oden platforn	ı
Director	Cara Murray and John Ó	Néill	Company	у	Lice	nce Number	96E202
Reference	Murray and Ó Néill 2003	5d, 242, fig. 10	.24.				
Townland	Derryfadda	Other Name	Derryfad	da 215	County	Tipperary	
SMR		NGR		Classification	Tra	ckway	
Director	Cara Murray and John Ó	Néill	Company	у	Lice	nce Number	96E202
Reference	Murray and Ó Néill 2005	5c, 242, fig. 10	.24.				
	D (1)	I a	- a		a .		
Townland	Derryfadda	Other Name	Derryfad		County	Tipperary	
SMR		NGR		Classification	_	oden platforn	
Director	Cara Murray and John Ó		Company		Lice	nce Number	96E202
Reference	Murray and Ó Néill 2005	5a, 227-228, fig	g. 10.5-10.	7.			
Townland	Derryfadda	Other Name	Derryfad	da 9	County	Tinnerary	
Townland	Derryfadda	Other Name			County	Tipperary	
SMR		NGR NO	GR faked	Classification	Wo	oden platforn	
	Derryfadda Cara Murray and John Ó Murray and Ó Néill 200:	NGR NG	GR faked Company	Classification	Wo	**	96E202

Townland	Derryfadda, Killoran, C	Other Name	Derryville Bog P	County Tipperary
SMR		NGR	Classification	Trackway
Director			Company	Licence Number
Reference	Gowen, Ó Néill and Phill	lips 2005.		
Townland	Derryville	Other Name	Derryville	County Tipperary
SMR		NGR Ce	entroid on Classification	Trackway
Director			Company	Licence Number
Reference	Brindley and Lanting 199	98, 55.		
Townland	Killemly	Other Name	Killemly	County Tipperary
SMR		NGR	Classification	Pit and stake or postholes
Director			Company	Licence Number
Reference	McQuade unpublished, 1	72-175.		
-				
Townland	Killoran	Other Name	Killoran 16	County Tipperary
SMR		NGR	Classification	House
SMR Director	Cara Murray	NGR	Classification Company	Licence Number 98E0066
	-			Licence Number 98E0066
Director	-		Company	Licence Number 98E0066
Director Reference	Murray 2000, 199-200, n	o.222; Murray	Company 2005a, 296-298, fig.11.16 a	Licence Number 98E0066 nd 11.23; plate 4.5.
Director	-		Company 2005a, 296-298, fig.11.16 a	Licence Number 98E0066
Director Reference	Murray 2000, 199-200, n	o.222; Murray	Company 2005a, 296-298, fig.11.16 a	Licence Number 98E0066 nd 11.23; plate 4.5.
Director Reference Townland	Murray 2000, 199-200, n	o.222; Murray Other Name	Company y 2005a, 296-298, fig.11.16 a Killoran 18	Licence Number 98E0066 nd 11.23; plate 4.5. County Tipperary
Director Reference Townland SMR	Murray 2000, 199-200, n Killoran Paul Stevens	Other Name	Company y 2005a, 296-298, fig.11.16 a Killoran 18 Classification	Licence Number 98E0066 and 11.23; plate 4.5. County Tipperary Causeway Licence Number 96E0298ext
Director Reference Townland SMR Director	Murray 2000, 199-200, n Killoran Paul Stevens	Other Name	Company y 2005a, 296-298, fig.11.16 a Killoran 18 Classification Company	Licence Number 98E0066 and 11.23; plate 4.5. County Tipperary Causeway Licence Number 96E0298ext
Director Reference Townland SMR Director Reference	Murray 2000, 199-200, n Killoran Paul Stevens Coughlan and Stevens 20	Other Name NGR 005, 247- 254,	Company y 2005a, 296-298, fig.11.16 a Killoran 18 Classification Company figs. 10.29-10.39, plates 4.1	Licence Number 98E0066 nd 11.23; plate 4.5. County Tipperary Causeway Licence Number 96E0298ext and 14.4.
Director Reference Townland SMR Director Reference	Murray 2000, 199-200, n Killoran Paul Stevens	Other Name NGR 005, 247- 254,	Company y 2005a, 296-298, fig.11.16 a Killoran 18 Classification Company figs. 10.29-10.39, plates 4.1 Killoran 18	Licence Number 98E0066 and 11.23; plate 4.5. County Tipperary Causeway Licence Number 96E0298ext
Director Reference Townland SMR Director Reference	Murray 2000, 199-200, n Killoran Paul Stevens Coughlan and Stevens 20	Other Name NGR 005, 247- 254,	Company y 2005a, 296-298, fig.11.16 a Killoran 18 Classification Company figs. 10.29-10.39, plates 4.1	Licence Number 98E0066 nd 11.23; plate 4.5. County Tipperary Causeway Licence Number 96E0298ext and 14.4.
Director Reference Townland SMR Director Reference	Murray 2000, 199-200, n Killoran Paul Stevens Coughlan and Stevens 20	Other Name NGR Other Name Other Name NGR NGR	Company y 2005a, 296-298, fig.11.16 a Killoran 18 Classification Company figs. 10.29-10.39, plates 4.1 Killoran 18	Licence Number 98E0066 and 11.23; plate 4.5. County Tipperary Causeway Licence Number 96E0298ext and 14.4. County Tipperary

Townland	Killoran	Other Name	Killoran 18	}	County	Tipperary	
SMR		NGR	C	lassification	Caus	eway	
Director	Tim Coughlan and Paul	Stevens	Company		Liceno	e Number	96E203
Reference	Coughlan and Stevens 20	005, 247- 254,	figs. 10.29-1	0.39, plates 4.1 and	l 14.4.		
	77.11	I			-		
Townland	Killoran	Other Name	Killoran 22	26	County	Tipperary	
SMR		NGR	C	lassification	Tracl	cway	
Director	Paul Stevens		Company		Liceno	e Number	96E0298ext
Reference	Stevens 1998d, 168; Stev	ven 2005d, 259	9-263, figs 10	0.44 and 10.45.			
Townland	Killoran	Other Name	Killoran 23	34	County	Tipperary	
	Timorum	.				•	
SMR	G 1 G	NGR		lassification	Tracl		0750160
Director	Sarah Cross	M 2005	Company	40	Licenc	e Number	97E0160
Reference	Cross 1998a, 169-70; Cr	oss May 20050	c, 265, fig 10.	.48.			
Townland	Killoran	Other Name	Killoran 24	-6	County	Tipperary	
SMR		NGR	C	lassification	Tracl	cway	
Director	Paul Stevens		Company		_	e Number	96E0298ext
Reference	Stevens 1998c, 167-8.		1 v				
	-						
Townland	Killoran	Other Name	Killoran 24	.8	County	Tipperary	
SMR		NGR	C	lassification	Tracl	cway	
Director	Paul Stevens		Company		Liceno	e Number	96E0298ext
Reference	Stevens 1998f, 168; Stev	vens 2005e, 27	1-272, figs. 1	0.57-10.58.			
Townland	Killoran	Other Name	Killoran 26	j	County	Tipperary	
SMR		NGR	C	lassification	Fulac	cht fiadh	
Director	Paul Stevens		Company		Liceno	e Number	97E372

Reference	Stevens 2005g, 304-305, fig.11.16 and 11.24					
Townland	Killoran	Other Name	Killoran 301		County Tipperary	7
SMR		NGR	Classifi	ication	Trackway	
Director	Paul Stevens		Company		Licence Numbe	r 96E0298ext
Reference	Stevens 1998e, 168; S	tevens 2005f, 275	5-276, fig. 10.64.		•	
Townland	Killoran	Other Name	Killoran 306		County Tipperary	7
SMR		NGR	Classifi		Trackway	
Director	Paul Stevens	NOR	Company		Licence Numbe	r 96E0298ext
Reference	Stevens 1998a, 167; S	tevens 2005b, 278		and 10.67; plat		
	, ,	,	, ,	71		
Townland	Killoran	Other Name	Killoran 312		County Tipperary	7
SMR		NGR	Classifi	ication	Trackway	
Director	Sarah Cross		Company		Licence Numbe	r 97E0160
Reference	Cross 1998c, 170; Cro	oss May 2005a, 27	9-280.			
Townland	Killoran	Other Name	Willows 214		Country Timeseas	
	Killorali				County Tipperary	/
SMR	LI ÁNCH	NGR	Classifi	ication	Trackway	0750150
Director Reference	John Ó Néill Gowen 1997, 27-29; 0		Company 100% 1	67: Stayong 100	Licence Numbe	
Kelerence	281, fig. 10.69.	7 Neili 1998, 104.	, Stevens 1990a, 1	07, Stevens 19	960, 107, O Neili 2	.003, 280-
Tarreland	Killoran	Other News	Killoran 315		Company	
Townland	Kinoran	Other Name			County Tipperary	/
SMR	G 1 G	NGR	Classifi	ication	Trackway	0750170
Director	Sarah Cross	nga May 2005h 29	Company	mloto 4.4	Licence Numbe	r 97E0160
Reference	Cross 1998d, 170; Cro	088 IVIAY 2000D, 28	51-262, 11g. 10./0;	, prate 4.4.		
Townland	Killoran	Other Name	Killoran 69		County Tipperary	7
SMR		NGR	Classifi	ication	Trackway	
	-					

Director	Paul Stevens		Company	,	Licen	ce Number	96E0298ext
Reference	Stevens 1998b, 167; \$	Stevens 2005c, 25	56-257, fig.	10.41; plate 14.6.			
Townland	Killoran	Other Name	Killoran	75	County	Tipperary	
SMR		NGR		Classification	Trac	kway	
Director	Sarah Cross		Company			ce Number	97E0160
Reference	Cross 1998b, 170; Ste 15.3.	evens and Cross N					
Townland	Killoran	Other Name	Killoran	75	County	Tipperary	
SMR		NGR fa	ked	Classification	Trac	kway	
Director	Sarah Cross		Company		Licen	ce Number	97E0160
Reference	Stevens and Cross Ma	ny 2005, 257-259	, fig. 10.42	10.43 and 10.48, p	lates 9.2 an	d 15.3.	
	77:11	¬., ,,			٦		
Townland	Killoran	Other Name		75	County	Tipperary	
SMR		NGR fa	ked	Classification	Trac	kway	
Director	Paul Stevens		Company			ce Number	96E0298ext
Reference	Stevens and Cross Ma	ny 2005, 257-259	, fig. 10.42,	10.43 and 10.48, p	olates 9.2 an	d 15.3.	
Townland	Leigh	Other Name	Littleton	Bog, Track A	County	Tipperary	
SMR		NGR C	entroid on	Classification	Trac	kway	
Director		INGR	Company			ce Number	
Reference	Rynne, 1962-65, 138-	144; Hedges, Ho					
		, , , , , , , , , , , , , , , , , , ,			,		
Townland	Leigh	Other Name	Littleton	Bog, Track B	County	Tipperary	
SMR		NGR C	entroid on	Classification	Trac	kway	
Director			Company	,	Licen	ce Number	
Reference	Rynne, 1962-65, 138-	144; Hedges, Ho	usley, Ram	sey and van Klinke	n 1993, 305	-326.	
					_		
Townland	Shanballyedmond	Other Name	Shanball	yedmond	County	Tipperary	

SMR	NGR Centroid on Classification	Reuse of megalithic monument
Director	Company	Licence Number
Reference	McAulay and Watts 1961, 34.	
Townland	Tullahedy Tullahedy	County Tipperary
SMR	NGR R842772 Classification	Burnt mound
Director	Richard O'Brien Company	Licence Number 98E0540
Reference	O'Brien 2000b, 290.	
Townland SMR Director Reference	Altanagh Other Name Altanagh NGR H684841 Classification Company Williams 1986, 33-88; Williams 1987/88, 78.	County Tyrone Structures with metalworking Licence Number
Townland SMR	Beaghmore Other Name Beaghmore 20:4 NGR Classification	County Tyrone Stone circle
Director	Company	Licence Number
Reference	Smith, Pilcher, J.R. and Pearson 1971, 99.	
Townland SMR Director Reference	Clogher Name Clogher Demesne NGR H538513 Classification Company Warner 1972, 27-28; Warner 1973, 5-12; Pearson 1979, 274-290; War 49.	County Tyrone Hillfort Licence Number ner, Mallory and Baillie 1990,
Townland	Derryloughan Other Name Derryloughan	County Tyrone
SMR	6:47 NGR H906645 Classification	Trackway

Townland	Island MacHugh
SMR	NGR Centroid on Classification Crannóg
Director	Company Licence Number
Reference	Ivens, Simpson and Brown 1986, 59, 99-102.
Townland	Lough Eskragh Other Name Lough Eskragh P County Tyrone
SMR	NGR poss not ex Classification Crannóg
Director	Company Licence Number
Reference	Collins and Seaby, 1960, 25-37; Williams 1978, 37-48; Mallory and McNeill 1991, 125; Waddell 1998b, 264.
Townland	Lough Eskragh Other Name Lough Eskragh Site A County Tyrone
SMR	NGR Classification Crannóg
Director	Company Licence Number
Reference	Collins and Seaby, 1960, 25-37; Williams 1978, 37-48; Mallory and McNeill 1991, 125; Waddell
	1998, 264.
Townland	Lough Eskragh Other Name Lough Eskragh Site C County Tyrone
Townland SMR	Lough Eskragh Other Name Lough Eskragh Site C County Tyrone NGR Classification Crannóg
SMR	NGR Classification Crannóg
SMR Director	NGR Classification Crannóg Company Licence Number Collins and Seaby 1960, 25-37; Williams 1978, 37-48; Mallory and McNeill 1991, 125; Waddell
SMR Director	NGR Classification Crannóg Company Licence Number Collins and Seaby 1960, 25-37; Williams 1978, 37-48; Mallory and McNeill 1991, 125; Waddell
SMR Director	NGR Classification Crannóg Company Licence Number Collins and Seaby 1960, 25-37; Williams 1978, 37-48; Mallory and McNeill 1991, 125; Waddell
SMR Director Reference	NGR Classification Crannóg Company Licence Number Collins and Seaby 1960, 25-37; Williams 1978, 37-48; Mallory and McNeill 1991, 125; Waddell 1998, 264.
SMR Director Reference Townland	NGR Classification Crannóg Company Licence Number Collins and Seaby 1960, 25-37; Williams 1978, 37-48; Mallory and McNeill 1991, 125; Waddell 1998, 264. Mullaghbane Other Name Mullaghbane County Tyrone
SMR Director Reference Townland SMR	NGR Classification Crannóg Company Licence Number Collins and Seaby 1960, 25-37; Williams 1978, 37-48; Mallory and McNeill 1991, 125; Waddell 1998, 264. Mullaghbane Other Name Mullaghbane County Tyrone NGR H 385661 Classification Deposits
SMR Director Reference Townland SMR Director	NGR Classification Crannóg Company Licence Number Collins and Seaby 1960, 25-37; Williams 1978, 37-48; Mallory and McNeill 1991, 125; Waddell 1998, 264. Mullaghbane Other Name Mullaghbane County Tyrone NGR H 385661 Classification Deposits Company Licence Number
SMR Director Reference Townland SMR Director Reference	NGR Classification Crannóg Company Licence Number Collins and Seaby 1960, 25-37; Williams 1978, 37-48; Mallory and McNeill 1991, 125; Waddell 1998, 264. Mullaghbane Other Name Mullaghbane County Tyrone NGR H 385661 Classification Deposits Company Licence Number Smith, Pearson and Pilcher 1971a, 109-110
SMR Director Reference Townland SMR Director	NGR Classification Crannóg Company Licence Number Collins and Seaby 1960, 25-37; Williams 1978, 37-48; Mallory and McNeill 1991, 125; Waddell 1998, 264. Mullaghbane Other Name Mullaghbane County Tyrone NGR H 385661 Classification Deposits Company Licence Number
SMR Director Reference Townland SMR Director Reference	NGR Classification Crannóg Company Licence Number Collins and Seaby 1960, 25-37; Williams 1978, 37-48; Mallory and McNeill 1991, 125; Waddell 1998, 264. Mullaghbane Other Name Mullaghbane County Tyrone NGR H 385661 Classification Deposits Company Licence Number Smith, Pearson and Pilcher 1971a, 109-110
SMR Director Reference Townland SMR Director Reference	NGR Classification Crannóg Company Licence Number Collins and Seaby 1960, 25-37; Williams 1978, 37-48; Mallory and McNeill 1991, 125; Waddell 1998, 264. Mullaghbane Other Name Mullaghbane County Tyrone NGR H 385661 Classification Deposits Company Licence Number Smith, Pearson and Pilcher 1971a, 109-110 Adamstown Other Name Adamstown 1 County Waterford

Townland	Adamstown	Other Name	Adamstown 2 and 2 ext	County Waterford
SMR		NGR	Classification	Metalworking
Director	Ian Russell		Company	Licence Number 03E1216
Reference	NRA database.			
Townland	Ahanaglogh- Graiguesh	Other Name	Ahanaglogh-Graigueshoneen	County Waterford
SMR		NGR Ce	entroid on Classification	Fulacht fiadh
Director			Company	Licence Number
Reference	Unpublished Eachtra Are	chaeological Pi	rojects Ltd	
Townland	Williamstown	Other Name	Williamstown	County Waterford
SMR		NGR	Classification	Enclosure
Director	Caitríona Gleeson		Company	Licence Number 03E1755
Reference	Gleeson 2006, 516-517.			
Townland	Woodstown	Other Name	Woodstown 6	County Waterford
Townland SMR	Woodstown	Other Name	Woodstown 6 Classification	County Waterford
	Woodstown Ian Russell	<u> </u>		County Waterford Licence Number 02E0441
SMR		NGR	Classification	
SMR Director	Ian Russell	NGR	Classification	
SMR Director	Ian Russell	NGR	Classification	
SMR Director	Ian Russell	NGR	Classification	
SMR Director Reference	Ian Russell O'Brien and Russell 200	NGR 4, 111-124.	Classification	Licence Number 02E0441
SMR Director Reference Townland	Ian Russell O'Brien and Russell 200	NGR 4, 111-124.	Classification Company Coolure Demesne	Licence Number 02E0441 County Westmeath
SMR Director Reference Townland SMR	Ian Russell O'Brien and Russell 200 Coolure Demesne Aidan O'Sullivan	NGR 4, 111-124. Other Name NGR	Classification Company Coolure Demesne Classification	Licence Number 02E0441 County Westmeath Crannóg Licence Number 04E1076
SMR Director Reference Townland SMR Director	Ian Russell O'Brien and Russell 200 Coolure Demesne Aidan O'Sullivan	NGR 4, 111-124. Other Name NGR	Coolure Demesne Classification Company Classification Company	Licence Number 02E0441 County Westmeath Crannóg Licence Number 04E1076
SMR Director Reference Townland SMR Director	Ian Russell O'Brien and Russell 200 Coolure Demesne Aidan O'Sullivan	NGR 4, 111-124. Other Name NGR	Coolure Demesne Classification Company Classification Company	Licence Number 02E0441 County Westmeath Crannóg Licence Number 04E1076
SMR Director Reference Townland SMR Director	Ian Russell O'Brien and Russell 200 Coolure Demesne Aidan O'Sullivan	NGR 4, 111-124. Other Name NGR	Classification Company Classification Classification Company 9; O'Sullivan, Sands and Kelly	Licence Number 02E0441 County Westmeath Crannóg Licence Number 04E1076
SMR Director Reference Townland SMR Director Reference	Ian Russell O'Brien and Russell 200 Coolure Demesne Aidan O'Sullivan O'Sullivan, Kelly and Sa	NGR 4, 111-124. Other Name NGR ands 2007a, 439	Classification Company Classification Classification Company 9; O'Sullivan, Sands and Kelly	Licence Number 02E0441 County Westmeath Crannóg Licence Number 04E1076 2007b.

Reference	Lenanne 2002, no. 1463; Stevens 2005	, 23.	
<i>m</i> , , ,	W low v	W: 10	
Townland	Kinnegad Other Name	Kinnegad 2	County Westmeath
SMR	NGR	Classification	Furnace
Director	Deirdre Murphy	Company	Licence Number 02E0926
Reference	Murphy 2003b.		
Townland	Monganstown Other Name	Monganstown 1	County Westmeath
SMR	NGR	Classification	Furnace
Director	John Lehane	Company	Licence Number A001/001, E
Reference	NRA database.		
Townland	Bricketstown Other Name	Bricketstown	County Wexford
SMR		entroid on Classification	Hearth
Director	Stuart Elder	Company	Licence Number 00E0624
Reference	NRA database.	Company	Electric Number 0020024
	- The second of		
Townland	Churchtown Other Name	Crossfinton Point	County Wexford
SMR	NGR	Classification	Pit
Director		Company	Licence Number
Reference	Warner, Mallory and Bailie 1990, 50		
Townland	Dungeer Other Name	Dungeer	County Wexford
SMR	NGR	Classification	Fulacht fiadh
Director	Daniel Noonan	Company	Licence Number 00E0474
Reference	NRA database.	· · · · · · · · · · · · · · · · · · ·	
Townland	Kerlogue Other Name	Kerlogue, site 4/5	County Wexford
SMR	NGR	Classification	Ringditch

Director	Catherine McLoughlin	_			icence Number	
Reference	McLoughlin 2004, 517-	8.				
	- ·	1			-	
Townland	Taghmon	Other Name	Taghmon	Cou	nty Wexford	
SMR		NGR	Classific	eation	Ditch	
Director	Clare Mullins		Company	L	icence Number	98E0483 ext
Reference	Mullins 2000, 304; Unp	ublished, Byrne	Mullins & Associa	ntes.		
Fownland	Ballynattin	Other Name	Ballynattin	Cou	nty Wicklow	
	Ballynattin	Other Name	Ballynattin Classific		Micklow Burnt mound	
SMR	Ballynattin Anne Connolly	NGR		eation		97E0128
SMR Director		NGR	Classific	eation	Burnt mound	97E0128
SMR Director	Anne Connolly	NGR	Classific	eation	Burnt mound	97E0128
SMR Director	Anne Connolly	NGR	Classific	eation	Burnt mound	97E0128
SMR Director Reference	Anne Connolly	NGR 609.	Classific	eation	Burnt mound icence Number	97E0128
SMR Director Reference	Anne Connolly Connolly 1998, 171, no.	NGR 609.	Classific	cation L	Burnt mound icence Number	97E0128
SMR Director Reference Townland	Anne Connolly Connolly 1998, 171, no.	NGR 609. Other Name NGR S 9	Classific Company Rathgall	cation L Cou	Burnt mound icence Number nty Wicklow	97E0128
Townland SMR Director Reference Townland SMR Director Reference	Anne Connolly Connolly 1998, 171, no.	NGR 609. Other Name NGR S 9	Classific Company Rathgall 02 731 Classific Company	Cou	Burnt mound icence Number nty Wicklow Enclosure icence Number	